# IN THE SUPREME COURT OF THE STATE OF NEVADA

CITY OF LAS VEGAS, A POLITICAL SUBDIVISION OF THE STATE OF NEVADA, Appellant, vs.		No. 84345 Electronically Filed Aug 25 2022 08:27 p.m. Elizabeth A. Brown Clerk of Supreme Court
180 LAND CO., LLC, A NEVADA LIMI LIABILITY COMPANY; AND FORE ST LTD., A NEVADA LIMITED-LIABILIT COMPANY,	ΓARS,	
Respondents.		
180 LAND CO., LLC, A NEVADA LIMI LIABILITY COMPANY; AND FORE ST LTD., A NEVADA LIMITED-LIABILIT	ΓARS,	No. 84640
COMPANY,		JOINT APPENDIX,
Appellants/Cross-Responde	nts,	VOLUME NO. 128, Pt. 12
vs.		
CITY OF LAS VEGAS, A POLITICAL SUBDIVISION OF THE STATE OF NEVADA,		
Respondent/Cross-Appellan	ıt.	
LAW OFFICES OF KERMITT L. WATERS Kermitt L. Waters, Esq. Nevada Bar No. 2571 <u>kermitt@kermittwaters.com</u> James J. Leavitt, Esq. Nevada Bar No. 6032 <u>jim@kermittwaters.com</u> Michael A. Schneider, Esq. Nevada Bar No. 8887 <u>michael@kermittwaters.com</u> Autumn L. Waters, Esq. Nevada Bar No. 8917 <u>autumn@kermittwaters.com</u> 704 South Ninth Street Las Vegas, Nevada 89101 Telephone: (702) 733-8877	Bryan Nevada <u>bscott@</u> Philip <u>pbyrne</u> Nevada Rebecc <u>rwolfsc</u> Nevada 495 S. Las Ve Teleph	EGAS CITY ATTORNEY'S OFFICE K. Scott, Esq. a Bar No. 4381 <u>Clasvegasnevada.gov</u> R. Byrnes, Esq. <u>s@lasvegasnevada.gov</u> a Bar No. 166 a Wolfson, Esq. <u>on@lasvegasnevada.gov</u> a Bar No. 14132 Main Street, 6th Floor gas, Nevada 89101 one: (702) 229-6629 eys for City of Las Vegas
Attorneys for 180 Land Co., LLC and Fore Stars, Ltd.		

CLAGGETT & SYKES LAW FIRM Micah S. Echols, Esq. Nevada Bar No. 8437 <u>micah@claggettlaw.com</u> 4101 Meadows Lane, Suite 100 Las Vegas, Nevada 89107 (702) 655-2346 – Telephone

Attorneys for 180 Land Co., LLC and Fore Stars, Ltd.

### McDONALD CARANO LLP

George F. Ogilvie III, Esq. Nevada Bar No. 3552 gogilvie@mcdonaldcarano.com Amanda C. Yen, Esq. ayen@mcdonaldcarano.com Nevada Bar No. 9726 Christopher Molina, Esq. cmolina@mcdonaldcarano.com Nevada Bar No. 14092 2300 W. Sahara Ave., Ste. 1200 Las Vegas, Nevada 89102 Telephone: (702)873-4100

LEONARD LAW, PC Debbie Leonard, Esq. <u>debbie@leonardlawpc.com</u> Nevada Bar No. 8260 955 S. Virginia Street Ste. 220 Reno, Nevada 89502 Telephone: (775) 964.4656

SHUTE, MIHALY & WEINBERGER, LLP Andrew W. Schwartz, Esq. <u>schwartz@smwlaw.com</u> California Bar No. 87699 (admitted pro hac vice) Lauren M. Tarpey, Esq. <u>ltarpey@smwlaw.com</u> California Bar No. 321775 (admitted pro hac vice) 396 Hayes Street San Francisco, California 94102 Telephone: (415) 552-7272

Attorneys for City of Las Vegas

Plaintiffs' Motions were the epitome of a pleading that "fails to be well grounded in fact and warranted by existing law and where the attorney fails to make a reasonable competent inquiry,"

1 2

3

4

5

6

7

8 9

11

12

13

14

15

16 17

18

19

20

21

22

23

24 25

26

27 28

There was absolutely no competent evidence to support the contentions in 96. Plaintiffs' Motions -- neither the purported "facts" they asserted, nor the "irreparable harm" that they alleged would occur if their Motions were denied. There was no Affidavit or Declaration filed supporting those alleged facts, and Plaintiffs even changed the facts of this case to suit their needs by transferring title to their property mid-litigation after the Opposition to Motion for Preliminary Injunction had been filed by Defendants. Plaintiffs were blindly asserting "vested 10 rights" which they had no right to assert against Defendants;

Plaintiffs certainly did not, and cannot present any set of circumstances under 97. which they would have had a good faith basis in law or fact to assert their Motion for Preliminary Injunction against the non-Applicant Defendants whose names do not appear on the Applications. The non-Applicant Defendants had nothing to do with the Applications, and Plaintiffs maintenance of the Motion against the non-Applicant Defendants, named personally, served no purpose but to harass and annoy and cause them to incur unnecessary fees and costs;

On October 21, 2016, Defendants filed their Motion for Attorneys' Fees and 98. Costs, seeking an award of attorneys' fees and costs pursuant to EDCR 7.60 and NRS 18.070 which was set to be heard in Chambers on November 21, 2016. Plaintiffs filed a response on November 17, 2016, which was considered by the Court;

Defendants have been forced to incur significant attorneys' fees and costs to 99. respond to the repetitive filings of Plaintiffs. Plaintiffs' Motions are without merit and unnecessarily duplicative, and made a repetitive advancement of arguments that were without merit, even after the Court expressly warned Plaintiffs that they were "too close" to the dispute;

26

ROR024009

25441

È

100. Plaintiff, Robert N. Peccole, Esq., by being so personally close to the case, is so blinded by his personal feelings that he is ignoring the key issues central to the causes of action and failing to recognize that continuing to pursue flawed claims for relief, and rehashing the arguments again and again, following the date of the Defendants' September 2, 2016 Opposition, is improper and unnecessarily harms Defendants;

101. In making an award of attorneys' fees and costs, the Court shall consider the quality of the advocate, the character of the work to be done, the work actually performed, and the result. *Brunzell v. Golden Gate National Bank*, 85 Nev. 345, 455 P.2d 31 (1969). Defendants submitted, pursuant to the *Brunzell case*, affidavits regarding attorney's fees and costs they requested. The Court, in its separate Order of January 20, 2017, has analyzed and found, and tow reaffirms, that counsel meets the *Brunzell* factors, that the costs incurred were reasonable and actually incurred pursuant to *Cadle Co. v. Woods & Erickson LLP*, 131 Nev. Adv. Op. 15 (Mar. 26, 2015), and outlined the reasonableness and necessity of the attorneys' fees and costs incurred, to which there has been no challenge by Plaintiffs;

102. Plaintiffs were on notice that their position was maintained without reasonable ground after the September 2, 2016 filing of Defendants' Opposition to the first Motion for Preliminary Injunction. The voluminous documentation attached thereto made clear that the Master Declaration does not apply to Defendants' land which was not annexed into the Queensridge CIC. Thus, relating to the preliminary injunction issues, the sums incurred after September 2, 2016 were reasonable and necessary, as Plaintiffs continued to maintain their frivolous position and filed multiple, repetitive documents which required response;

103. Defendants are the prevailing party when it comes to Defendants' Motions for Preliminary Injunction, Motion for Stay Pending Appeal and Motion for Rehearing filed in

.9

ROR024010

September and October, and Plaintiffs' position was maintained without reasonable ground or to harass the prevailing party. NRS 18,010;

22<sub>:</sub> 

104. Plaintiffs presented to the court motions which were, or became, frivolous, unnecessary or unwarranted, in bad faith, and which so multiplied the proceedings in a case as to increase costs unreasonably and vexatiously, and failed to follow the rules of the Court. EDCR 7.60;

105. Given these facts, there is no basis to hold an Evidentiary Hearing with respect to the Order granting Defendants' attorneys' fees and costs, and the Order should stand;

#### Plaintiffs' Opposition to Countermotion for Fees and Costs

106. This Opposition to "Countermotion," substantively, does not address the pending Countermotions for attorneys' fees and costs, but rather the Motion for Attorneys' Fees and Costs which was filed October 21, 2016 and granted November 21, 2016;

15 107. The Opposition to that Motion was required to be filed on or before November
16 10, 2016. It was not filed until January 7, 2017;

108. Separately, Plaintiffs filed a "response" to the Motion for Attorneys' Fees and Costs, and Supplement thereto, on November 17, 2016. As indicated in the Court's November 21, 2016 Minute Order, as confirmed by and incorporated into the Fee Order filed January 20, 2017, that Response was reviewed and considered;

109. Plaintiffs did not attach any Affidavit as required by EDCR 2.21 to attack the reasonableness or the attorneys' fees and costs incurred, the necessity of the attorneys' fees and costs, or the accuracy of the attorneys' fees and costs incurred;

110. There is sufficient basis to strike this untimely Opposition pursuant to EDCR 2.21 and NRCP 56(e) and the same can be construed as an admission that the Motion was meritorious and should be granted;

ROR024011

# 

111. On the merits, Plaintiffs' "assumptions" that "attorneys' fees and costs are being requested based upon the Motion to Dismiss" and that "sanctions under Rule 11 for filing a Motion for Preliminary Injunction against Fore Stars Defendants" is incorrect. As made clear by the itemized billing statements submitted by Defendants, none of the attorneys' fees and costs requested within that Motion related to the Motion to Dismiss. Further, this is also clear because at the time the Motion for Attorneys' Fees and Costs was filed, the hearings on the City's Motion to Dismiss, or the remaining Defendants' Motion to Dismiss, had not even occurred;

4

5

6

7

8

10

11

12

13

14

15

16 17

18

19

20

21

22

23 24

25

26

27

9 112. Plaintiffs erroneously claim that Defendants cited "no statutes or written contracts" that would allow for attorneys' fees and costs." Defendants clearly cited to NRS 18.010 and EDCR 7.60:

113. The argument that if this Court declines to sanction Plaintiffs' counsel pursuant to NRCP 11, they cannot grant attorneys' fees and costs pursuant to NRS 18.010 and EDCR 7.60 is nonsensical. These are district statutes with distinct bases for awarding fees;

114. This Court was gracious to Plaintiffs' counsel in exercising its sound discretion in denying the Rule 11 request, and had solid ground for awarding EDCR 7.60 sanctions and attorneys' fees under NRS 18.010 under the facts;

115. Since Motion for Attorneys' Fees and Costs, and Supplement, was not relating to the Motion to Dismiss, the arguments regarding the frivolousness of the Amended Complaint need not be addressed within this section;

116. The argument that Plaintiffs are entitled to fees because they "are the prevailing party under the Rule 11 Motion" fails. Defendants prevailed on every Motion. That the Court declined to impose additional sanctions against Plaintiffs' counsel does not make Plaintiffs the "prevailing party," as the Motion for Attorneys' Fees and Costs was granted. Moreover, Plaintiffs have not properly sought Rule 11 sanctions against Defendants; 28

29

ROR024012

25444

117. There is no statute or rule that allows for the filing of an Opposition after a Motion has been granted. The Opposition was improper and should not have been belatedly filed. It compelled Defendants to further respond, causing Defendants to incur further unnecessary attorneys' fees and costs;

#### Plaintiffs' Motion for Court to Reconsider Order of Dismissal

3

4

5

6

7

8 9

10

11

12

13

14

15 16

17

18

19

20

21

22

23 24

25

26

27 28 118. Plaintiffs seek reconsideration pursuant to NRCP 60(b) based on the alleged "misrepresentation" of the Defendants regarding the Amended Master Declaration at the November 1, 2016 Hearing;

119. No such "misrepresentation" occurred. The record reflects that Mr. Jimmerson was reading correctly from the first page of the Amended Master Declaration, which states it was "effective October, 2000." The Court understood that to be the effective date and not necessarily the date it was signed or recorded. Defendants also provided the Supplemental Exhibit R which evidenced that the Amended Master Declaration was recorded on August 16, 2002, and reiterated it was "effective October, 2000," as Defendants' counsel accurately stated. This exhibit also negated Plaintiffs' earlier contention that the Amended Master Declaration had not been recorded at all. Therefore, not only was there no misrepresentation, there was transparency by the Defendants in open Court;

120. The Amended Master Declaration did not "take out" the 27-hole golf course from the definition of "Property," as Plaintiffs erroneously now allege. More accurately, it excluded the entire 27-hole golf course from the possible <u>Annexable</u> Property. This means that not only was it never annexed, and therefore never made part of the Queensridge CIC, but it was no longer even *eligible* to be annexed in the future, and thus could never become part of the Queensridge CIC;

30

ROR024013

25445

121. It is significant, however, that there are two (2) recorded documents, the Master Declaration and the Amended Master Declaration, which both make clear in Recital A that the GC Land, since it was not annexed, is not a part of the Queensridge CIC;

2

3

4

5

6

7

8 9

10

11

12

13

14

15 16

17

18

19

20

21

25

26

27

28

122. Whether the Amended Master Declaration, effective October, 2000, was recorded in October, 2000, March, 2001 or August, 2002, does not matter, because, as Defendants pointed out at the hearing, Mr. Peccole's July 2000 Deed indicated it was "subject to the CC&Rs that were recorded at the time and as may be amended in the future" and that the "CC&Rs which he knew were going to be amended and subject to being amended, were amended;"

123. The only effect of the Amended Master Declaration's language that the "entire 27-hole golf course is not a part of the Property or the Annexable Property" instead of just the "18 holes," is that the 9 holes which were never annexed were no longer even annexable. Effectively, William and Wanda Peccole and their entities took that lot off the table and made clear that this lot would not and could not later become part of the Queensridge CIC;

124. None of that means that the 9-holes was a part of the "Property" before as this Court clearly found, it was not. The 1996 Master Declaration makes clear that the 9-holes was only Annexable Property, and it could only become "Property" by recording a Declaration of Annexation. This never occurred;

125. The real relevance of the fact that the Amended Master Declaration was recorded, in the context of the Motion to Dismiss, is that, pursuant to Brelint v. Preferred Equities, 109 22 23 Nev. 842, the Court is permitted to take judicial notice of, and take into consideration, recorded 24 documents in granting or denying a motion to dismiss;

126. Plaintiffs ignore the fact that notwithstanding the fact that the Amended Master Declaration, effective October, 2000, was not recorded until August, 2002, Plaintiffs transferred Deed to their lot twice, once in 2013 into their Trust, and again in September, 2016, both times

31

ROR024014

# 25446

1.1.1de.

1 after the Amended Master Declaration (which they were, under their Deeds, subject to) was 2 recorded and both times with notice of the development rights and zoning rights associated with the adjacent GC Land;

3

5

6

7

8 9

10

11

12

13

14

15

16 17

18

19

20

21

22

127. Plaintiffs' argument that the Amended Master Declaration is "invalid" because it "did not contain the certification and signatures of the Association President and Secretary" is irrelevant, since the frivolousness of Plaintiffs' position is based on the original Master Declaration and not the amendment. But this Court notes that the Declarations of Annexation which are recorded do not contain such signatures of the Association President and Secretary either. Hypothetically, if that renders such Declarations of Annexation "invalid," then Parcel 19, where Plaintiffs' home sits, was never properly "annexed" into the Queensridge CIC, and thus Plaintiffs would have no standing to assert the terms of the Master Declaration against anyone, even other members of the Queensridge CIC. This last minute argument is without basis in fact or law;

128. A Motion for reconsideration under EDCR 2.24 is only appropriate when "substantially different evidence is subsequently introduced or the decision is clearly erroneous." Masonry & Tile Contractors Ass'n of S. Nev. v. Jolley, Urga & Wirth, Ltd., 113 Nev. 737, 741, 941 P.2d 486, 489 (1997). And so motions for reconsideration that present no new evidence or intervening case law are "superfluous," and it is an "abuse of discretion" for a trial court to consider such motions. Moore v. City of Las Vegas, 92 Nev. 402, 405, 551 P.2d 244, 246 (76).

129. Plaintiffs' request that the Order be reconsidered because it does not consider 23 24 issues subsequent to the City Council Meeting of November 16, 2016 is also without merit. The 25 Motion to Dismiss was heard on November 1, 2016 and the Court allowed the parties until 26 November 15, 2016 to supplement their filings. Although late filed, Plaintiffs did file 27 "Additional Information to Brief," and their "Renewed Motion for Preliminary Injunction," on 28

32

ROR024015

25447

鐐

November 18, 2016—before issuance of the Findings of Fact, Conclusions of Law, Order and Judgment on November 30<sup>th</sup> --putting the Court on notice of what occurred at the City Council Meeting. However, as found hereinabove, the withdrawal and abeyance of City Council Applications does not matter in relation to the Motion to Dismiss. Plaintiffs did not possess "vested rights" over Defendants' GC Land before the meeting and they do not possess "vested rights" over it now;

1 2

3

4

5

6

.7

8 9

10

11

12

13

14

15 16

17

18

19

20

130. Plaintiffs' objection to the Findings relating NRS 116, NRS 278, NRS 278A and R-PD7 zoning is also without merit, because those Findings are supported by the Supplements timely filed by Defendants, and those statutes and the zoning issue are all relevant to this case with respect to Defendants' right to develop their land. This was raised and discussed in the Motion to Dismiss and Opposition to the first Motion for Preliminary Injunction, and properly and timely supplemented. Defendants did specifically and timely submit multiple documents, including the Declaration of City Clerk Luann Holmes to attest to the fact that NRS 278A does not apply to this controversy, and thus it is clear that the GC Land is not part of or within a planned unit development. Plaintiffs do not even possess standing to assert a claim under NRS 278A, as they are governed by NRS 116. Further, Defendants' deeds contain no title exception or reference to NRS 278A, as would be required were NRS 278A to apply, which it does not;

Recital B of the Master Declaration states that Queensridge is a "common interest community pursuant to Chapter 116 of the Nevada Revised Statutes." Plaintiffs raised issues
concerning NRS 278A. While Plaintiffs may not have specifically cited NRS 278A in their
Amended Comptaint, in paragraph 67, they did claim that "The City of Las Vegas with respect to
the Queensridge Master Planned Development required 'open space' and 'flood drainage' upon
the acreage designated as golf course (The Badlands Golf Course)." NRS 278A, entitled
"Planned Unit Development," contains a framework of law on Planned Unit Developments, as

33

ROR024016

25448

12.51

defined therein, and their 'common open space.' NRS 116.1201(4) states that the provisions of NRS 278A do not apply to NRS 116 common-interest communities like Queensridge. Thus, while Plaintiffs may not have directly mentioned NRS 278A, they did make an allegation invoking its applicability;

132. Zoning on the subject GC Land is appropriately referenced in the November 30, 2016 Findings of Fact, Conclusions of Law, Order and Judgment, because Plaintiffs contended that the Badlands Golf Course was open space and drainage, but the Court rejected that argument, finding that the subject GC Land was zoned R-PD7;

133. Plaintiffs now allege that alter-ego claims against the individual Defendants (Lowie, DeHart and Pankratz) should not have been dismissed without giving them a chance to investigate and flush out their allegations through discovery. But no alter ego claims were made, and alter ego is a remedy, not a cause of action. The only Cause of Action in the Amended Complaint that could possibly support individual liability by piercing the corporate veil is the Fraud Cause of Action. The Court has rejected Plaintiffs' Fraud Cause of Action, not solely on the basis that it was not plead with particularity, but, more importantly, on the basis that Plaintiffs failed to state a claim for Fraud because Plaintiffs have never alleged that Lowie, DeHart or Pankratz made any false representations to them prior to their purchase of their lot. The Court further notes that in Plaintiffs' lengthy oral argument before the Court, the Plaintiffs did not even mention its claim for, or a basis for, its fraud claim. The Plaintiffs have offered insufficient basis for the allegations of fraud in the first place, and any attempt to re-plead the same, on this record, is futile;

134. Fraud requires a false representation, or, alternatively an intentional omission when an affirmative duty to represent exists. See *Lubbe v. Barba*, 91 Nev. 596, 541 P.2d 115 (1975). Plaintiffs alleged Fraud against Lowie, DeHart and Pankratz, while admitting they never

ROR024017

spoke with any of the prior to the purchase of their lot and have never spoken to them prior to this litigation. Plaintiffs' Fraud Cause of Action was dismissed because they cannot state facts that would support the elements of Fraud. No amount of additional time will cure this fundamental defect of their Fraud claim;

1 2

3

4

5

6

7

8 9

10

11

12

13

14

15 16

21

28

135. Plaintiffs claim that the GC Land that later became the additional nine holes was "Property" subject to the CC&Rs of the Master Declaration at the time they purchased their lot, because Plaintiffs purchased their lot between execution of the Master Declaration (which contains an exclusion that "The existing 18-hole golf course commonly known as the 'Badlands Golf Course' is not a part of the Property or the Annexable Property") and the Amended and Restated Master Declaration (which provides that "The existing 27-hole golf course commonly known as the 'Badlands Golf Course' is not a part of the Property or the Annexable Property"), is meritless, since it ignores the clear and unequivocal language of Recital A (of both documents) that "In no event shall the term "Property" include any portion of the Annexable Property for which a Declaration of Annexation has not been Recorded..."

17 1.36. All three of Plaintiffs' claims for relief in the Amended Complaint are based on
18 the concept of Plaintiffs' alleged vested rights, which do not exist against Defendants;

19
137. There was no "misrepresentation," and there is no basis to set aside the Order of
20
20
20

138. In order for a complaint to be dismissed for failure to state a claim, it must appear
beyond a doubt that the plaintiff could <u>prove</u> no set of facts which, if accepted by the trier of fact,
would entitle him or her to relief. *Blackjack Bonding v. City of Las Vegas Mun. Court*, 116 Nev.
1213, 1217, 14 P.3d 1275, 1278 (2000) (emphasis added);

26
139. It must draw every <u>fair</u> inference in favor of the non-moving party. *Id.* (emphasis added);

35 .

ROR024018

# 25450

140. Generally, the Court is to accept the factual allegations of a Complaint as true on a Motion to Dismiss, but the allegations must be legally sufficient to constitute the elements of the claim asserted. Carpenter v. Shalev, 126 Nev. 698, 367 P.3d 755 (2010);

141. Plaintiffs have failed to state a claim upon which relief can be granted, even with every fair inference in favor of Plaintiffs. It appears beyond a doubt that Plaintiffs can prove no set of facts which would entitle them to relief. The Court has grave concerns about Plaintiffs motives in suing these Defendants for fraud in the first instance; 8

#### Defendants' Memorandum of Costs and Disbursements

1 2

3

4

5

6

7

9

10

12

13

14

15

24

142. Defendants' Memorandum of Costs and Disbursements was timely filed and 11 served on December 7, 2016;

143. Pursuant to NRS 18.110, Plaintiffs were entitled to file, within three (3) days of service of the Memorandum of Costs, a Motion to Retax Costs. Such a Motion should have been filed on or before December 15, 2016

16 144. Plaintiffs failed to file any Motion to Retax Costs, or any objection to the costs 17 whatsoever. Plaintiffs have therefore waived any objection to the Memorandum of Costs, and 18 the same is now final;

19 145. Defendants have provided evidence to the Court along with their Verified 20 Memorandum of Costs and Disbursements, demonstrating that the costs incurred were 21 reasonable, necessary and actually incurred. Cadle Co. v. Woods & Erickson LLP, 131 Nev 22 Adv. Op. 15 (Mar. 26, 2015); 23

#### Defendants' Countermotions for Attorneys' Fees and Costs

25 146. The Court has allowed Plaintiffs to enter thirteen (13) exhibits, only three (3) of 26 which had been previously produced to opposing counsel, by attaching them to Plaintiffs' 27 "Additional Information to Renewed Motion for Preliminary Injunction," filed November 28, 28

36

ROR024019

# 25451

2016. The Exhibits should have been submitted and filed on or before November 15, 2016, in advance of the hearing, and shown to counsel before being marked. The Court has allowed Plaintiffs to make a record and to enter never before disclosed Exhibits at this post-judgment hearing, including one document dated January 6, 2017, over Defendants' objection that there has been no Affidavit or competent evidence to support the genuineness and authenticity of these documents, as well as because of their untimely disclosure. The Court notes that Plaintiffs should have been prepared for their presentation and these Exhibits should have been prepared, marked and disclosed in advance, but Plaintiffs failed to do so. EDCR 7.60(b)(2);

 147. The efforts of Plaintiffs throughout these proceedings to repeatedly, vexatiously attempt to obtain a Preliminary Injunction against Defendants has indeed resulted in prejudice and substantial harm to Defendants. That harm is not only due to being forced to incur attorneys' fees, but harm to their reputation and to their ability to obtain financing or refinancing, just by the pendency of this litigation;

148. Plaintiffs are so close to this matter that even with counsel's experience, he fails to follow the rules in this litigation. Plaintiffs' accusation that the Court was "sleeping" during his oral argument, when the Court was listening intently to all of Plaintiffs' arguments, is objectionable and insulting to the Court. It was extremely unprofessional conduct by Plaintiff;

149. Plaintiffs' claim of an alleged representation that the golf course would never be changed, if true, was alleged to have occurred sixteen (16) years prior to Defendants acquiring the membership interests in Fore Stars, Ltd. Of the nineteen (19) Defendants, twelve (12) were relatives of Plaintiffs or entities of relatives, all of whom were voluntarily dismissed by Plaintiffs. The original Complaint faulted the Peccole Defendants for not "insisting on a restrictive covenant" on the golf course limiting its use, which would not have been necessary if

ROR024020

# 

the Master Declaration applied. This was a confession of the frivolousness of Plaintiffs' position. NRS 18.010(2)(b); EDCR 7.60(b)(1);

1 2

3

4

5

7

8

9 10

11

12

13

14

19

28

150. Between September 1, 2016 and the date of this hearing, there were approximately ninety (90) filings. This multiplication of the proceedings vexatiously is in violation of EDCR 7.60. EDCR 7.60(b)(3);

151. Three (3) Defendants, Lowie, DeHart and Pankratz, were sued individually for fraud, without one sentence alleging any fraud with particularity against these individuals. The maintenance of this action against these individuals is a violation itself of NRS 18.010, as bad faith and without reasonable ground, based on personal animus;

152. Additionally, EDCR 2.30 requires that any Motion to amend a complaint be accompanied by a proposed amended Complaint. Plaintiffs' failure to do so is a violation of EDCR 2.30. EDCR 7.60(b)(4);

153. Plaintiffs violated EDCR 2.20 and EDCR 2.21 by failing to submit their Motions 15 upon sworn Affidavits or Declarations under penalty of perjury, which cannot be cured at the 16 17 hearing absent a stipulation. Id.;

18 154. Plaintiffs did not file any post-judgment Motions under NRCP 52 or 59, and two of their Motions, namely the Motion to Reconsider Order of Dismissal and the Motion for 20 Evidentiary Hearing and Stay of Order for Rule 11 Fees and Costs, were untimely filed after the 21 10 day time limit contained within those rules, or within EDCR 2.24. 22

155. Plaintiffs also failed to seek leave of the Court prior to filing its Renewed Motion 23 for Preliminary Injunction or its Motion to Reconsider Order of Dismissal. Id.; 24

25 156. Plaintiffs' Opposition to Countermotion for Attorneys' Fees and Costs, filed 26 January 5, 2017, was an extremely untimely Opposition to the October 21, 2016 Motion for 27

38

ROR024021

25453

25430

h

Attorneys' Fees and Costs, which was due on or before November 10, 2016. All of these are failures or refusals to comply with the Rules. EDCR 7.60(b)(4);

1 2

3

4

5

6

13

14

15 16

17

18

19

20

21

22

157. While it does not believe Plaintiffs are intentionally doing anything nefarious, they are too close to this matter and they have refused to heed the Court's Orders, Findings and rules and their actions have severely harmed the Defendants;

158. While Plaintiffs claim to have researched the Eagle Thrifty case prior to filing the 7 initial Complaint, admitting they were familiar with the requirement to exhaust the 8 9 administrative remedies, they filed the first Motion for Preliminary Injunction anyway, in which 10 they failed to even cite to the Eagle Thrifty case, let alone attempt to exhaust their administrative 11 remedies: 12

159. Plaintiffs' motivation in filing these baseless "preliminary injunction" motions was to interfere with, and delay, Defendants' development of their land, particularly the land adjoining Plaintiffs' lot. But while the facts, law and evidence are overwhelming that Plaintiffs ultimately could not deny Defendants' development of their land, Plaintiffs have continued to maintain this action and forced Defendants to incur substantial attorneys' fees to respond to the unsupported positions taken by Plaintiffs, and their frivolous attempt to bypass City Ordinances and circumvent the legislative process. These actions continue with the current four (4) Motions and the Opposition;

160, Plaintiffs' Renewed Motion for Preliminary Injunction (a sixth attempt), Plaintiffs' untimely Motion to Amend Amended Complaint (with no proposed amendment 23 24 attached), Plaintiffs' untimely Motion to Reconsider Order of Dismissal, Plaintiffs' Motion for 25 Evidentiary Hearing and Stay of Rule 11 Fees and Costs (which had been denied) and Plaintiffs' 26 untimely Opposition were patently frivolous, unnecessary, and unsupported, and so multiplied 27 the proceedings in this case so as to increase costs unreasonably and vexatiously; 28

39

ROR024022

25454

161. Plaintiffs proceed in making "scurrilous allegations" which have no merit, and to asset "vested rights" which they do not possess against Defendants;

162. Considering the length of time that the Plaintiffs have maintained their action, and the fact that they filed four (4) new Motions after dismissal of this action, and ignored the prior rulings of the Court in doing so, and ignored the rules, and continued to name individual Defendants personally with no basis whatsoever, the Court finds that Plaintiffs are seeking to harm the Defendants, their project and their land, improperly and without justification. Plaintiffs' emotional approach and lack of clear analysis or care in the drafting and submission of their pleadings and Motions warrant the award of reasonable attorney's fees and costs in favor of the Defendants and against the Plaintiffs. See EDCR 7.60 and NRS 18.010(b)(2);

163. Pursuant to Brunzell v. Golden Gate National Bank, 85 Nev. 345, 455 P.2d 31 (1969), Defendants have submitted affidavits regarding attorney's fees and costs they requested, in the sum of \$7,500 per Motion. Considering the number of Motions filed by Plaintiffs on an Order Shortening Time, including two not filed or served until December 22, 2016, and an Opposition and Replies to two Motions filed by Plaintiffs on January 5, 2017, which required response in two (2) business days, the requested sum of \$7,500 in attorneys' fees per each of the four (4) motions is most reasonable and necessarily incurred. Given the detail within the filings and the timeframe in which they were prepared, the Court finds these sums , totaling \$30,000 (\$7,500 x 4) to have been reasonably and necessarily incurred;

#### Plaintiffs' Oral Motion for Stay Pending Appeal.

164. Plaintiffs failed to satisfy the requirements of NRAP 8 and NRCP 62(c). Plaintiffs failed to show that the object of their potential appeal will be defeated if their stay is denied, they failed to show that they would suffer irreparable harm or serious injury if the stay is not issued, and they failed to show a likelihood of success on the merits.

ROR024023

### 

No.

#### ORDER AND JUDGMENT

### NOW, THEREFORE:

5

6

7

11

12

13

19

20

21

22

23 24

25

26

27

28

IT IS HEREBY ORDERED, ADJUDGED AND DECREED that *Plaintiffs' Renewed* Motion for Preliminary Injunction is hereby denied, with prejudice;

IT IS FURTHER ORDERED, ADJUDGED AND DECREED that Plaintiffs' Motion For Leave To Amend Amended Complaint, is hereby denied, with prejudice;

8 IT IS FURTHER ORDERED, ADJUDGED AND DECREED that Plaintiffs' Motion For
 9 Evidentiary Hearing And Stay Of Order For Rule 11 Fees And Costs, is hereby denied, with
 10 prejudice;

IT IS FURTHER ORDERED, ADJUDGED AND DECREED that Plaintiffs' Motion For Court To Reconsider Order Of Dismissal, is hereby denied, with prejudice;

IT IS FURTHER ORDERED, ADJUDGED AND DECREED that Defendants'
 Countermotion to Strike Plaintiffs' Rogue and Untimely Opposition Filed 1/5/17 (titled
 Opposition to "Countermotion" but substantively an Opposition to the 10/21/16 Motion for
 Attorney's Fees And Costs, granted November 21, 2016), is hereby granted, and such Opposition
 is hereby stricken;

IT IS FURTHER ORDERED, ADJUDGED AND DECREED that Defendants' request for \$20,818.72 in costs, including the \$5,406 already awarded on November 21, 2016, and the balance of \$15,412.72 in costs through October 20, 2016, pursuant to their timely *Memorandum* of Costs and Disbursements, is hereby granted and confirmed to Defendants, no Motion to Retax having been filed by Plaintiffs. Said costs are hereby reduced to Judgment, collectible by any lawful means;

IT IS FURTHER ORDERED, ADJUDGED AND DECREED that the Judgment entered in favor of Defendants and against Plaintiffs in the sum of \$82,718.50, comprised of \$77,312.50

41

ROR024024

25456

ş

in attorneys' fees and \$5,406 in costs relating only to the preliminary injunction issues after the September 2, 2016 filling of Defendants' first Opposition through the end of the October, 2016 billing cycle, is hereby confirmed and collectible by any lawful means;

IT IS FURTHER ORDERED, ADJUDGED AND DECREED that Defendants Countermotion for Attorneys' Fees relating to their responses to Plaintiffs four (4) motions and one (1) opposition, and the time for appearance at this hearing, is hereby GRANTED. Defendants are hereby awarded additional attorneys' fees in the sum of \$30,000 relating to those matters pending for this hearing;

IT IS FURTHER ORDERED, ADJUDGED, AND DECREED that, therefore, Defendants are awarded a total sum of \$128,131.22 (\$20,818.72 in attorneys' fees and costs including the \$5,406 in the November 21, 2016 Minute Order and confirmed by the Fee Order filed January 20, 2017, \$77,312.50 in attorneys' fees pursuant to the November 21, 2016 Minute Order, as incorporated within and confirmed by Fee Order filed January 20, 2017, and \$30,000 16 in additional attorneys' fees relating to the instant Motions, Oppositions and Countermotions addressed in this Order), which is reduced to judgment in favor of Defendants and against Plaintiffs, collectible by any lawful means, plus legal interest;

IT IS FURTHER ORDERED, ADJUDGED AND DECREED that Plaintiffs' oral Motion for Stay pending appeal is hereby denied;

42

DATED this day of January, 2017.

2

3

5

б 7

8

9

10

11

12

13

14

15

17

18

19

20

21

ROR024025

25457

Þ

·

ROR024026

25458

1	ORDR	
. 2	DISTRICT COURT	
3	CLARK COUNTY, NEVADA	
· 4	JACK B. BINION, an individual; DUNCAN R. CASE NO. (A. 15.720053-B	
5	and IRENE LEE, individuals and Trustees of the LEE FAMILY TRUST; ROBERT N. and 03/22/2017 03:46:49 PM	
6	NANCY C. PECCOLE, individuals, and	
7	PECCOLE TRUST; FRANK A. SCHRECK, an	
8	individual; TURNER INVESTMENTS, LTD., a CLERK OF THE COURT Nevada Limited Liability Company; and	
9	ROGER P. and CAROLYN G. WAGNER, individuals and Trustees of the WAGNER	
10	FAMILY TRUST,	
11	Plaintiffs,	
. 12	vs.	
13	FORE STARS, LTD., a Nevada Limited	
. 14	THE THE COMPANY AND AND AND A COMPANY AND A	
15	ACRES, LLC, a Nevada Limited Liability	
16	Company; and THE CITY OF LAS VEGAS	
17	Defendants.	
- 18	ORDER GRANTING DEFENDANTS FORE STARS, LTD., 180 LAND CO., LLC	
19		
20	LAS VEGAS' MOTION TO DISMISS THE SECOND CAUSE OF ACTION OF FIRST AMENDED COMPLAINT	
21	THE COURT FINDS after review that on November 14, 2016, Defendants Fore	
22	Stars, Ltd., 180 Land Co., LLC, and Seventy Acres, LLC filed a Motion to Dismiss	
23	Plaintiff's First Amended Complaint and on November 14, 2016, Defendant City of Las	
24		
25	Vegas filed à separate Motion to Dismiss Plaintiff's First Amended Complaint	
26	(collectively the "Motions"). On December 29, 2016, Plaintiffs' filed an Opposition to	
27	the Motions and a Countermotion under NRCP 56(f).	
28		
	L L	



.

THE COURT FURTHER FINDS after review that the Motions and Countermotion were set for a Hearing on Motions Calendar on February 2, 2017. Following the hearing, the Court took the matter under advisement regarding the Plaintiffs' second claim for relief for declaratory judgment based on NRS Chapter 278A. THE COURT FURTHER FINDS after review that NRS Chapter 278A does not

1

2 3

4

5

26

27

28

apply to common interest communities pursuant to NRS 116.1201(4). Plaintiffs claim
ownership interest in the common interest communities known as Queenseidge or One
Queenseidge Place. For this reason, NRS Chapter 278A is not applicable and Plaintiffs'
request for declaratory judgment fails to state a claim upon which relief can be granted.

 11
 THE COURT FUTHER FINDS after review that NRS Chapter 278A only

 12
 applies to the City of Las Vegas upon enactment of ordinances which the City of Las

 13
 Vegas has not adopted. Queensridge or One Queensridge Place, as part of the Peecole

 14
 Ranch Master Plan Phase II, is located within the City of Las Vegas and for this

 15
 additional reason NRS Chapter 278A is not applicable to the instant case and Plaintiffs'

 17
 requested for declaratory judgment fails to state a claim upon which relief can be granted.

 18
 THE COURT ORDERS for good cause appearing. Defendant Fore Stars, Ltd.,

THE COURT ORDERS for good cause appearing, Defendant Fore Stars, Ltd.,
 180 Land Co., LLC, and Seventy Acres, LLC's Motion to Dismiss Plaintiff's second
 cause of action for declaratory relief in Plaintiff's First Amended Complaint is
 GRANTED.

THE COURT FURTHER ORDERS for good cause appearing, Defendant City
 of Las Vegas' Motion to Dismiss Plaintiff's second cause of action for declaratory relief
 in Plaintiff's First Amended Complaint is GRANTED.

THE COURT FURTHER ORDERS for good cause appearing, Plaintiff's Countermotion under NRCP 56(f) is DENIED. Defendant Fore Stars, Ltd., 180 Land

3

ROR024028

25460

Co., LLC, and Seventy Acres to draft Findings of Fact and Conclusions of Law in an 1 Order pursuant to the Court's Order dated March 22, 2017, and to present them only after 2 3 all parties' counsel have the ability to review and approve the form of the Findings and 4 Conclusions. ő THE COURT FURTHER ORDERS for good cause appearing, the status check 6 set for March 21, 2017 is vacated. 7 Dated: March 22, 2017 8 9 10 \$ NANCY ALLI DISTRICT COURT JUDGE 11 12 CERTIFICATE OF SERVICE 13 14 I hereby certify that on or about the date signed I caused the foregoing document to be 15 electronically served pursuant to EDCR 8.05(a) and 8.05(f), through the Eighth Judicial District Court's electronic filing system, with the date and time of the electronic service 16 substituted for the date and place of deposit in the mail and by email to: 17 Greenberg Traurig - Mark E. Ferrario, Esq. 18 ferrariom@gtlaw.com 19 The Jimmerson Law Firm, P.C. - James J. Jimmerson, Esq. jij@jimmersonlawfirm.com 20Pisanelli Bice, PLLC - Todd L. Bice, Esq. 21 tlb@pisanellibice.com; smt@pisanellibice.com 22 23 24 25 Karen Lawrence Judicial Executive Assistant 26 27 28 3 ROR024029

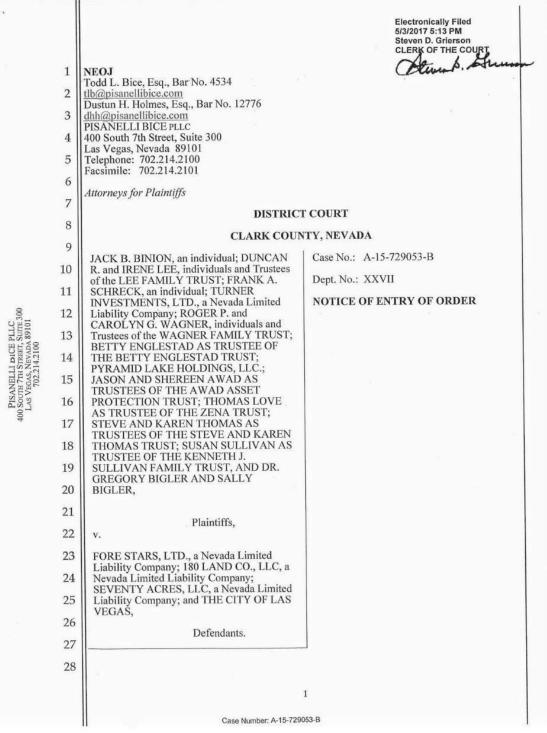
25461

ទ

.

ROR024030

25462



ROR024031



1			
1	PLEASE TAKE NOTICE that a "Finding of Fact, Conclusions of Law and Order		
2	Granting in Part and Denying in Part, Defendant City of Las Vegas' Motion to Dismiss Plaintiff's		
3	First Amended Complaint, and Defendants' Fore Stars, Ltd; 180 Land Co., LLC, Seventy Acres,		
4	LLC's Motion to Dismiss Plaintiff's First Amended Complaint, and Denying Plaintiff's		
5	Countermotion Under NRCP 56(f)" was entered in the above-captioned matter on May 2, 2017, a		
6	true and correct copy of which is attached hereto.		
7	DATED this 3rd day of May, 2017.		
8	PISANELLI BICE		
9	By: /s/ Todd L. Bice		
10	By: <u>/s/ Todd L. Bice</u> Todd L. Bice, Esq., Bar No. 4534 Dustun H. Holmes, Esq., Bar No. 12776		
11	400 South 7th Street, Suite 300 Las Vegas, Nevada 89101		
12			
13	Attorneys for Plaintiffs		
14			
15			
16			
17			

2

ź

PISANELLI, DIUR PLLC 400 South 7th Street, Suite 3 Las Vegas, Nevada 89101 702.214.2100

28

7

7

ROR024032



| .

i

	1	CERTIFICATE OF SERVICE		
	2		ployee of PISANELLI BICE PLLC, and that on	
	3	this 3rd day of May, 2017, I caused to be served via the Court's E-Filing system true and correct		
	4	copies of the above and foregoing NOTICE OF ENTRY OF ORDER to the following:		
	5			
	6	Mark E. Ferrario, Esq. GREENBERG TRAURIG	Bradford R. Jerbic, Esq. Jeffry M. Dorocak, Esq.	
	7	3773 Howard Hughes Pkwy, Suite 400 North Las Vegas, NV 89169	495 South Main Street, Sixth Floor Las Vegas, NV 89101	
	8	lvlitdock@gtlaw.com	jdorocak@lasvegasnevada.gov	
	9	and	Attorneys for the City of Las Vegas	
. ti	10	James J. Jimmerson, Esq., Bar No. 264		
0	11	The JIMMERSON LAW FIRM, P.C. 415 South Sixth Street, Suite 100		
400 SOUTH 7TH STREET, SUITE 300 Las VEGAS, NEVADA 89101 702.214.2100	12	Las Vegas, Nevada 89101		
EET, SU ADA 89	13	Attorney for Fore Stars, Ltd., 180 Land Co., LLC and Seventy Acres, LLC		
IH STR S, NEV 2.214.2	14			
S VEGA	15		/s/ Shannon Dinkel	
400 Sc LA	16	Ār	n employee of PISANELLI BICE PLLC	
	17	-		
	18 19			
	20			
	20			
	21			
	22	1		
	23			
	24			
	26			
	20			
	28			
	20		3	

ROR024033



	ORDR	Electronically Filed 5/2/2017 1:41 PM Steven D. Grierson CLERK OF THE COURT Ottom A, Atum
2	DISTRICT	
3	CLARK COUN JACK B. BINION, an individual; DUNCAN	CASE NO. A-15-729053-B
4	R. and IRENE LEE, individuals and Trustees	DEPT. NO. XXVII
5	SCHRECK, an individual; TURNER	Courtroom #3A
. 6	Liability Company; ROGER P. and CAROL YN G. WAGNER, individuals and Trustees	
7 8 9 10 11 12 13 14	of the WAGNER FAMILY TRUST; BETTY ENGLESTAD AS TRUSTEE OF THE BETTY ENGLESTAD TRUST; PYRAMID LAKE HOLDINGS, LLC.; JASON AND SHEREEN AWAD AS TRUSTEES OF THE AWAD ASSET PROTECTION TRUST; THOMAS LOVE AS TRUSTEE OF THE ZENA TRUST; STEVE AND KAREN THOMAS AS TRUSTEES OF THE STEVE AND KAREN THOMAS TRUST; SUSAN SULLIVAN AS TRUSTEE OF THE KENNETH J.SULLIVAN FAMILY TRUST, AND DR. GREGORY BIGLER AND SALLY BIGLER Plaintiffs,	FINDINGS OF FACT, CONCLUSIONS OF LAW AND ORDER GRANTING IN PART AND DENYING IN PART, DEFENDANT CITY OF LAS VEGAS' MOTION TO DISMISS PLAINTIFF'S FIRST AMENDED COMPLAINT, AND DEFENDANTS' FORE STARS, LTD; 180 LAND CO., LLC, SEVENTY ACRES, LLC'S MOTION TO DISMISS PLAINTIFF'S FIRST AMENDED COMPLAINT, AND DENYING PLAINTIFF'S COUNTERMOTION UNDER NRCP 56(f)
15	VS.	Date of Hearing: February 2, 2017
16 17 18	FORE STARS, LTD., a Nevada Limited Liability Company; 180 LAND CO., LLC, a Nevada Limited Liability Company; SEVENTY ACRES, LLC, a Nevada Limited Liability Company; and THE CITY OF LAS VEGAS,	Time of Hearing: 1:30 pm
19	Defendants,	
20		
21		
22	THIS MATTER coming on for hearing on the 2 <sup>nd</sup> day of February, 2017 on Defendants CITY	
23	OF LAS VEGAS' Motion to Dismiss Plaintiffs' First Amended Complaint, and Defendants FORE	
24	STARS, LTD; 180 LAND CO., LLC, SEVENTY ACRES, LLC'S Motion to Dismiss Plaintiffs' First	
25	Amended Complaint, and Plaintiffs' Oppositions thereto, and Countermotions under NRCP 56(f), and	
26	the Court having reviewed the papers and pleadings on file and heard the arguments of counsel at the	
27	hearing, and good cause appearing hereby	
28	FINDS and ORDERS as follows:	
	Case Number: A-15-7/	29053-B

ROR024034



1. Plaintiffs First Amended Complaint alleges two causes of action. Plaintiffs' first cause of action alleges Defendants violated NRS 278.4925 and LVMC § 19.16.070 in the recordation of a parcel map. Plaintiffs' second cause of action alleges a claim for declaratory relief based upon, as Plaintiffs allege, "Plaintiffs' rights to notice and an opportunity to be heard prior to the recordation of any parcel map," and "Plaintiffs' rights under NRS Chapter 278A and the City's attempt to cooperate with the other Defendants in circumventing those rights." (First Amended Complaint, p. 16).

2. Defendants' Motions to Dismiss Plaintiffs' First Amended Complaint are made pursuant to NRCP 12(b)(5). Accordingly, the Court must "regard all factual allegations in the complaint as true and draw all inferences in favor of the nonmoving party." Stockmeier v. Nevada Dep't of Corr. Psychological Review Panel, 124 Nev. 313, 316, 183 P.3d 133, 135 (2008). The court may not consider matters outside the allegations of Plaintiffs' complaint. Breliant v. Preferred Equities Corp., 109 Nev. 842, 847, 858 P.2d 1258, 1261 (1993).

3. The Court finds that Plaintiffs have stated claims upon which relief may be granted as it relates to the parcel map recording alleged in Plaintiffs' First Amended Complaint.

4. Moreover, the Court finds that Plaintiffs have standing and rejects Defendants' argument that Plaintiffs have failed to exhaust their administrative remedies as no notice was provided to Plaintiffs.

5. The Court took under submission Defendant's Motion to Dismiss the Second Cause of Action in Plaintiffs' First Amended Complaint (Declaratory Relief) as to whether Plaintiffs have any rights under NRS 278A over Defendants' property. Plaintiffs seek an order "declaring that NRS Chapter 278A applies to the Queenridge/Badlands development and that no modifications may be made to the Peccole Ranch Master Plan without the cousent of property owners" and "enjoining Defendants from taking any action (iii) without complying with the provisions of NRS Chapter 278A." (First Amended Complaint, p. 16).

6. The Court finds that Plaintiffs' second claim for relief for declaratory judgment based upon NRS Chapter 278A fails to state a claim upon which relief may be granted.

27 28

1

2

3

4

5

6

7

8

9

10

11

12

13

14

15

16

17

18

19

20

21

22

23

24

25

26

2

ROR024035

### 25467

7. The Court finds that pursuant to NRS 116.1201(4) as a matter of law NRS Chapter 278A does not apply to common interest communities. NRS 116.1201(4) provides, "The provisions of chapters 117 and 278A of NRS do not apply to common interest communities." Plaintiffs have alleged ownership interest in the common interest communities as defined in NRS Chapter 116 known as Queensridge or One Queensridge Place. For this reason, NRS Chapter 278A is not applicable to Plaintiffs' claim.

8. The Court further finds that a "planned unit development" as used and defined in NRS 278A only applies to the City of Las Vegas upon enactment of an ordinance in conformance with NRS 278A. Plaintiffs allege that Queensridge or One Queensridge Place is part of the Peccole Ranch Master Plan Phase II that is located within the City of Las Vegas. The City of Las Vegas has not adopted an ordinance in conformance with NRS 278A and for this additional reason NRS Chapter 278A is not applicable and Plaintiffs' request for declaratory judgment based upon NRS Chapter 278A fails to state a claim upon which relief can be granted.

Because the Court finds that Plaintiffs' claim for declaratory judgment based upon NRS
 278A fails under Rule 12(b)(5) of the Nevada Rules of Civil Procedure, Plaintiffs' countermotion
 under NRCP 56(f) is denied.

#### <u>ORDER</u>

NOW, THEREFORE:

IT IS HEREBY ORDERED that Defendants' Motion to Dismiss the First Cause of Action (Breach of NRS 278 and LVMC 19.16.070) and Second Cause of Action based upon the recordation of the parcel map in Plaintiffs' First Amended Complaint is hereby DENIED;

IT IS FURTHER ORDERED that Defendants' Motion to Dismiss the Second Cause of Action (Declaratory Relief) based upon NRS 278A in Plaintiffs' First Amended Complaint is hereby GRANTED, and is hereby dismissed, with prejudice.

ROR024036

# 

1 IT IS FURTHER ORDERED that Plaintiffs' Countermotion under NRCP 56(f) is hereby 2 DENIED. 3 Dated this Man , 2017. \_day of \_ 4 5 Nansin 1 Ali HONORABLE NANCY ALLF 6 Approved as to Form: 7 Respectfully Submitted: 8 JIMMERSON LAW FIRM PISANELLI BICE PLLC 9 Dutter 10 Todd L. Bice, Esq. James J. Jimmerson, Esq. 11 Nevada Bar No. 4534 Nevada Bar No. 00264 Dustun H. Holmes, Esq. 415 S. Sixth Street, #100 12 Nevada Bar No. 12776 Las Vegas, Nevada 89101 Attorneys for Fore Stars Ltd., 180 Land Co., 400 South 7th Street, Suite 300 13 Las Vegas, Nevada 89101 LLC, and Seventy Acres, LLC Attorneys for Plaintiffs 14 Approved as to Form: 15 CITY OF LAS VEGAS 16 17 Bradford R. Jerbie, Esq. 18 Nevada Bar No. 1056 Philip R. Byrnes, Esq. 19 Nevada Bar No. 0166 20 495 S. Main Street, 6th Floor Las Vegas, Nevada 89101 21 Attorneys for the City of Las Vegas 22 23 24 25 26 27 28 4

ROR024037



ROR024038

#### Excerpt of Brad Jerbic from 10/18/2016 Planning Commission Meeting Starting at 01:40:43

MR. JERBIC: I will be happy to. The - With all due respect to what everybody says, this is what I believe are the facts. When EMB acquired the property in Queensridge that's the Badlands golf course, they requested of the Planning Department a letter asking what the zoning classification, if there was any, for the golf course was at that time.

Planning provided two letters. One addressed three APN numbers. One addressed one APN number. Both of those letters identified those properties as having hard zoning RPD-7. RPD-7 no longer exists in our zoning code. But at the time it did exist, it allowed up to, that is up to, 7.49 units per acre. Because RPD-7 stands for residential planned development, the reason it is up to is you have to be compatible with surrounding land uses.

So as I have opined before, in my opinion, just my opinion, that if an individual were to come forward with RPD-7 and ask for seven and a half units per acre next to acre parcels, half-acre parcels, quarter-acre parcels, the

ROR024039

25471

Planning Department would not ever recommend approval of that because it's not harmonious or compatible?

The other thing a lot of people have said is that gives you a right to build up to 7.9 units per acre. I have said it does not give you a right to build 7.9 units per acre. It gives you a right to ask. Now, does denial of 7.9 units per acre -- 7.49 units per acre amount to inverse condemnation? Absolutely not.

Mr. Schreck is correct. I have told him that. I have told the HOA meetings. Every meeting I have gone to I have said that. And the developer here will say the same thing. They do not believe that there is an inverse condemnation case if 7.49 units per acre were denied.

However, and this is where there will be some disagreement I'm sure, the developer did acquire property that has hard zoning. Many other golf courses here in town are zoned very specifically for civic use or for open space use. This golf course was not. I don't know why.

But 25 years ago or more when the hard zoning went into place, it covered the entire golf course, the 250 that was referenced by Mr. Kaempfer. As a result the developer has a right to come in and ask for some development there. What

ROR024040

25472

that development is, how much there is is up to this Planning Commission and up to the Las Vegas City Council. Excerpt of Brad Jerbic from 10/18/2016 Planning Commission Meeting Ending at 01:43:05

ROR024041

25473

L

.

. . . . . .

ROR024042

25474

ACK B. BINION, an individual; DUNCAN R. and IRENE LEE, individuals and Trustees of the LEE FAMILY TRUST; FRANK A. SCHRECK, an individual; TURNER SCHRECK, an individual; TURNER BIOLESTAD AS TRUST; POR HAIMING Liability company; ROGER P. and CAROLYN WAGNER, FAMILY TRUST; BETTY ENGLESTAD AS TRUSTE OF THE BETTY ENGLESTAD TRUST; PYRAMD LAKE HOLDINGS, LLC; JASON AND SHERREN ANDAD AS TRUSTEE OF THE ZENAT TRUST; STEVE AND KAREN THOMAS AS TRUSTEE OF THE STEVE AND KAREN HOMAS TRUST; SUSAN SULLIVAN AS TRUSTEE OF THE STEVE AND KAREN BIGLER AND SALLY BIGLER Plaintiffs, vs.     CASE NO. A-15-729053-B. DEFENDANTS FORE STARS, LTD, GOVERNMENT TRUST; OF THE DETTY ENGLESTAD AS TRUSTE OF THE BETTY ENGLESTAD AS TRUSTEE OF THE WATA ASSET PROTECTION TRUST; THOMAS TRUSTEE OF THE XTEVE AND KAREN THOMAS AS TRUSTEE OF THE STEVE AND KAREN THOMAS AS TRUSTEE OF THE STEVE AND KAREN THOMAS AS TRUSTEE OF THE STEVE AND CALLY BIGLER AND SALLY BIGLER Plaintiffs, vs.     OTOM FOR SUMMARY JUDGMENT ON ISSUE OF ALLEGED VILLOWFULNESS' OF PARCEL MAP       0     Defendants.     Defendants.	1 2 3 4 5 6	MOT James J. Jimmerson, Esq. Nevada State Bar No. 00264 JIMMERSON LAW FIRM, P.C. 415 South 6th Street, Suite 100 Las Vegas, Nevada 89101 Telephone: (702) 388-7171 Facsimile: (702) 380-6422 Email: ks@jimmersonlawfirm.com Attomeys for Fore Stars, Ltd. 180 Land Co., LLC and Seventy Acres, LLC	Electronically Filed 6/12/2017 7:36 PM Steven D. Grierson CLERK OF THE COURT
9     CLARK COUNTY, NEVADA       10     JACK B. BINION, an individual; DUNCAN R. and IRENE LEE, individuals and Trustees of the LEE FAMILY TRUST; FRANK A. SCHRECK, an individual; DUNCAN R. SCHRECK, LIC; JASON AND SHEREN AWAGNER FAMILY TRUST; PYRAMID LAKE HOLDINGS, LLC.; JASON AND SHEREN AWAD AS TRUSTEES OF THE AWAD ASSET PROTECTION TRUST; THOMAS LOVE AS TRUSTEES OF THE AWAD ASSET PROTECTION TRUST; THOMAS LOVE AS TRUSTEE OF THE ZENA RUST; STEVE AND KAREN THOMAS AS TRUSTEE OF THE ZENA RUST; SUSAN SULLIVAN AS TRUSTEE OF THE ZENA RUST; SUSAN SULLIVAN AS TRUSTEE OF THE KENNETH J. SULLIVAN BIGLER AND SALLY BIGLER Plaintiffs, vs. 20 21 22 23 24 24 25 24 26 27 28 21 31 31 31 31 31 31 31 31 31 31 31 31 31		DISTRICT C	OURT
JACK B. BINION, an individual; DUNCAN R. and IRENE LEE, individuals and Trustees of the LEE FAMILY TRUST; FRANK A. SCHRECK, an individual; TURNER INVESTMENTS, LTD., a Nevada Limited Liability Company; ROGER P. and CAROLYN WAGNER, FAMILY TRUST, BETTY ENGLESTAD AS TRUSTEE OF THE BETTY ENGLESTAD AS TRUSTEE OF THE BETTY ENGLESTAD AS TRUSTEE OF THE AWAD ASSET PROTECTION TRUST; THOMAS LOVE AS TRUSTEES OF THE AWAD ASSET PROTECTION TRUST, THOMAS COVE AS TRUSTES OF THE AWAD ASSET PROTECTION TRUST, THOMAS TRUSTEE OF THE KENNETH J. SULLIVAN STRUSTEE OF THE KENNETH J. SULLIVAN FORE STARS, LTD., a Nevada Limited Liability Company; 180 LAND CO., LLC, a Nevada Limited Liability Company; 180 LAND CO.,			( NEVADA
and IRENE LEE, individuals and Trustees of the LEE FAMILY TRUST; FRANK A. SCHRECK, an individual; TURNER INVESTMENTS, LTD., a Nevada Limited Liability Company; ROGER P. and CAROLYN G. WAGNER, individuals and Trustees of the WAGNER, FAMILY TRUST; BETTY ENGLESTAD AS TRUSTEE OF THE BETTY ENGLESTAD AS TRUSTEE OF THE BETTY ENGLESTAD TRUST; PYRAMID LAKE HOLDINGS, LLC; JASON AND SHEREEN AWAD AS TRUSTEES OF THE AWAD LOVE AS TRUSTEES OF THE AWAD LOVE AS TRUSTEE OF THE AWAD TRUSTEES OF THE STEVE AND KAREN TRUSTEES OF THE STEVE AND KAREN TRUSTEE OF THE STEVE AND KAREN TRUSTEE OF THE KENNETH J. SULLIVAN AS TRUSTEE OF THE KENNETH J. SULLIVAN AS TRUSTEE OF THE KENNETH J. SULLIVAN FAMILY TRUST, AND DR. GREGORY BIGLER AND SALLY BIGLER Plaintiffs, vs. Defendants.	9		
11       the LEE FAMILY TRUST; FRANK A.       DEPT. NO. XXVII         12       INVESTMENTS, LTD., a Nevada Limited       Courtroom #3A         13       G. WAGNER, Individuals and Trustees of the BETTY       ENGLESTAD TRUST; PYRAMID LAKE         14       ENGLESTAD TRUST; PYRAMID LAKE         15       HOLDINGS, LLC; JASON AND SHEREEN         AWAD AS TRUSTEES OF THE BETTY         16       ASSET PROTECTION TRUST; THOMAS         17       STEVE AND KAREN THOMAS AS         18       THOMAS TRUST; SUSAN SULLIVAN AS         18       TRUSTEE OF THE ZENA TRUST;         19       PAMILY TRUST, AND DR. GREGORY         18       FAMILY TRUST, AND DR. GREGORY         19       BIGLER AND SALLY BIGLER         20       Vs.         21       FORE STARS, LTD., a Nevada Limited Liability         22       Liability Company; 180 LAND CO., LLC, a         24       Defendants.         25       Defendants.         26       1         27       28	10		CASE NO. A-15-729053-B
12       INVESTMENTS, LTD., a Nevada Limited Liability Company; ROGER P. and CAROLYN WAGNER, individuals and Trustees of the WAGNER, FAMILY TRUST, BETTY ENGLESTAD TRUST; PYRAMID LAKE HOLDINGS, LLC.; JASON AND SHERREN AWAD AS TRUSTEES OF THE BETTY ENGLESTAD TRUST; THE AWAD ASSET PROTECTION TRUST; THOMAS LOVE AS TRUSTEE OF THE ZENA TRUST; STEVE AND KAREN THOMAS TRUSTEES OF THE STEVE AND KAREN TRUSTEES OF THE STEVE AND KAREN TRUSTEES OF THE STEVE AND KAREN BIGLER AND SALLY BIGLER Plaintiffs, vs.       MOTION FOR SUMMARY JUDGMENT ON ISSUE OF ALLEGED "UNLAWFULNESS" OF PARCEL MAP         20       Plaintiffs, vs.         21       FORE STARS, LTD., a Nevada Limited Liability Company; 160 LAND CO., LLC, a Nevada Limited Liability Company; SEVENTY ACRES, LLC, a Nevada Limited Liability Company; and THE CITY OF LAS VEGAS,         24       Defendants.         25       Defendants.	11	the LEE FAMILY TRUST; FRANK A. SCHRECK, an individual; TURNER	DEPT. NO. XXVII
13       G. WAGNER, individuals and Trustees of the WAGNER FAMILY TRUST. BETTY ENGLESTAD AS TRUSTEE OF THE BETTY ENGLESTAD AS TRUSTEE OF THE BETTY ENGLESTAD AS TRUSTES OF THE AWAD LAKE HOLDINGS, LLC.; JASON AND SHEREEN AWAD AS TRUSTEES OF THE AWAD SALEX FORTECTION TRUST. THOMAS LOVE AS TRUSTEES OF THE ZENA TRUST.       DEFENDANAS JUGGMENT ON ISSUE OF ALLEGED "UNLAWFULNESS" OF PARCEL MAP         16       ASSET PROTECTION TRUST. THOMAS LOVE AS TRUSTEES OF THE ZENA TRUST.       TRUSTEES OF THE ZENA TRUST.         17       STEVE AND KAREN THOMAS AS TRUSTEES OF THE STEVE AND KAREN THOMAS TRUST.       SULLIVAN AS TRUST.         18       THOMAS TRUST. SUSAN SULLIVAN AS TRUSTEE OF THE XENNETH J. SULLIVAN FAMILY TRUST, AND DR. GREGORY BIGLER AND SALLY BIGLER       Plaintiffs, vs.         20       Plaintiffs, vs.       Plaintiffs, vs.         21       FORE STARS, LTD., a Nevada Limited Liability Company; SEVENTY ACRES, LLC, a Nevada Limited Liability Company; SEVENTY ACRES, LLC, a Nevada Limited Liability Company; and THE CITY OF LAS VEGAS, Defendants.         23       Defendants.	12	INVESTMENTS, LTD., a Nevada Limited	Courtroom #3A
14       ENGLESTAD AS TRUSTEE OF THE BETTY ENGLESTAD TRUST; PYRAMID LAKE         15       HOLDINGS, LLC.; JASON AND SHEREEN AWAD AS TRUSTEES OF THE AWAD         16       ASSET PROTECTION TRUST; THOMAS LOVE AS TRUSTEE OF THE ZENA TRUST;         17       STEVE AND KAREN THOMAS AS TRUSTEE OF THE STEVE AND KAREN STRUSTEE OF THE KENNETH J. SULLIVAN FAMILY TRUST; SUSAN SULLIVAN STRUST; SUSAN SULLIVAN BIGLER AND SALLY BIGLER Plaintiffs, vs.         20       Plaintiffs, vs.         21       FORE STARS, LTD., a Nevada Limited Liability Company; 180 LAND CO., LLC, a Nevada Limited Liability Company, SEVENTY ACRES, LLC, a Nevada Limited Liability Company; and THE CITY OF LAS VEGAS,         24       Defendants.         25       Image: Severy	13	G. WAGNER, individuals and Trustees of the	
<ul> <li>HOLDINGS, LLC.; JASON AND SHEREEN AWAD AS TRUSTEES OF THE AWAD ASSET PROTECTION TRUST; THOMAS LOVE AS TRUSTEE OF THE ZENA TRUST;</li> <li>STEVE AND KAREN THOMAS AS TRUSTEES OF THE STEVE AND KAREN INCOME STRUST; SUSAN SULLIVAN AS TRUSTEE OF THE KENNETH J. SULLIVAN BIGLER AND SALLY BIGLER Plaintiffs, vs.</li> <li>FORE STARS, LTD., a Nevada Limited Liability Company; 180 LAND CO., LLC, a Nevada Limited Liability Company; and THE CITY OF LAS VEGAS,</li> <li>Defendants.</li> <li>1</li> </ul>	14	ENGLESTAD AS TRUSTEE OF THE BETTY	
LOVE AS TRUSTEE OF THE ZENA TRUST;         17       STEVE AND KAREN THOMAS AS TRUSTEES OF THE STEVE AND KAREN         18       THOMAS TRUST; SUSAN SULLIVAN AS TRUSTEE OF THE KENNETH J. SULLIVAN AS TRUSTEE OF THE KENNETH J. SULLIVAN BIGLER AND SALLY BIGLER         20       Plaintiffs, Vs.         21       FORE STARS, LTD., a Nevada Limited Liability Company; 180 LAND CO., LLC, a Nevada Limited Liability Company; SEVENTY ACRES, LLC, a Nevada Limited Liability Company; and THE CITY OF LAS VEGAS,         24       Defendants.         25       1         26       1         27       1         28       1	15	HOLDINGS, LLC.; JASON AND SHEREEN AWAD AS TRUSTEES OF THE AWAD	ON ISSUE OF ALLEGED
18       TRUSTEES OF THE STEVE AND KAREN THOMAS TRUST; SUSAN SULLIVAN AS TRUSTEE OF THE KENNETH J. SULLIVAN FAMILY TRUST, AND DR. GREGORY BIGLER AND SALLY BIGLER         20       Plaintiffs, Vs.         21       FORE STARS, LTD., a Nevada Limited Liability Company; 180 LAND CO., LLC, a Nevada Limited Liability Company; SEVENTY ACRES, LLC, a Nevada Limited Liability Company; and THE CITY OF LAS VEGAS,         24       Defendants.         25	16		"UNLAWFULNESS" OF PARCEL MAP
19       TRUSTEE OF THÉ KENNETH J. SULLIVAN FAMILY TRUST, AND DR. GREGORY BIGLER AND SALLY BIGLER         20       Plaintiffs, vs.         21       FORE STARS, LTD., a Nevada Limited Liability Company; 180 LAND CO., LLC, a Nevada Limited Liability Company; SEVENTY ACRES, LLC, a Nevada Limited Liability Company; and THE CITY OF LAS VEGAS,         24       Defendants.         25       1         26       1	17		
BIGLER AND SALLY BIGLER Plaintiffs, vs. FORE STARS, LTD., a Nevada Limited Liability Company; 180 LAND CO., LLC, a Nevada Limited Liability Company; SEVENTY ACRES, LLC, a Nevada Limited Liability Company; and THE CITY OF LAS VEGAS, Defendants. 25 26 27 28	18		
20     Plaintiffs,       21     Vs.       21     FORE STARS, LTD., a Nevada Limited       22     Liability Company; 180 LAND CO., LLC, a       Nevada Limited Liability Company; SEVENTY       23     ACRES, LLC, a Nevada Limited Liability       24     Defendants.       25       26       27       28	19		
21       FORE STARS, LTD., a Nevada Limited         22       Liability Company; 180 LAND CO., LLC, a         Nevada Limited Liability Company; SEVENTY         23       ACRES, LLC, a Nevada Limited Liability         24       Defendants.         25	20	Plaintiffs,	
Nevada Limited Liability Company; SEVENTY       ACRES, LLC, a Nevada Limited Liability       Company; and THE CITY OF LAS VEGAS,       Defendants.       26       27       28       1	21	FORE STARS, LTD., a Nevada Limited	
ACRES, LLC, a Nevada Limited Liability Company; and THE CITY OF LAS VEGAS, Defendants. 26 27 28	22	Nevada Limited Liability Company; SEVENTY	
Defendants. 26 27 28	23	ACRES, LLC, a Nevada Limited Liability	
26 27 28	24	Defendants.	
27 28 i	25	·	
28	26		
í í	27		
	28		·
			·
			53-B

Hellor - Lan

- 2888 CALIFORNIA

Ч,

ROR024043



Come now Defendants Fore Stars, Ltd. ("Fore Stars"), 180 Land Co., LLC ("180 Land Co") and Seventy Acres, LLC ("Seventy Acres") (collectively "Developer Defendants"), and hereby submit their Motion for Summary Judgment, to dismiss with prejudice the remaining claim(s) against them as it relates to Plaintiffs' baseless allegations that Fore Stars' submission of its parcel map, and/or the City of Las Vegas' approval and release of the same for recordation, was "unlawfui" and/or that the same allegedly "breached" NRS 278 and LVMC 19.16.070.

 $\mathbf{2}$ 

IH

III

This Motion is based on NRCP 56, the pleadings and papers on file herein, the attached memorandum of points and authorities, the Declaration of Frank Pankratz, attached hereto as **Exhibit "A,"** the Declaration of Counsel, attached hereto as **Exhibit "B,"** the Declaration of Paul Burn with CV, attached hereto as **Exhibit "C,"** the deposition testimony of representatives of the City of Las Vegas, representative(s) of the Plaintiffs, and representatives of the Developer Defendants, the supporting exhibits attached hereto, and any oral argument this Court should choose to entertain at a hearing on this motion. Dated this *M* day of June, 2017.

#### JIMMERSON LAW FIRM, P.C.

ii

James J. dimmerson, Esq. Email: ks@jimmersonlawfirm.com Nevada State Bar No. 000264 JIMMERSON LAW FIRM, P.C. 415 South 6th Street, Suite 100 Las Vegas, Nevada 89101 Telephone: (702) 388-7171 Facsimile: (702) 380-6422 Attorneys for Fore Stars, Ltd., 180 Land Co., LLC and Seventy Acres, LLC

ROR024044



: :	,	
÷	1	
1	2	NOTICE OF MOTION
	3	TO: ALL PARTIES AND ATTORNEYS OF RECORD
	4	YOU AND EACH OF YOU will please take notice that the undersigned will bring the
	5	foregoing Defendants Fore Stars, Ltd., 180 Land Co., LLC and Seventy Acres, LLC's
	6	Motion for Summary Judgment On Issue Of Alleged "Unlawfulness" Of Parcel Map for
	7	hearing before the above-entitled Court in Department XXVII, on the 20th day of
	8	July, 2017, at 10:30 a.m./p.m., or as soon thereafter as counsel may be
	9	heard.
	10	Dated this <u>/2<sup>#</sup></u> day of June, 2017.
	10	JIMMERSON LAW FIRM, P.C.
:	11	James J dimmerson, Esg.
	12	Nevada State Bar No. 000264 415 South 6th Street, Suite 100
	13	Las Vegas, Nevada 89101
	14	Telephone: (702) 388-7171 Attorneys for Fore Stars, Ltd., 180 Land Co., LLC
	15	and Seventy Acres, LLC
	17	
	17	
	19 20	
	20 21	
	21	
	22	
	23 24	
	24 25	
	25	
	20	
	28	
	20	
		ili
	. 1	, , , , , , , , , , , , , , , , , , ,

ROR024045

25477

#### MEMORANDUM OF POINTS AND AUTHORITIES

#### INTRODUCTION

1

2

3

4

5

6

7

8 9

10

11

12

13

14

15

2I

23

27

28

i.

This case involves claims by Plaintiffs concerning Defendants' alleged "violation of Nevada law in the recording of a parcel map" on June 15, 2015. See Amended Complaint ¶ 1; 72-74; 76. Plaintiff's Complaint fails in its claim the map was "unlawful," because as a matter of law, the preparation of such a parcel map, which merged three (3) contiguous large parcels of land (179.2 acres, 53.02 acres and 18.67 acres) and then divided the merged parcel into four (4) new parcels (166.99 acres, 70.52 acres, 11.28 acres and 2.13 acres), was not only proper, but was expressly required under state law and local ordinance. When dividing any land "into four lot or less" an applicant shall prepare a parcel map. NRS 278.461. Parcel maps merely draw boundary lines, and the map itself does not, on its own, grant entitlements for development, and therefore does not necessitate notice to abutting parcels.

16 Because Plaintiffs' claim has no merit, in an attempt to confuse the Court, Plaintiffs 17 sprinkte half-truths throughout the Amended Complaint, citing various sections of NRS 278 18 (and NRS 278A), which have no applicability to the instant case. In fact, Plaintiffs' scurrilous 19 allegations have no nexus to the law cited in the Amended Complaint. Indeed, Plaintiffs' 20 Amended Complaint is based on the false legal premise that Developer Defendants were required to file a "tentative map" despite (1) clear statutory provisions requiring the filing of 22 a parcel map because it involved "four lots or less" (See NRS 278.461), and (2) clear 24 statutory provisions requiring the filing of tentative maps only where land is subdivided into 25 five (5), or more, parcels, thereby creating a "subdivision". (See NRS 278.320) 26

Under NRS Chapter 278 - Planning and Zoning, the statutory requirements for the creation of a "parcel map" are separate and distinct (under Sections NRS 278.461-469) from the statutory requirements for the creation of a "tentative map" when creating a

1

ROR024046

25478

"subdivision" (NRS 278.320-329; 330-353). Similarly, Title 19 of the Unified Development Code of the City of Las Vegas ("LVMC"), the City of Las Vegas ordinances that govern mapping, also differentiates between a "Parcel Map," and a "Tentative Map," and details the process for each within separate sections of the LVMC. The "tentative map" sections simply do not apply to the parcel map filed by Developer Defendants, and Plaintiffs' improper attempt to apply the "tentative map" requirements a parcel map filed two years ago is nothing more than a transparent attempt to delay development, and avoid the "arbitrary and capricious" standard they would have to meet if they filed suit after exhausting their administrative remedies. In fact, during the period of pendency of the meritless Amended Complaint wherein Plaintiffs claim they were denied public notice (for an administrative action redrawing the property boundaries to land, but not affecting development entitlements), Plaintiffs have received countless notices and actively participated in Planning Commission and City Council hearings relating specifically to Developer Defendants requests to revise entitlements on their property.

4

1

2

3

4

5

6

7

8 9

10

11

12

13

14

15 16

18

19

20

21

22

27

17 Additionally, since their underlying claim regarding the June 18, 2015 parcel mapthe only parcel map referenced and objected to in their Amended Complaint-has no merit, Plaintiffs raised an entirely new claim in their Opposition to Defendants' Motion to Dismiss, that Developer Defendants have engaged in "serial mapping" in order to "evade" the requirements of NRS 278. While these factual allegations are entirely false and contained nowhere in the Amended Complaint, that claim, if they had been made therein, as a matter 23 24 of law, they would also have to be dismissed, as they are unsupported by Nevada law. 25 As will be shown herein, the Plaintiffs have failed to create any genuine issue of 26 material fact, and further have glaringly distorted the clear and controlling law that applies to parcel map processing. Indeed, both parties agree that this matter is a straightforward 28 statutory interpretation case for this Honorable Court to resolve. The City of Las Vegas

ROR024047

25479

1	parcel map approval process is a pure issue of law only, which is ripe for a dispositive ruling	
2	from this Honorable Court. This Motion for Summary Judgment should be granted, and the	
3	Amended Complaint should be dismissed as a matter of law.	
4	II. STATEMENT OF RELEVANT FACTS	
5 6	A. THE PARCEL MAP FILED BY FORE STARS, LTD IN JUNE, 2015.	
7	1. On March 2, 2015, the date that the entity Fore Stars, Ltd. changed ownership,	
8	it owned four (4) parcels of land, <sup>1</sup> as follows:	
9	a. APN# 138-31-713-002: 179.2 acres	
10	<ul> <li>b. APN# 138-31-610-002: 53.02 acres</li> <li>c. APN# 138-31-212-002: 18.67 acres</li> </ul>	
11	<ul> <li>d. APN# 138-31-712-004: 0.22 acres (never became part of a subsequent parcel map)</li> </ul>	
12	Division of land by parcel map for the purpose of sale or financing is a routine and	
13	typical. This was the purpose in the instant case. Fore Stars' was using its property as	
14 15	collateral for a loan. Because Fore Stars did not wish to pledge all 250 acres as security for	
16	the loan, Fore Stars reconfigured the boundaries of its property, re-drawing three lots <sup>2</sup> into	
17	four lots creating a 70 acre parcel which was then pledged as collateral for the loan. That 70-	
18	acre parcel was then transferred to a newly formed entity, Seventy Acres, LLC.	
19	Map revisions requires the engagement of "a professional land surveyor" to survey	
20	the property and prepare appropriate maps for submission and consideration by the City of	
21	Las Vegas, one that is "licensed by the state licensing board" which "guarantees that the	
22	licensee, the professional land surveyor has a minimum professional competency." <sup>3</sup> In this	
23 24	case, Developer Defendants engaged GCW Engineering, which "puts a great number of	
25	Case, Developer Defendance engaged Court Engineering, which puts a great humber of	
26		
27	<sup>1</sup> See depiction of Acquisition Parcels attached hereto as <b>Exhibit "D."</b>	
28	<sup>2</sup> A fourth lot, a tiny 0.22 acre parcel owned by Fore Stars was never part of any later Parcel Map. <sup>3</sup> See, e.g., Excerpts from Transcript of Alan Reikki, City Surveyor, attached as Exhibit "J," at 56:24-57:4; 57.	
	3	
		l

ś

ġ

ROR024048

25480

I	
1	maps through the system,"4 and whose Director, Paul Burn, Mr. Burn has 38 years of
2	experience as a licensed, registered professional land surveyor and supervisor, with
3	extensive mapping knowledge, familiarity with local conditions, and expertise in a vast array
4	, of development conditions. <sup>5</sup> Paul Burn created and oversaw the parcel map at issue, and
5 6	attests that he "followed the law" in the preparation of the subject map, and that its
7	classification and recordation as a "parcel map" was "appropriate".6
8	2. Thus, the three lots reflected in 1.a., b., and c. above, became four lots by virtue
9	of PM 120-49 (referred to as Parcel Map 59572 by Douglas Rankin) <sup>7</sup> (06/18/2015), filed by
10	Fore Stars, Ltd., all created as part of the same parcel map as follows:
11	a. Lot 1: APN#138-32-202-001: 2.13 acres.
12 13	b. Lot 2: APN# 138-32-301-004: 70.52 acres. This lot was created and used as collateral for financing purposes.
14	c. Lot 3: APN#138-31-702-002: 166.99 acres.
15	d, Lot 4: APN# 138-31-801-002: 11.28 acres,
16 17	The parcel map is attached hereto as Exhibit "E," and the visual depiction of the four
18	(4) lots created by this division is attached hereto as Exhibit "F." At the time the Parcel Map
19	was submitted, a beneficiary Statement for NLV, LLC was also submitted as required. <sup>8</sup> The
20	Court should note that this is the only Parcel Map Plaintiffs reference in their Amended
21	Complaint and, therefore, is the only Parcel Map at issue in this litigation.
22	111
23	
24	
25 26	<ul> <li><sup>4</sup> Id.</li> <li><sup>5</sup> See Declaration and CV of Paul Sum, Exhibit "C."</li> </ul>
27	<sup>6</sup> Id. <sup>7</sup> Parcel Maps are colloquially referenced by their File Book and Page number, and not the PMP number that Mr. Rankin incorrectly uses. For ease of comparison to the maps referenced by Mr. Rankin in his Declaration,
28	however, both references are being used here. Is See Beneficiary Statement attached hereto as Exhibit "G," See, also, Excerpts from Riekki Deposition, Exhibit "J," at 169:18-170:5.
	4
I	1

<

Ko.

765902 · · · · · ·

.....

ł

;

ROR024049

25481

1

i

#### B. DISCOVERY CONFIRMED THAT FILING THE PARCEL MAP WAS APPROPRIATE AND LAWFUL.

1

1

2

3

4

5

6

7

8

9

10

11

12

13

14

15

16

17

18

19

20

21

22

23

.24 25

Plaintiffs and Defendants each took the depositions of: 1) Tom Perrigo, City Planning Department Director, 2) Peter Lowenstein, City of Las Vegas Planning Manager, 3) Alan Riekki, the City Surveyor for the City of Las Vegas, and 4) Doug Rankin, a former Planning Manager in the City of Las Vegas Planning Department and witness for the Plaintiffs herein. Each of these witnesses was asked guestions directly regarding the propriety and legality of Developer Defendants' use of parcel maps on June 18, 2015 and afterwards.

Mr. Rankin, a witness for the Plaintiffs, was an employee of the City of Las Vegas Planning Department at the time the June 18, 2015 Parcel Map application was submitted. Mr, Rankin testified that he did not believe that the City Planning Department did anything to hurt the Plaintiffs and benefit the Developer Defendants.<sup>9</sup> Mr. Rankin testified that the City's approval of the Developer Defendants' Parcel Map at issue in this litigation, based upon his experience as a former City Planning Department Manager, was based upon the City's good faith belief that the Developer Defendants' request is consistent with the law.<sup>10</sup> Rankin admitted that he would defer to City Surveyor Alan Riekki with regard to City of Las Vegas decisions regarding surveying and mapping.11

Indeed, there is no evidence that Mr. Rankin himself, or on behalf of the Planning Department at the time the Parcel Map application was filed, ever objected to the Parcel Map application as being improper or in contravention of Nevada law!!

Doug Rankin testified that it is usually nineteen (19) different departments and agencies at the City of Las Vegas, and several professionals outside the City of Las Vegas, review each map as part of the mapping and land division process.<sup>12</sup> He believed the menand women of these departments and agencies to be competent in their duties.<sup>13</sup> Mr. Rankin,

<sup>9</sup> See Excerpt from Deposition of Doug Rankin of May 3, 2017, attached as Exhibit "H", at p. 323/In. 24-26 324/In. 5.

<sup>10</sup> Exhibit "H," Excerpts from Deposition of Doug Rankin at p. 272/ln. 12-20.

27 <sup>11</sup> Exhibit "H," Excerpts from Deposition of Doug Rankin at p. 220/In. 7-15. <sup>12</sup> Exhibit "H," Excerpts from Deposition of Doug Rankin at p. 159/in. 1-20.

28 <sup>13</sup> Exhibit "H," Excerpts from Deposition of Doug Rankin at p. 234/h. 14-19,

5

ROR024050

## 25482

1	again, Plaintiff's witness, even confirmed that he was unaware of anything "improper" with
2	respect to the parcel map approvals, and both the City, and the Developer Defendants, acted
3	in "good faith," and the issue is one of law:14
4 5	Q. As far as you know, did anyone approve a parcel map for any developer because of improper means, bribery or anything else?
6	A. I'm not aware of any of that.
7 8	Q. Are you aware of any planner who approved parcel maps as being in bed with or conniving with a developer?
9	A. I've not aware of any of that.
10	Q. It certainly is expected that these decisions be made <b>on the merits</b> by the City Planning Department employees?
11	A. I believe so.
12 13	Q, And while you can disagree or they can disagree, you believe that both sides are coming from a point of good faith?
14	MR. BICE: Objection to the form. Assumes facts not in evidence.
15	BY MR. JIMMERSON:
16	Q. As far as you know?
17	A. I believe they acted in good faith, as we are on our side.
18	Q. So what we have is a legal conclusion that is being disagreed upon, right?
19	A. I believe that is the point.
20	City of Las Vegas Planning Director Tom Perrigo testified that he had read the
21 22	Amended Complaint in this case-and specifically the allegations contained therein that the
23	City acted in complicity with the Developer Defendants-and denied that those allegations
24	were true or correct. <sup>15</sup> He was aware of no actions on the part of the City of Las Vegas that
25	were improper or unlawful.16 With regard to the Parcel Map process that is at issue in this
26	
27	<ol> <li><sup>14</sup> Exhibit "H," Excerpts from Deposition of Doug Rankin at p. 235/In. 2-22 (Emphasis added).</li> <li><sup>15</sup> See Deposition Transcript of Tom Perrigo, Vol. II of December 19, 2016, attached hereto as Exhibit "I," at p. 420/In. 20-421/In. 1).</li> </ol>
28	<ul> <li><sup>15</sup> Exhibit "I," Excerpts from Deposition of Tom Perrigo at p. 421/ln, 5-8.</li> </ul>
	6

'n

70

11. ALCOND.

-

ł

i

ROR024051

. .

;

4

# 25483

ļ	· · · · ·
1 2 3 4 5 6	litigation, he provided the various Plaintiffs with open access to his agency and his processes and did not conduct business behind closed doors. <sup>17</sup> He maintained that the City did not act improperly or in complicity with Developer Defendants or others to deprive the Plaintiffs and other homeowners of an opportunity to be heard. <sup>18</sup> City of Las Vegas City Surveyor, Alan Riekki testified that he had read Plaintiff's Amended Complaint and denied that the City of Las Vegas acted in complicity with the
7	Developer Defendants for approval of the Parcel Maps at issue in this litigation as alleged in
8	the Amended Complaint. <sup>19</sup> He also testified, explicitly that the parcel map "is not unlawful"
9	because:
10	"The parcel map was submitted in accordance with Chapter 278 of Nevada
11	Revised Statutes and, also, in accordance with local ordinance."
12	He was aware of no activity or actions by Developer Defendants that suggested that they
13	were trying to circumvent rules or regulations for which they are required to comply and there
14	had been no conduct by Developer Defendants to circumvent the rules and regulations
15	applicable to mapping. <sup>20</sup> He was unaware of any actions by Developer Defendants that were
16	in violation of the Nevada Revised Statutes or the Uniform Development Code. <sup>21</sup> He further
17	confirmed: <sup>22</sup>
18	Q. Do you have any information whatsoever to suggest or support
19 20	the allegations by these plaintiffs that the City of Las Vegas has been complicit with the other codefendants, the developers here, my clients, with regard an attempt to evade any laws of mapping whatsoever?
21	MR. BICE: Objections to form.
22	THE WITNESS: No
23	Mr. Riekki confirmed the lawfulness of the parcel map at page 20 of his deposition: <sup>23</sup>
24	
25	<sup>17</sup> Exhibit "I," Excerpts from Deposition of Tom Perrigo at p. 422/ln 12-18
26	<ul> <li><sup>19</sup> Excerpts from Deposition of Tom Perrigo at p. 423/ln. 10-13.</li> <li><sup>19</sup> See Excerpts from Deposition Transcript of Alan Riekki of May 23, 2017, attached as Exhibit "J," at p.</li> </ul>
27	13/ln, 6-14/ln 13). <sup>20</sup> Exhibit "J," Excerpts from Deposition of Alan Riekki at p. 46/ln, 17-p. 47/ln, 7.
28	<ul> <li><sup>21</sup> Exhibit "J" Excerpts from Deposition of Alan Riekki at p. 48/in. 22-25.</li> <li><sup>22</sup> Exhibit "J," Excerpts from Deposition of Alan Riekki at p. 49/in. 16-23.</li> <li><sup>23</sup> Exhibit "J," Excerpts from Deposition of Alan Riekki at p. 20/in. 5-17.</li> </ul>

den an alla.

ROR024052

# 25484

Q. N	low, as you	read the	plaintiff's	amended	complaint,	they
complain, as I r	read the comp	laint as we	ll as you, ti	hat you th	at the recor	ding,
or that the appi	roval of Exhib	it Numbe <mark>r</mark> 2	2, the parce	el map, that	was record	ed in
or about June 1	18th, 2015, wa	is " <mark>unl</mark> awful	l." So know	ing what it v	vas before, <sup>-</sup>	three
parcels, and th	en having it r	e having	been divid	led into fou	ir parcels, w	hy is
that not unlawf						

MR. BICE: Objection. Form.

á

б

Q

THE WITNESS: I believe it follows the provided-for statute for mergers and resubdivisions.

Indeed, he confirmed it was proper, citing NRS 278.4925 as allowing owners of adjoining properties to merge and resubdivide their parcels with a Parcel Map.<sup>24</sup> In this particular case, he testified, because all of the parcels were owned by the same entity, **"it is perfectly legal** to apply for a map to merge all of those parcels into one parcel and to re—resubdivide them, which is exactly what happened.<sup>25</sup> Mr. Riekki testified that the "choice of parcel map has to do with the number of resultant lots that you're going to end up with. It has nothing to do with the character of the lots that you start with.<sup>26</sup>

Mr. Riekki confirmed the correctness of Mr. Rankin's testimony that approximately nineteen (19) different departments and agencies at the City of Las Vegas and outside parties review each map, and testified that, in fact, at least two copies go outside the City to the Health Department and the Department of Water Resources.<sup>27</sup> Within the City Departments, copies go to Planning Department, Traffic Planning, Traffic Engineering, Development Coordination, Fire Department, Right-of-Way Section, amongst a "long list" of many others.<sup>28</sup> Mr. Riekki further testified that the resulting lots created when the Developer Defendants' Parcel Maps were approved:<sup>829</sup>

A. In this particular case, because the resultant lots are so large, they certainly were not ready for development.

<sup>24</sup> Exhibit "J," Excerpts from Deposition of Alan Riekki at p. 20/ln. 23-p. 21/ln. 4.
 <sup>25</sup> Exhibit "J," Excerpts from Deposition of Alan Riekki at p. 22/ln. 15-21.
 <sup>26</sup> Exhibit "J," Excerpts from Deposition of Alan Riekki at p. 43/ln. 15-18.
 <sup>27</sup> Exhibit "J," Excerpts from Deposition of Alan Riekki at p. 25/ln. 9-23.
 <sup>28</sup> Exhibit "J," Excerpts from Deposition of Alan Riekki at p. 26/ln. 6-16.
 <sup>29</sup> Exhibit "J," Excerpts from Deposition of Alan Riekki at p. 39/ln. 15-22.

ROR024053

Q. And to develop like a subdivision requirement, it would require using a tentative map and then ultimately moving to a final map; is that right?

#### A. That's correct.

Unless Developer Defendants "wanted to build eight 50, 60-, 70-, 80-, 90-acre home sites," they would have to, at some point, use a Tentative Map and Final Map process to ultimately build out their property.<sup>30</sup> Mr. Riekki also confirmed that when Developer Defendants used the Parcel Map process, they were simply dividing land "internal to the property owner's property,"<sup>31</sup> and that it is a common and regular practice, even after final maps:

"I have myself mapped final map lots into parcel map lots. I've divided a single lot in a subdivision into multiple lots. I've taken three lots in a subdivision and merged them into one lot with a merger and resubdivision. I can think of numerous cases where that's been done. And I have never found anything in the code that would give me any pause about doing so."<sup>32</sup>

The use of a parcel map by Fore Stars, Ltd., Seventy Acres, LLC and 180 Land Co. LLC to redraw boundary lines within their respective property and to assign APN numbers to the parcels, and the City of Las Vegas' approval of the same, was wholly legal and proper, and this Motion should be granted.

#### III. LEGAL ANALYSIS

#### A. LEGAL STANDARD FOR SUMMARY JUDGMENT

NRCP 56(c) sets forth the standard for granting summary judgment: The court must enter summary judgment where "there is no issue of genuine material fact and ... the moving party is entitled to judgment as a matter of law." *Fire Ins. Exch. v. Cornell*, 120 Nev. 303, 90 P.3d 978, 979 (2004). The movant has the burden to demonstrate that there is no genuine issue of any material fact to be determined. NRCP 56 (c). The moving party must specifically identify and cite to the parts of the record that indicate the absence of a genuine issue of

<sup>39</sup> Exhibit "J," Excerpts from Deposition of Alan Riekki at p. 242/ln. 16-21.
 <sup>31</sup> Exhibit "J," Excerpts from Deposition of Alan Riekki at p. 40/ln. 14-18.
 <sup>32</sup> Exhibit "J," Excerpts from Deposition of Alan Riekki at p. 43/ln 19-44/ln1...

ROR024054

#### 

material fact. Celotex Corp. v. Catrett, 477 U.S. 317, 323, 106 S.Ct. 2548, 91 L.Ed. 2d 265 (1986).

The Nevada Supreme Court has made it clear that "when a motion for summary judgment is made and supported as required by NRCP 56, the non-moving party may not rest upon general allegations and conclusions, but must, by affidavit or otherwise, set forth specific facts demonstrating the existence of a genuine factual issue." *Wood v. Safeway*, Inc., 121 Nev. 724, 731, 121 P.3d 1026,1030 (2005). A factual dispute is genuine when the evidence is such that a rational trier of fact could return a verdict for the non-moving party. *Id*, at 731, 1031. The court stated, a non-moving party "is not entitled to build a case on the gossamer threads of whimsy, speculation, and conjecture." *Id*. at 732, 1031.

#### **B.** THERE IS NO GENUINE ISSUE OF MATERIAL FACT.

The sole basis for Plaintiffs' Amended Complaint is the recordation of a Parcel Map by Developer Defendants on June 18, 2015 (the "June 2015 Parcel Map"). *Amended Complaint* ¶ 29. Developer Defendants owned only four (4) parcels when they first began the parcel map process in the Spring of 2015. The parcel map in question that the Plaintiffs wrongly characterize as being "unlawful" simply merged three (3) of those lots together, and re-divided them into four (4) new lots. This is undisputed. See June 2015 Parcel Map, *attached hereto as Exhibit "E", at Sheet 3 of 11; Amended Complaint* ¶29. The re-drawing of lot boundaries was simply an internal matter within the Defendants' property, preparatory to financing and/or transferring certain chunks of land.

It is undisputed that the map that is the subject of Plaintiffs' claims was in fact a "parcel map." Defendants and co-defendant City of Las Vegas, fully complied with Nevada Revised Statues ("NRS") Chapter 278 — Planning and Zoning and Title 19 of the Unified Development Code of the City of Las Vegas ("LVMC") governing the legal requirements for preparation, approval, and recordation of a valid parcel map. Indeed, even the City of Las

ROR024055

Vegas website provides that a parcel map "may be used to create four or fewer lots for purposes of sale, transfer or development. No [Tentative Map] is required."; "Only a [Tentative Map] application will require a public hearing." and "[Parcel Maps] are reviewed administratively."<sup>33</sup>

à

1

2

3

4

5

There is no debate about whether a parcel map was recorded instead of a tentative 6 map, and there is no dispute the process was followed on more than one occasion. 7 8 Developer Defendants Ltd. recorded a parcel map on June 18, 2015. Seventy Acres 9 recorded two parcel maps: one on November 30, 2015 and another four months later on 10 March 15, 2016. 180 Land Co. recorded one parcel map on January 24, 2017. Of the four 11 parcel maps listed above, only one is made the subject of the Amended Complaint 12 filed by Plaintiffs herein---the June 18, 2015 parcel map. See Amended Complaint, ¶ 36-13 43, 64-74. Despite the fact that the Amended Complaint was filed on October 10, 2016-14 long after the parcel maps filed November 30, 2015 and March 15, 2016-the Amended 15 16 Complaint makes no mention of them.

17 The only question is whether a tentative map or a parcel map was "required" to be 18 filed when Developer Defendants were establishing new boundaries of their lots within the 19 property they owned, without developing the same. Indeed, when portions of the land were 20 finally submitted for consideration for development in the form a statutorily defined 21 "subdivision" (see NRS 278.320(1)(a)), it is undisputed that Developer Defendants did file for 22 a tentative map, and followed all the statutory process and notification requirements relating 23 24 to the same. Neither Developer Defendants, nor the City, are doing this for the first time. 25 Both entities are experience in the area of land division and land development and 26 27

28 <sup>33</sup> See City of Las Vegas Mapping Information, attached hereto as Exhibit "K" at 13.1 at FAQ 3 and 4 (emphasis added). 11

ROR024056

25488

I	
1	understand the distinct procedural requirements of each the parcel map and tentative map
2	process as required under the law.
3	On February 2, 2017, this Court denied Developer Defendant's Motion to Dismiss the
4	first cause of action in Plaintiffs' Amended Complaint on the basis that "Plaintiffs appear to
5	have stated a claim on whether Nevada law allows successive maps." <u>Developer</u>
6 7	Defendants note that the issue or allegation of "successive maps" appears nowhere
8	within Plaintiff's First Amended Complaint, but rather was a new tale spun in Plaintiff's
9	Opposition to the Defendants' Motion to Dismiss. This Court dismissed, with prejudice,
10	Plaintiffs' second cause of action entirely which related to NRS 278A not applying to the facts
11	of this case.
12	
13	Plaintiffs first cause of action is for "breach of NRS 278 & LVMC §19.16.040." But
14	Plaintiffs have not asserted, and cannot assert, any facts from this case that show a breach
15	of this statute and ordinance. A review of the plain language of these provisions shows that
16	the Plaintiffs' first cause of action is based upon a misunderstanding, or evan an intentional
17	misconstruction, of the requirements of NRS Chapter 278 & LVMC §19.16.040 as neither of
18	them impose a requirement that a tentative map be submitted where the proposed division
19	of land involves a parcel or contiguous parcels being divided into four or less parcels with
20 21	new boundaries. The facts alleged by the Plaintiffs which relate to only four parcels cannot
21	give rise to the claim asserted in the Amended Complaint.
23	C. JUDGMENT SHOULD BE ENTERED AS A MATTER OF LAW BECAUSE UNDER
24	THE LAW, THE PROPER PROCEDURE FOR RECORDING THE DIVISION OF LAND INTO FOUR OR FEWER PARCELS IS WITH A PARCEL MAP, NOT A
25	TENTATIVE MAP.
26	Since there is no dispute regarding the facts surrounding the creation and use of the
27	parcel map, the Court must turn to the law and determine whether, under the law, with the
28	division of land at issue, what kind of "map" were Defendants required to file.
	. 12

, Side

 $\overline{\mathcal{M}}^{(1)}(\mathcal{M})$ 

1

ROR024057

25489

A Parcel Map is a map that divides a parcel into **four or fewer new lots**. See NRS 278.017. It can be used to divide a single parcel, or a landowner who owns several contiguous parcels may simultaneously merge the parcels and re-divide them as appropriate, which typically would have, after the division, different boundary lines. See NRS 278.4295. The division would be by parcel map if the resultant number of lots is four (4) or fewer, or by a tentative map/final map process if the resultant number of lots on the map is **five (5) or more** lots. See NRS 278.4611 NRS 278.320. The "resultant" number of lots is specific to each individual map that is filed, and is what dictates the appropriate type of "map" to use to divide the land, and the use of Parcel Maps to do so is quite common. *Id.*<sup>34</sup>

ŧ

 In the City of Las Vegas, in addition to the Nevada State Statutes, the Parcel Map is governed by the Uniform Development Code ("UDC") 19.16.040. The final approval of a Parcel Map is exclusively the decision of the City of Las Vegas, after input from the various departments and agencies as outlined above. The process to have a Parcel Map approved requires the applicant to submit more than a dozen sets of the proposed parcel map which are routed to the various divisions or departments within the City of Las Vegas and/or other governmental agencies for review and approval. In short, there more than a dozen—and according to Mr. Rankin, **approximately nineteen (19)** sets of eyes, and nineteen required approvals, which must be obtained, before a Parcel Map will be formally approved by the City of Las Vegas and released for recordation.

As a matter of general usage, Parcel Maps are commonly used for boundary line adjustments in larger chunks of ground, as opposed to smaller lots for residential or commercial development. As set forth above, Parcel Maps are limited to an owner parceling, or processing, four lots or fewer and, after division, having created four lots or fewer, with

<sup>34</sup> See, also, Excerpt from Riekki Deposition, Exhibit "J," at p. 43/in 15-24, 

ROR024058

presumably new boundary lines. They are also used when a portion of a parcel needs to be "carved out" for some purpose, such as financing or to apply for new zoning or other change to a portion of an area of land. The approval process for a developer using a Parcel Map is an administrative one where the approval is ultimately given by the City of Las Vegas Planning Department after approximately nineteen different City sections, divisions and departments and other government agencies reviewing for completeness, compliance, and approve the Parcel Map.

Ş

The Plaintiffs complain that the City of Las Vegas should not have approved Developers' Parcel Map because a Tentative Map should have been used instead. Tentative maps, which are a precursor to a Subdivision Map of five (5) or more lots, purposefully require a huge amount of additional detail and cost, including depicting lot sizes, lot elevations, grades, utility connections and the like. *NRS 278*.

Citing NRS 278.349, NRS 278.4925 and UDC 19.16.070, Plaintiffs further argued, as part of their overall scheme to defeat or delay the overall development of Developer Defendants' property that the Tentative Map process requires "public action" by the City Planning Commission or the City Council and was unlawfully recorded. See Amended Complaint ¶ 71-72. It should be noted, however, that neither NRS 278.4925 nor UDC 19.16.070 make mention of any sort of public action requirement by the Planning Commission as alleged by Plaintiffs. NRS 278.349 requires that the Planning Commission "take final action ... by an affirmative vote of a majority of all the members" to approve or disapprove a <u>tentative map</u>." Again, Plaintiffs' goal is to delay Developers' development of their property. Plaintiffs' mischief is not a credit to them, and their refusal to acknowledge the frivolousness of their position, despite the statutes being clear and unambiguous, is further evidence before this Court of Plaintiffs' unclean hands.

ROR024059

Separate and apart from the above, the Developer Defendants' use of the Parcel Map was entirely lawful and proper and consistent with Nevada State Statute and the City of Las Vegas Uniform Development Code. The map was lawful, not unlawful. But, in addition, it is undisputed under the facts of this case that the lots that were divided or merged and redivided, as expressly permitted by NRS 278.461 and NRS 278.4295. Furthermore, all parties agree, the four (4) new lots were lots that could not be developed into residential housing without further mapping (including use of Tentative Maps) and/or Site Development Review (hereinafter "SDR") which would result in public notice and public hearing regarding any development plans. Clearly, Plaintiffs' cannot show prejudice by Developer Defendants preparation and recordation of a Parcel Map. Under the facts of this case, it is undisputed that there is no prohibition or any law or ordinance that requires the Defendants to use a Tentative Map for the large lot division that the Defendants undertook to meet their refinancing needs. It is undisputed under the facts of this case that parcel map division, merger, and re-division of lots is expressly permitted by NRS 278.461 and NRS 278.4295.

1

2

3

4

5

6

7

8 9

10

11

12

13

14

15 16

17

18

19

20

21

22

23 24

25

27

So, to this point, it is simply an issue of law, and not fact, that this Court should decide. The Court should find that the City of Las Vegas' process of multi-departmental review and decision in approving the Parcel Map for recordation was entirely proper and was not an arbitrary or capricious, nor improper, decision. Rather, it was entirely consistent with state statute and local ordinance. The Court, in making its determination, would be granting summary judgment in favor of Developer Defendants and would also be effectively granting summary judgment in favor of Defendant City of Las Vegas since the Plaintiffs' allegations are that the City of Las Vegas' actions to approve this Parcel Map were unlawful, wherein 26 Plaintiffs claim that a Tentative Map was required to be used, even though the law provides no such requirement when the map involves four lots or less. 28

15

ROR024060

25492

1	As noted in the introduction above, as it relates to the Developer Defendants, even
2	were this Court to be uncertain as to the applicability of a Parcel Map, versus Tentative Map,
3	which essentially is challenging the City of Las Vegas' processes and decision making, it is
4	clear, by the evidence that has been adduced to this time, that there is absolutely no evidence
6	cited by the Plaintiffs which would allow any reasonable inference to be drawn that: 1) the
7	approval of the Parcel Map was in error; and 2) that, as it relates to the Developer
8	Defendants, that they were "complicit" in the City's approval of an allegedly "unlawful" map.
9	In other words, there is no evidence that Developer Defendants did anything other
10	than comply with the City of Las Vegas procedural requirements in submitting the
11	Parcel Map and seeking approval from the City of Las Vegas to support any reasonable
12 13	inference of "complicity" or "circumvention." As such, as a matter of law, the Parcel Map
14	approved by the City of Las Vegas was entirely proper and consistent and directly followed
15	the law. In addition, Developer Defendants were frivolously named in this lawsuit because
16	there is no evidence, contrary to Plaintiffs' allegations, that would create a genuine issue of
17	fact that Developer Defendants acted in any way improperly. Defendants submit that the
18	evidence points to Developer Defendants acting in good faith and in accordance with law.
19 20	The viability of Plaintiffs' first cause of action turns on the meaning of NRS 278.4925,
21	which provides:
22	(1) An owner or governing body that owns two or more contiguous parcels may merge and resubdivide the land into new parcels or lots without reverting the
23	preexisting parcels to acreage pursuant to NRS 278.490. <sup>35</sup>
24	(2) Parcels merged without reversion to acreage pursuant to this section must be resubdivided and recorded on a final map, <u>parcel map</u> or map of division into large parcels, an energy reference in a second map. (200) for
25	into large parcels, <u>as appropriate</u> , in accordance with NRS 278.320 to
26	<sup>35</sup> This ability to mergo and resubdivide without reverting to acreage is echoed by UDC 19.16.070(C), which
27 28	states "In accordance with NRS 278.4925, the owner of two or more contiguous parcels may merge and resubdivide the land into new parcels or lots without reventing the preexisting parcels to acreage pursuant to NRS 278.490." Note that the term "resubdivide" as set forth in UDC 19.16.070(C) does not mean "subdivision" as that term is used and defined in NRS 278.320.
	16
	1

- # .6 0

ROR024061

## 

278.4725, inclusive, and any applicable local ordinances. The recording of the 1 resubdivided parcels or lots on a final map, parcel map or map of division into large parcels, as appropriate, constitutes the merging of the preexisting parcels into a single parcel and the simultaneous resubdivision of that single parcel into parcels or lots of a size and description set forth in the final map, 2 3 parcel map or map of division into large parcels, as appropriate. (Emphasis 4 added.) Mr. Riekki explained that prior to the enactment of this subsection, a developer had to take 5 two separate steps to merge divided land, reverting it to acreage, and then divide it anew, 6 using a Parcel Map if it was creating four (4) or fewer lots on that map, and a Tentative 7 Map/Final Map process if he wanted to create five (5) or more lots on a single map. Now, as 8 9 can be seen, the first part of this statute permits the owner of contiguous lots to merge such lots, and re-divide them, without requiring the lots to be reverted to acreage. NRS 10 278.4925(1). There is no dispute among the parties as to the meaning of subparagraph (1). 11 Instead, the dispute centers on subparagraph (2), which requires that the map of the new 12 division be recorded on one of three types of maps: a "final map," a "parcel map," or "map of 13 large division into large parcels." NRS 278.4925(2). Which of these three types of maps 14 should be recorded to effect the "merger and re-division" depends on which type of map is 15 "appropriate," in accordance with NRS 278.320 to 278.4725, inclusive, and any applicable 16 local ordinances." Id. The statutes cited within subparagraph (2) are the statutes that set 17 forth the procedures governing land division. Accordingly, in order to understand which type 18 of map is "appropriate," those statutes must be examined. 19 The Court need only look at the structure of NRS 278 to see that it is broken up by 20 headers, each of which are followed by the applicable sections of the statute. NRS 278.320-21278.329 has the title "Subdivision of Land: General Provisions,"<sup>36</sup> These statutes set 22forth the general provisions governing the division of land. The most significant of these 23 24 statutes is the following:

"Subdivision" means any land, vacant or improved, which is divided or proposed to be divided into *five or more* lots, parcels, sites, units or plots, for the purpose of any transfer or development, or any proposed transfer or development, unless exempted by one of the following provisions. *NRS* 278.320.

<sup>36</sup> See Excerpts from NRS 278, attached hereto as Exhibit "L."

25

26 27

28

ROR024062

Thus, as used in NRS 278.320-278-4725, a "subdivision" as used in the subsequent statutes only involves a division into five or more parcels. As a matter of law, Developer Defendants' division of land underlying this action did not result in a "subdivision" because only *four lots* resulted, not five (5) or more.

Another statute within the general provisions requires local governments to enact ordinances consistent with, *inter alia*, the state's mapping requirements. NRS 278.326.

The final statute contained within these general provisions that is relevant to this Motion is the following:

Motion is the following:

à

1

2

3

4 5

6

7

8

9

10

11

12 13 Approval of any map pursuant to the provisions of NRS 278.010 to 278.630, inclusive, <u>does not in itself prohibit the further division of the lots, parcels, sites, units or plots described</u>, but any such further division shall conform to the applicable provisions of those sections. *NRS 278.327.* (Emphasis added.)

This statute makes clear that approval of specific divisions of land in the past does not preclude future division of the same land. This is because, as noted above, the re-parceling of land of four lots or less is an internal matter within the Developer Defendants' property and does not affect nearby landowners.

18 NRS 278.330-278.353 has the title "Subdivision of Land: Tentative Maps," and 19 they set forth the procedures related to "tentative maps," including provisions relating to the 20 agencies that must be provided with copies of a tentative map, and the actions that must be 21 taken for approval of a tentative map. These statutes are relevant to this Motion only because 22 Plaintiffs erroneously contend that the tentative map procedure should have been followed 23 24 here. Simply stated, the issue between the Plaintiffs and the City is that the City has long 25 ago determined that a parcel is lawful and proper when dividing a parcel, or merging and 26 dividing contiguous parcels by a single owner, into four (4) or less lots, see Exhibit E, 27 compared to Plaintiffs knowingly mistaken position set forth within its Amended Complaint at 28

18

ROR024063

25495

	• • • • • • •
1	
	¶1 that "tentative map procedures must be followed. As a matter of law the Plaintiffs a
	wrong. Indeed, NRS 278.330 reveals the error of this contention:
	1. The initial action in connection with the making of any <i>subdivision</i>
	is the preparation of a tentative map.
	NRS 278.330(1). 37 (Emphasis added.)
	As can be plainly seen, a "tentative map" is part of the process used to create a "subdivisio
	which was defined in the previous sections as a land division resulting in five or more lot
	No tentative map process would apply to a division that would result in <i>four lots or less</i> .
	NRS 278.360-278.460 has the title "Subdivision of Land: Final Maps," which
	simply, the follow-up and final process in the tentative map process, and thus, also relates
	"subdivisions," i.e., divisions into five or more lots. NRS 278.360. The timing for final map
	is keyed to the tentative map process. Id. A final map also requires professional surveyin
	placement of monuments for boundaries; certifications by multiple agencies; plans f
	installation of water meters; and approval of the local authorities all requirements indication
	of the concerns of subdivisions. NRS 278.371-278.390.
	NRS 278.461-278.469 has the title "Parcel Maps" and this wholly separate section
	from "subdivisions" governs the procedures related to parcel maps, which is what was file
	in this case. As outlined in the very first section of the "Parcel Maps" header, the use of the
	parcel map was mandated and the City of Las Vegas' approval of Developer Defendant
	parcel map was correct. NRS 278.461provides:
	<ol> <li>Except as otherwise provided in this section, a person who proposes to divide any land for transfer or development into <i>four</i> <i>lots or less</i> <u>shall</u>:</li> </ol>
	(a) <u>Prepare a parcel map</u> and file the number of copies, as
	required by local ordinance, of the parcel map with the planning commission or its designated representative or, if there is no planning commission, with the clerk of the governing body; and
	<sup>37</sup> The corresponding ordinance for the City of Las Vegas is set forth in Section LVMC Section 19.16.04 ("Tentative Map Ordinance"). See LVMC § 19.16.050, which includes a flow chart of the Typical Review Proce for creation of a Tentative Map, attached hereto as Exhibit "M".
	19

 $\left( \right)$ 

ROR024064

## 25496

1	(b) Pay a filing fee in an amount determined by the governing
2	body, unless those requirements are waived or the provisions of NRS 279 471 to 279 4725 inclusive cambo The more must be
3	278.471 to 278.4725, inclusive, apply. The map must be accompanied by a written statement signed by the treasurer of the county in which the land to be divided is located indicating that all
4	property faxes on the land for the fiscal year have been paid, and by the affidavit of the person who proposes to divide the
5	land stating that the person will make provision for the payment of the tax imposed by chapter 375 of NRS and for
6 7	compliance with the disclosure and recording requirements of subsection 5 of NRS 598.0923, if applicable, by the person who proposes to divide the land or any successor in interest. <sup>38</sup>
8	NRS 278.461(emphasis added). <sup>39</sup>
9	As can be seen, when a person proposes to divide land into four lots, he shall prepare and
10	file a parcel map. That is exactly what was done by each of the Developer Defendants. The
11	remaining provisions in this range of cited statutes refer to procedures specific to parcel
12	maps, including approval by the local government authority. The only other provision
13	relevant here is NRS 278.464(7), which provides that any person aggrieved by a decision of
14	the local authority may appeal the decision.
15	NRS 278.471-278.4725 has the title "Division of Land Into Large Parcels," and
16 17	these sections govern the procedures for division into lots that are at least 1/16 <sup>th</sup> of a section
18	as described by the government land office survey, or at least 40 acres in area. NRS
19	278.471. A local governing body can also make these statutory provisions applicable to lots
20	that are at least 1/64 <sup>th</sup> of a section, or ten acres in area. <i>Id</i> .
21	The above review of the range of statutes cited in NRS 278.4925 fully explains the
22	requirements of that statute. The "appropriate" map to be used to effect the merger and re-
23	
24	division depends on the number of lots that result from the division. If the re-division yields
25	
26	<sup>33</sup> The subsequent subparagraphs of NRS 278.461 include requirements or exemptions that are not applicable
27 28	<sup>39</sup> The corresponding ordinance for the City of Las Vegas is set forth in UDC Section 19.16.040 ("Parcel Map Ordinance"). Exhibit "N." The Ordinance includes a flow chart of the Typical Review Process for creation of a Parcel Map. <i>Id</i> . 20
	20

 $\sim$ .

2 2

,

alteria das efficiencias

and the second of the

State of the second second

1

ROR024065

*five or more lots*, then a final map, which would first require a tentative map, would be "appropriate." But <u>when the yield is four or fewer lots, a parcel map is required.</u> Even if more than one type of map can be deemed "appropriate" in this case, the fact remains that the parcel map was certainly not "unlawful."

1.2

3

4

5

6

7

8 9

10

11

12

13

14

15

16 17

18

19

20

21

22

23

24

25

26 27 28 From this analysis, it is clear that Plaintiffs' contention that the tentative map process should have been followed here, even though there is no dispute that the merger and redivision resulted in only four lots, is simply wrong. Indeed, pursuant to NRS 278.461, when the resulting division will leave four lots, the owner "shall" prepare and file a parcel map. When interpreting statutes, "[t]he word "shall" is generally regarded as mandatory." *Markowitz v. Saxon Special Servicing*, 129 Nev. Adv. Op. 69, 310 P.3d 569, 572 (2013). Thus, it is apparent that here, *only* a "parcel map" *could* be "appropriate."

Because the Plaintiffs' first cause of action is premised on the *erroneous* notion that the tentative map procedures must be followed, as a matter of law, judgment should be entered for Defendants, and this Court should reach the same conclusion as Judge Douglas E. Smith, *Peccole, et al, v. Peccole, et al*, Case No. A-16-739654-C (2017), which was that "The City Planning Director properly followed the procedure for approval of a parcel map rather than a tentative map."<sup>40</sup>

D. PLAINTIFFS ARE STILL REQUIRED TO EXHAUST THEIR ADMINISTRATIVE REMEDIES, AND HAVE FAILED TO DO SO.

Plaintiffs' First Amended Complaint seeks to bypass the normal administrative process to create rules that do not exist to contrive approvals not required.

Plaintiffs argued that they were not required to exhaust their administrative remedies because no notice was required to be provided to them in the Parcel Map process. The very

21

40 See Order Granting CLV Motion to Dismiss, attached as Exhibit "O" at ¶ 18.

ROR024066

## 25498

fact that notice was <u>not</u> required to be provide to adjacent landowners is further evidence that a Parcel Map, which redraws boundary lines within an applicant's own property, and does not "add land to" or "take away land from" does not "aggrieve" adjacent landowners, does not, by itself, affect them. Indeed, the single "parcel map" complained of in the Amended Complaint was filed <u>two (2) years ago</u> in June, 2015, and had absolutely no effect or prejudice upon the Plaintiffs.

à

What could, potentially, affect some of them is the proposed zoning changes, General Plan Amendments, and other development proposals that have been made by different entities for potions of the land. But these proposals have all been discussed in weekly meetings among the Plaintiffs, dozens of meetings between Plaintiffs and representatives of Developer Defendants, between August, 2015 and the present, and nearly two (2) years' of public hearings before the Las Vegas Planning Commission and City Council, and when approval was finally obtained on one (1) project, Plaintiffs filed a "Petition for Judicial Review," which currently pends before Judge Crockett. They exercised the administrative remedies they know are available under *NRS 278.3195* and *LVMC 19.16.040(T)*. Further, it is undisputed that Plaintiffs had actual knowledge of the recording of the Parcel Map of June 18, 2015, certainly by the time they filed their Complaint in December, 2015, if not earlier.

It is established law that the failure to exhaust all administrative remedies precludes judicial review. *Allstate Ins. Co. v. Thorpe*, 123 Nev. 565, 571, 170 P.3d 989, 993 (2007); *City of Henderson v. Kilgore*, 122 Nev., 331, 336 n. 10, 131 P.3d 11, 15 n. 10 (2006); *Kay v. Nunez*, 122 Nev. 1100, 1104, 146 P.3d 801, 805 (2006). The failure to exhaust administrative remedies pursuant to NRS 278.3195(4) **absolutely precludes** any subsequent court action. *Mesagato HOA v. City of Fernley*, 124 Nev. 1092, 1100–01, 194 P.3d 1248, 1254 (2008). Until Plaintiffs pursue these administrative avenues of review, they cannot be considered an "aggrieved person" under NRS 278.3195(1) and the local Ordinances in question. *See City* 22

ROR024067

of North Las Vegas v. Eighth Judicial District Court, 122 Nev. 1197, 147 P.3d 1109 (2006). Here, we likewise have a situation where neighboring property owners such as Plaintiff have no standing because they have not availed themselves of the administrative review process and cannot show how they are aggreved by a parcel map approval on land they do not have any interest in.

Plaintiffs want this Court to ignore the law, ignore the discretion of the government 7 8 body charged with making those decisions, and ignore the administrative process to force 9 Developer Defendants to "start all over." The only reason for Plaintiffs to maintain such an unreasonable position is to cause delay in development, and financial and political harm to Defendants.

#### IV. CONCLUSION

1

 $\mathbf{2}$ 

3

4

5

6

10

11

12

13

20

21

22

23

26 27 28

ų,

Developer Defendants followed the applicable statutory procedure for obtaining 14 approval and recording the required Parcel Map, as others have done before them for years. 15 16 City of Las Vegas City Surveyor Alan Riekki testified that there are in excess of 13,000 parcel 17 maps on file with the County of Clark<sup>41</sup> and there have been multiple parcel maps filed within 18 Peccole Ranch and Peccole West themselvesi42

19 The Plaintiffs have simply ignored the plain language of the statute they claim to be enforcing, in an effort to fashion a claim and to delay development and approval of Developer Defendants' property. Plaintiffs should not be allowed to proceed with delay tactics and gamesmanship. Their actions have irreparably harmed Developer Defendants and have 24 caused them huge financial damages, which continue to accrue every day this lawsuit 25 remains open.

\*1 Exhibit "J,".Riekki Deposition Excerpt, at page 33. 42 See, sample list of parcel map filings, Exhibit "P."

ROR024068

25500

1	For the reasons stated above, Defendants Fore Stars, Ltd., 180 Land Co., LLC ar
2	Seventy Acres, LLC respectfully request this Court grant their Motion and grant Summa
3	
4	Judgment in their favor on Plaintiffs' remaining cause of action.
5	DATED this $\underline{\lambda}^{2}$ day of June, 2017.
6	JIMMERSON LAW FIRM, P.C.
7	27 g
8	James-d', #mm@fson, Esq. Email: ks@jimmersonlawfirm.com
9	Nevada State Bar No. 000264 JIMMERSON LAW FIRM, P.C.
10	415 South 6th Street, Suite 100 Las Vegas, Nevada 89101
11	Telephone: (702) 388-7171 Facsimile: (702) 380-6422
12	Attomeys for Fore Stars, Ltd., 180 Land Co., LLC
13	and Seventy Acres, LLC
14	
15	
16	
17	
18 19	
20	
21	
22	
23	
24	
25	
26	
27	
28	
	. 24

- 44

Ć

.



1 CERTIFICATE OF SERVICE 2 Pursuant to Nev. R. Civ. P. 5(b)(2)(D) and E.D.C.R. 8.05, I certify that on this 3 day of June, 2017, I caused a true and correct copy of the foregoing Defendants Fore Stars, 4 Ltd., 180 Land Co., LLC and Seventy Acres, LLC's Motion for Summary Judgment On 5 Issue Of Alleged "Unlawfulness" Of Parcel Map to be filed and e-served via the Court's 6 Wiznet E-Filing system on the parties listed below. The date and time of the electronic proof 7 of service is in place of the date and place of deposit in the mail. 8 Todd L. Bice, Esq. 9 Dustun H. Holmes, Esq. Pisanelli Bice, PLLC 10 400 South 7th Street, Suite 300 Las Vegas, Nevada 89101 11 Attomeys for Plaintiffs 12 Bradford R. Jerbic, Esq. 13 Phil Byrnes, Esq. Jeffry M. Dorocak, Esq. 14 495 South Main Street, Sixth Floor Las Vegas, Nevada 89101 15 Attorneys for the City of Las Vegas 21 16 17 /s/ AN EMPLOYEE OF THE JIMMERSON LAW FIRM, P.C. 18 19 20 21 22 23 24 25 26 27 2825

ROR024070

25502

# EXHIBITS TO DEFENDANTS FORE STARS, LTD., 180 LAND CO., LLC AND SEVENTY ACRES, LLC'S MOTION FOR SUMMARY JUDGMENT ON ISSUE OF ALLEGED "UNLAWFULNESS" OF PARCEL MAP(S)

Α. Declaration of Frank Pankratz

Β. Declaration of JJJ

F.

G.

H.

I.

J.

О.

Ρ.

,

of the second

ŝ,

C, Declaration/Expert Report of Paul Burn with CV

D. Visual Depiction-Acquisition Parcels

E. Fore Stars, Ltd.- June 18, 2015 Parcel Map

Visual Depiction of June 18, 2015 Parcel Map

Beneficiary Statement

Deposition Transcript Excerpts- Doug Rankin

Deposition Transcript Excerpts- Tom Perrigo

Deposition Transcript Excerpts- Alan Riekki

К. City of Las Vegas Mapping FAQ

Ł. Excerpts from NRS 278

М. LVMC 19.16.050- Tentative Map


N. LVMC 19.16.040- Parcel Map

Peccole et al v Fore Stars et al- Order Granting City of Las Vegas' Motion to Dismiss (10/19/16)

Sample List of Parcel Map Filings

ROR024071

25503



ROR024072

#### DECLARATION OF FRANK PANKRATZ

STATE OF NEVADA

1

2

3

4

5

6

7

8

9 10

11

12

13

14

15 16

17

18

19

20

21

22 23

24

U <sub>b</sub>

THE JIMMERSON LAW FJRM, P. ( 415 South Steet. Suite 100, Las Vegas, Newada 8910 Telesthone 7023 238-7171 - Faceline (7023) 338-71457

ą 1

> ) ss: COUNTY OF CLARK )

> > FRANK PANKRATZ, declares, alleges and states as follows:

٦

I am the President of EHB Companies, LLC, who manages the Defendants 1. Fore Stars, Ltd., 180 Land Co., LLC and Seventy Acres, LLC's in this matter. I have personal knowledge of all matters contained herein, and am competent to testify thereto, except for those matter stated on information and belief, and to those matters, I believe them to be true. I make this Declaration in support of Defendants Fore Stars, Ltd., 180 Land Co., LLC and Seventy Acres, LLC's Motion for Summary Judgment On Issue Of Alleged "Unlawfulness" Of Parcel Map(s).

That I have reviewed the factual assertions made in the introduction and 2. the Statement of Relevant Facts, and can attest that they are true of my own personal knowledge, except when stated upon information and belief, and as for those matters, I believe them to be true. I hereby incorporate such factual statements herein as if set forth in full.

З. At the time of the acquisition of the membership interests in Fore Stars, Ltd. on or around March 2, 2015, Four Stars, Ltd. owned four (4) parcels as detailed within the Statement of Relevant Facts. One parcel, a tiny piece of .22 acres, remains owned by Fore Stars, Ltd., but was never part of any subsequent parcel map since its acquisition.

ROR024073

4. That the Statement of Relevant Facts as it relates to the June 18, 2015 Parcel Map, which is the only Parcel Map of which Plaintiffs' complain in their Amended Complaint, is accurately described in the Statement of Relevant Facts.

5. I can further attest that the purpose for the Parcel Map was to carve out an approximately 70-acre parcel that was required by our bank to be pledged as collateral for refinancing our loan that was used to acquire this property in the first place.

6. The three (3) parcels became four (4) parcels after the approval by the City of Las Vegas of our Parcel Map, as described in paragraph 2 in the Statement of Relevant Facts, which is incorporated by reference as if fully stated herein.

7. The description of the process of submitting and getting approval of the Parcel Ma as set forth in the Motion is true and correct, and known by me personally, as I was responsible for working with our professionally engineering and land surveying company, GCW Engineering, and its Director, Paul Burn, and the City of Las Vegas Planning Department, and the City Land Surveyor, Mr. Alan Riekki. That is also true with regard to the other Parcel Maps submitted by companies managed by EHB Companies, LLC, after June, 2015, each of which were approved and released for recordation by the City of Las Vegas and its various departments and other governmental agencies as being legal and appropriate.

8. The parcel maps attached to the Motion are true and correct copies of those submitted to, and approved by, the City of Las Vegas and its 19 departments and/or agencies, and the the visual depictions of the parcel maps attached to the Motion are true and correct depictions of the lots that existed before and after the approval of each of the parcel maps.

THE JIMMERSON LAW FIRM, P.C. 415 South Street, Sulfle 100, Las Vegas, Neveda 88101 Telephone (702) 588-7177 - Faceskille (702) 397-1167

ROR024074

9. At no time did Developer Defendants submit parcel maps to "evade" state or city requirements or to avoid public hearing. We have had multiple public hearings on development plans, as well as multiple private meetings with the homeowners in the adjacent common interest community, including with some of the Plaintiffs. We have been transparent and have at all times followed the law and its requirements with respect to the filing of our maps.

THE JIMMERSON LAW FIRM, P.C. 415 South Skin Street, Sule 100, Lan Vegae, Newson 88101 Televioue: 7023, 388-7171 - Facsimile (702), 387-7167 10. The description in the Statement of Relevant Facts regarding the preparation of the maps is true and accurate to the best of my knowledge.

11. Fore Stars, Ltd. transferred three (3) parcels of the four (4) that were created by the initial Parcel Map in June, 2015, one parcel of 70.52 acres to "Seventy Acres, LLC" and the other two (2) to 180 Land Co., LLC.

12. In November, 2015, after several months of meetings with adjacent Queensridge homeowners regarding potential development of some or all of the land now owned by Fore Stars, Ltd., Seventy Acres, LLC and/or 180 Land Co, LLC, Seventy Acres recorded a parcel map to take its 70.52 acre parcel and divide it into two (2) lots, one of 17.49 acres, as described at paragraph 3 in the Statement of Relevant Facts. This parcel map was undertaken by a different company, Seventy Acres, LLC, a separate company from Fore Stars, Ltd, who had filed the original parcel map that was recorded in June, 2015. This land was parceilzed in order to allow the company to build what was originally contemplated to be 720 multi-family units on 17.49 acres, but which was ultimately recommended by the City Staff, and by the City Planning Commission, and approved by the City Council in or around February, 2017 for 435 multi-family units.

ROR024075

13. An application to develop land must pertain to a single parcel, and not merely a portion of a parcel, and thus boundary lines need to be created by a parcel map before a tentative map or a Site Development Review, or other document, can be filed to develop a portion of the land.

ŝ

÷.

THE JIMMERSON LAW FIRM, P.C. 415 South Street, Suffer 100, Las Vegas, Neveda 69701 Telestione (702) 385-7171 - Fassingle (702) 387-1157 14. As it relates to the new parcels that were created by the approved parcel maps, prior to proceeding for development, each of these parcels would require further mapping or action, i.e. tentative maps, Site Development Review plans (SDR), or the like. At the time those are submitted for consideration, public notice would be given. Indeed, that is exactly what occurred. There has been no "complicity," "collusion," "conspiracy," or "circumvention" by Fore Stars, Ltd., 180 Land Co, LLC or Seventy Acres, LLC.

15. The Court can take judicial notice that the City Council's approval of the 435 multi-family units on 17.49 acres only occurred with Seventy Acres, LLC having submitted a request for a General Plan amendment (GPA-62387) on the 17.49 acres, a Rezoning Application (ZON-62392) on the 17.49 acres and a Site Development Review (SDR-62393) which were publically noticed and set for hearing before the Planning Commission on November 15, 2015, January 12, 2016, March , 2016, April 12, 2016, May 10, 2016, July 5, 2016, July 12, 2016 and October 12, 2016, and approved in February, 2017 by the City Council of the City of Las Vegas. The continuances were largely a result of the City asking us to continue to meet and negotiate with the surrounding homeowners, which we did.

16. The developer's desire to begin its project on the 17.49 acres, and not the entire 250 acres, was initially rejected by the City of Las Vegas. The City of Las Vegas instead demanded Fore Stars, Ltd., Seventy Acres, LLC and 180 Land Co., LLC to come

ROR024076

forward jointly and make a proposal for a "global project" and development plan from these three (3) separate and distinct companies, for all of its separately owned property, before the City would approve the original develop plan for the 17.49 acres by Seventy Acres. Only in February, 2017, did the City relent and approve development on the 17.49 acres, but only for a substantially reduced density of 435 residential, multi-family units.

THE JIMMERSON LAW FIRM, P.C. 415 South Street Suile 100, Las Vegas, Nevada 58101 Telenhoue: (702) 398-7171 · Facadime (702) 397-1157 17. As the development plans changed to meet the requirements of the City and the requests of the homeowners in the adjacent common interest community known as Queensridge, the creation of two parcels from the 53.03 acre parcel was necessary because a portion was the subject of an application for multi-family zoning, and another portion was the subject of an application for single family zoning, and the City does not allow different zonings in the same parcel. Thus, PM 121-12 (referenced as Parcel Map 63468 by Doug Rankin) was filed on March 15, 2016 by Seventy Acres, LLC, which resulted in the above 3.b.'s 53.03 acre parcel becoming two parcels as outlined in paragraph 4 in the Statement of Relevant Facts.

18. When the various applications continued to meet stiff opposition at the multiple public hearings and meetings, 180 Land Co contemplated a development plan that was consistent with their existing zoning and generally compatible with the adjacent properties. PM-121-100 (referenced as Parcel Map 64285 by Doug Rankin) was recorded on January 24, 2017, by 180 Land Co., resulting in a 166.99 acre parcel becoming four parcels in preparation for future tentative maps, with the intention of initially seeking approval to build 61 lots on the 34.07 acre parcel, and to subsequently submit applications for tentative maps on the other three parcels. That application has been

ROR024077

recommended by City staff and by the Planning Commission, and pends before the Las Vegas City Council.

THE JIMMERSON LAW FIRM, P.C. 415 South Statis Street, Sulle 100, Las Vegas, Nevada 88101 Teleptione (702) 388-7171 Facelinile (702) 387-7167 19. I have been involved in development of real estate for many years. I am familiar with the City of Las Vegas' requirements for the preparation and filing of parcel maps, tentative maps, site development reviews, general plan amendments, development agreements and the like, and when each are necessary to be used. The allegations by the Plaintiffs are without merit because the Defendants' use of a parcel map on June 18, 2015 was not only correct and lawful, but was required by statute and by the City of Las Vegas. The City is the exclusive decision-maker in approving parcel maps, tentative/final maps, and reversionary maps.

20. I can also attest that an applicant submits more than a dozen copies of its parcel map with each application, which is reviewed by more than a dozen different City departments, positions, and/or governmental agencies, before being approved. As attested to in the depositions of Tom Perrigo, City Planning Department Director, Peter Lowenstein, City of Las Vegas Planning Manager, Alan Riekki, the City Surveyor for the City of Las Vegas, and Doug Rankin, a former Planning Manager in the City of Las Vegas Planning Department and witness for the Plaintiffs, to the best of my knowledge, each of these witnesses testified that the parcel map application submitted by Defendants was done in good faith, and most importantly, that it is the City of Las Vegas alone, and not the applicant, that solely makes the decision regarding approving the parcel map and releasing it for recordation with the Clark County Recorder's Office. The applicant has no control over the City's approval process, as both the process to be followed, the type of maps to be used, and the decision to approve or not approve

ROR024078

is left entirely to the City of Las Vegas. We simply follow the requirements within the code and statute, which dictate that when dividing a parcel into four or less lots, a parcel map shall be used.

.21 

THE JIMMERSON LAW FIRM, P.C 415 South Sixed, Sulte 100, Les Veges, Neveda 86101 Telephone (702) 388-7170 · Facefinile (702) 387-1187 21. It is noteworthy that the Plaintiff's witness, Doug Rankin, was an employee of the Planning Department at the time the June 18, 2015 Parcel Map application was filed and approved. He did not, to my knowledge, object to that parcel map application as being improper in any way. Mr. Rankin testified that he, himself, did not believe the City did anything to hurt the Plaintiffs or benefit the Defendants. Indeed, there is no evidence from the record that I have reviewed that Mr. Rankin ever objected, individually or on behalf of the City Planning Department, at the time the application was filed, as being improper or in contravention of Nevada law. In fact, Mr. Rankin was also the one who, at the September 2015 Planning Commission Meeting, which I attended, presented and proposed the amendment to the 2020 Master Plan which Plaintiffs complain of in their Amended Complaint.

22. The parcel map submitted by the respective individual landowner, whether it be Fore Stars originally, or Seventy Acres or 180 Land Co thereafter, have never engaged in "four by fouring " or "serial mapping," or acted in any manner with an intent to evade public notice requirements regarding its maps. Mr. Riekki, City Surveyor, testified in his deposition with respect to the parcel map(s) that there was no "complicity," or "conspiracy" or "collusion" or "circumvention," and, further, as a matter of law, the application and use of a parcel map was entirely lawful and proper. Tom Perrigo, Peter Lowenstein and Doug Rankin, likewise, denied there was any such complicity," or "conspiracy" or "collusion" or "circumvention." I also attest to the same.

ROR024079

## 

23. The presence of this lawsuit for these last 18 months—over one parcel map filed two (2) years ago-has caused irreparable harm and substantial financial damages to Fore Stars, Ltd., Seventy Acres, LLC and 180 Land Co, LLC, amongst others. We respectfully request that the Motion for Summary Judgment be granted. I declare under penalty of perfury under the law of the State of Nevada that the

8

FRANK PANKRATZ

foregoing is true and correct.

1

2 3

4

5

6

7 •8

9 10

11

12 13

ប់<sub>ខ្ល័</sub>

FIRM,

THE JINIMERSON LAVY 415 South Stati Steel, Sule 100, Lav Veg Teleptone 1703 308-777 - Fackful

ROR024080

25512



DECLARATION OF JAMES J. JIMMERSON, ESQ. 1 STATE OF NEVADA 2 ) ) ss: 3 COUNTY OF CLARK ) 4 JAMES J. JIMMERSON, ESQ., under penalty of perjury, does hereby declare: 5 I am an attorney duly licensed to practice law in the State of Nevada and am a 1. 6 Senior Shareholder of THE JIMMERSON LAW FIRM, P.C. I am counsel for Defendants Fore 7 Stars, Ltd., 180 Land Co., LLC and Seventy Acres, LLC. I have personal knowledge of all matters 8 contained herein, and am competent to testify thereto, except for those matter stated on information 9 10 and belief, and to those matters, I believe them to be true. I make this Declaration in support of THE JIMMERSON LAW FIRM, P.C. 415 South Skith Street, Suite 100, Las Vagas, Nevada 82701 Telephone, (702) 366-7171 - Facisimile (702) 397-7167 11 Defendants Fore Stars, Ltd., 180 Land Co., LLC and Seventy Acres, LLC's Motion for Summary 12 Judgment On Issue Of Alleged "Unlawfulness" Of Parcel Map(s) 13 That I have personally attended the depositions that are referenced within 2. 14 Defendants Fore Stars, Ltd., 180 Land Co., LLC and Seventy Acres, LLC's Motion for Summary 15 16 Judgment On Issue Of Alleged "Unlawfulness" Of Parcel Map(s) I can attest that the deposition 17 excerpts that are cited within Defendants Fore Stars, Ltd., 180 Land Co., LLC and Seventy Acres, 18 LLC's Motion for Summary Judgment On Issue Of Alleged "Unlawfulness" Of Parcel Map(s) are 19 true and correct copies of the deposition pages that exist in the Transcripts of the depositions taken 20 by the parties, produced by Envision, the Court Reporting company that undertook the Court 21 Reporting work. 22 23 That the footnotes within Defendants Fore Stars, Ltd., 180 Land Co., LLC and 3. 24 Seventy Acres, LLC's Motion for Summary Judgment On Issue Of Alleged "Unlawfulness" Of 25 Parcel Map(s) commencing at page 6 and continuing throughout the Motion are true and correct 26 citation to the deposition excerpts cited, which are a true and correct recitation of the words of the 27 28 l

ROR024082

25514

particular witness. That, as a matter of convenience and brevity to the parties and the Court, the undersigned has not file-stamped the entirety of the deposition transcript for each witness, but instead has attached excerpts of the deposition testimony of the witness to highlight or confirm the facts being stated, without further burdening the Court with the entire deposition. The excerpts are from true and authentic copies of the pages from the deposition cited. However, the entire transcripts can be provided to the Court, should the Court and parties require the same.

1

2 3

4

5

6

7

8

9 10

11

12

13

14

15 16

17

18

19

20

21

22 23

24

25

26 27 28

THE JIMMERSON LAW FIRM, P.C 415 South Steet, Sulle 100, Las Vegas, Newada BUDT Telephone (702) 388-7171 - Facsimile (702) 387-1157 4. That the other exhibits that are referenced within the Defendants Fore Stars, Ltd., 180 Land Co., LLC and Seventy Acres, LLC's Motion for Summary Judgment On Issue Of Alleged "Unlawfulness" Of Parcel Map(s), including, for example, the Parcel Maps approved by the City of Las Vegas and recorded by the Clark County Recorder's Office, which are attached to the Motion, are true and correct copies of those documents actually approved and recorded, and kept in the ordinary course of business, and that the colored visual depictions of the parcel maps submitted by Defendants in depositions and in this Motion are accurate in depicting the change created by the parcel maps, each of which divided the land into four or fewer lots. I can also attest that the excerpts from NRS 278 are true and correct excerpts from the statutes as they exist, including NRS 278.461 and NRS 278.4925.

5. That the excerpts regarding Badlands abeyance timeline and the depiction of the same downloaded from the City of Las Vegas' "Badlands" website, is offered to provide the Court a true and accurate understanding of the timeline as described within the Motion.

6. That, to the best of my knowledge and belief, the Tentative Map in Footnote 15 is a true and correct copy of that which was actually submitted, and that reference to the City of Las Vegas website and its content is true and correct regarding mapping. Also, references to the City

2

ROR024083

25515

THE JIMMERSON LAW FIRM, P.C. 415 South Ston Street, Suite 100, Las Vegas, Novada 89101 Telephone (7023 586-7171 - Facefimile (7023 587-1167	1 2 3 4 5 6 7 8 9 10 11 12 13 14 15 16 17 18 19 20 21 22 23 24 25 26 27 28	of Las Vegas Unified Development Code, including title 19, specifically 19.16.040 and 19.16.050 are true and correct to the best of my knowledge. 7. That Defendants Fore Stars, Ltd., 180 Land Co., LLC and Seventy Acres, LLC respectfully request that their Motion for Summary Judgment On Issue Of Alleged "Univorfulness" Of Parcel Map(s) be granted for the reasons set forth in the Motion. I declare under penalty of perjury under the law of the State of Nevada that the foregoing is true and correct. $\frac{6.1811}{JTAMES'J.JIDMMERSON, ESQ.}$
---	---	---

ň

ROR024084



#### Declaration

My name is Paul Burn, and I am a Professional Land Surveyor licensed in Nevada since January 3, 1995. I am also licensed in Colorado and California. I am a resident of Las Vegas, in Clark County, Nevada, and am employed as a Vice President, and Survey Director, at GCW, Inc., 1555 South Rainbow Blvd., Las Vegas, NV 89146. I am the responsible charge Surveyor for the Parcel Map surveyed, produced, and recorded for Fore Stars, Ltd. in 2015 (PMP-59572). It is but one of more than a thousand Parcel Maps that I have been responsible for in my 38 years in the Land Surveying profession. The entire process adhered to state and local laws and rules, as do all my surveys. Included in my certificate on the cover sheet of the map filed in File 120 at Page 0049 of Parcel Maps on file at the Clark County, Nevada Recorder's Office, on June 18, 2015, is a statement that reads "This plat comples with the applicable state statutes and any local ordinances in effect on the date that the governing body gave its final approval". This statement remains true today. As the position of responsible charge requires, I supervised all phases of the map's creation, from field survey through to recording. I have affixed my stamp and signed it in the Surveyor's Certificate on the face of Page 1 of the map.

I read the First Amended Complaint of Case No. A-15-729053-B, particularly the "First Cause of Action, Breach of NRS Chapter 278 & LVMC 19.16.070". I have followed the law in this map. Since the dividing of the land was into four lots, a Parcel Map Is the appropriate mapping application, as provided in NRS 278.461. My use of Parcel Mapping is never used to circumvent, evade, or not comply with the provisions of NRS, nor any Tentative Map/Final Map provisions. Since the desired four lots is not a Subdivision as defined in NRS 278.320 (1), it is a Parcel Map, not a Final Map. This map, when drafted after field survey, was submitted to the City of Las Vegas for review and comment from all pertinent departments, which is the proper procedure for Parcel Maps within the City limits. The city created their Conditions of Approval, which were then assembled and sent to me. After all mapping conditions were completed with, a Mylar (recordable) set was delivered to the City for the appropriate signatures of approval. When that was completed and returned to me, the map was recorded. At that moment, the lots defined in the map became legal and viable.

5-24-17

Date

Bun

Paul Burn

Attachment: Exhibit A

FORE002891

ROR024086

25518

## Exhibit A

Signed and sealed by my stamp below, as authorized by the Nevada State Board of Professional Engineers and Professional Land Surveyors.



FORE002892

ROR024087

25519

Paul Burn, PLS, WRS Vice President Director, Survey Division

### EDUCATION

÷

ŝ

1

AAS/1985/Surveying, Red Rocks College, CO Pre- and Postgraduate studies: Catawba College, Salisbury, NC Glassboro State College (now Rowan University), Glassboro, NJ

REGISTRATIONS

Professional Land Surveyor (PLS), Nevada 11174(1995), California 6464(1990), Colorado 24301(1986) 1555 South Rainbow Blvd. Las Vegas, Nevada 89146 (702) 804-2060

### Water Right Surveyor (WRS), NV 1121

### AFFILIATIONS

Nevada Association of Land Surveyors, Southern Nevada Chapter (Former President) Nevada Association of Land Surveyors, Former State Representative

National Society of Professional Surveyors, Nevada Director (since 2004) California Land Surveyors Association

DEPOSITIONS/TRIALS/ARBITRATIONS

### JMD Development

· .

Deposition Date: Approximately 2005/2006. It was between JMD and Horizon Surveys, where I was formerly employed. I was a very minor player in it, and my deposition was 30 minutes or less, but contention was based on a radius map.

### Grigoriev adv. Quagliaria

JoBey Urga Wirth Woodbury & Standish (Client) Mr. Chris Rose, Esq. 3800 Howard Hughes Parkway 16th Floor Las Vegas, NV 89169

Project Opened: 04/12/2007 Deposition Date: 12/04/2007

Task included boundary and building location and deposition to settle boundary dispute. I am expert witness; trial has been delayed several times, have been deposed.

### Trump – Tower I

The Trump Ortganization Mr. Brian K. Baudreau 3128 Las Vegas Bivd. South Las Vegas, NV 89109 Project Opened: 05/06/2009 Deposition Date: 05/13/2009 Attorneys: Snell & Wilmer L.L.P.

Legal support. Condominium addressing/mapping issues.

### Wyπn Design & Development

Attomeys: Schreck Brignone (now Brownstein Hyatt Farber Schreck, LLP) Approximate Date: 2004-2005

Expert witness in case where 10 private property owners sued Wyon for view easements, ingress/agress to their property, access to golf course, boundary dispute.

FORE002301

## ROR024088

# 25520

service research and

Cosmopolitan Resort Mr. Anthony Pearl, Gen. Counsel Attorneys; Snell & Wilmer L.L.P.

Served as witness, or consultant, in three arbitration cases. Most were focused on material change issues; tentative map to final map. March-April 2011: Bang v. NP1 May 2011: Wong v. NP1 June 2011: Gittlin v. NP1

#### EXPERIENCE:

; 3 ]

> Mr. Burn has 38 years of experience as a registered professional land surveyor and supervisor. He has extensive mapping knowledge, familiarity with local conditions, and expertise in a vast array of development conditions. Mr. Burn began his career in the deserts of New Mexico with the BLM, progressed through easement and right-of-way involvement with major utilities in Colorado, encompassed significant capital improvement projects with the City of Thornton, Colorado where he functioned as chief of parties and assistant city surveyor, and now entails diverse responsibilities as Director of Surveying for GCW, Inc. His experience has ranged from small 40-acre tracts, through the vast aerial control project for the design and implementation of the central sewer and water system covering the entire city of Rosamond, California, to the 5,000 acre boundary of BLM land south of Las Vegas. He has directed boundary, topographic, and construction surveys successfully in the desert and mountain environs. Mr. Burn has extensive experience In mapping, including parcel-maps, final maps, records of survey, ALTA/NSPS maps, and condominiums.

> Participation in numerous professional and civic organizations enables Mr. Burn to stay abreast of industry changes at both local and national levels. He is a past president of the Southern Nevada chapter of the Nevada Association of Land Surveyors (NALS) and served for 3 years on the executive board of the state body. He has attended, participated in, and provided instruction through several seminars and workshops in various states for NALS and others. He has also served as an expert witness, participating in several depositions and cases. Currently, Mr. Burn writes a column for the quarterly publication, Nevada Traverse, as the Nevada representative to the National Society of Professional Surveyors (NSPS). Mr. Burn's recent experience includes the following:

Station Casinos Resort Properties ALTA Surveys' - Phase 1: GCW was contracted to complete ALTA/NSPS surveys on various resort properties located throughout Southerm Nevada. Land surveying services were provided to resolve boundaries, plot easements, and locate all permanent physical features and utilities for each property. Phase 1 of the work includes approximately 81 parcels. Initial survey production was on schedule and within budget. Mr. Burn was in responsible charge of administration of survey crews and supervisory personnel on project. He provided contract negotiation, conflict resolution, and quality assurance. Responsible charge of all mapping.

CC 215 South and West Brace Woodbury Beltway, Rainbow Boulevard to Hualapai Way (Section 7B, 8, & 9): Construction staking of 3 beltway segments and the Flamingo Road grade

separation including storm drainage channels, Durango Drive and Buffalo Road embankments, Beltway frontage roads, Flamingo Road street and utility improvements, Sunseit Road and Russell Road ramps and utility improvements, Tropicana Avenue improvements, Beltway A-line and access ramps, Fort Apache Road bridge at Peace Way, and the Flamingo Road bridge. Set alignment and provided boundary survey, set up with Public Land Survey System, and provided Record of Survey, Construction staking contract value for the combined three sections plus the Flamingo Bridge was \$2.3 million. Mr. Burn was in responsible charge of administration of field crew and supervisory personnel on the project. He provided contract negotiation, conflict resolution, and quality assurance.

Anthem Boundary Survey: Multiple boundary surveys of more than 5,065 acres in 2 townships to

FORE002302

## ROR024089

# 25521

complete resurvey and breakdown of more than 1 1-1/2 townships unsurveyed since the 1800s. Research and mapping included all constraints that burden the property and records of survey depicting the setting of more than 200 monuments. Coordinated with BLM state and local offices, Clark County School District, and US Fish & Wildlife to resolve the adjacent wildemess study area boundary. Assisted BLM surveyors with 2 separate resurveys to facilitate additional breakdown of government lots. Determined sectional locations and monumented more than 100 corners. Filed records of survey. Topography of more than 2,500 acres. Mr. Burn was project manager throughout this project in responsible charge for all phases of field and office effort. Directed as many as six crews in monument search and recovery, and reestablishment of PLSS corners. Signed and sealed all maps. Survey contract value was \$150,000.

CC 215 North Bruce Woodbury Beltway, Decatur Boulevard to North 5th Streat: Construction staking of the beltway A-line and frontage roadways including all adjacent access ramps, and layout for all phases of the bridge construction for Aliante Parkway over I-215, including the temporary Aliante detour. Construction staking for sewer and water installation and relocation and for all drain pipe, inlets, box culverts, channels and drainage structures. Additional staking for all traffic signals, overhead sign structures and pavement markings.

Hughes Commercial Centers: Concurrently produce 52 ALTA/ACSM surveys on commercial properties in the two centers. Phase one deadline was six weeks; project total length with additional requirements, 8 months. Surveying contract value was \$118,000. Mr. Burn directed al; phases of field and office effort. Provided liaison with client, seller, title companies, and a multitude of attorneys.

Desert Inn Resort and Goif Course ALTA Survey: Provided ALTA, boundary surveys, and topographic data for the Desert Inn Hotel. Property bounded by Las Vegas Bodlevard, Desert Inn Arterial, Paradise Road, and Sands Avenue. Property history includes more than 50 parcels with 148 title report Schedule B exceptions. Survey contract value was \$50,000. Mr. Burn directed all phases of field and office effort. Assisted client in survey matters including boundary and easement issues and rendered final decisions on all conflicts. Signed and sealed map. Summeriln South: Resurvey of public land survey to re-establish section monumentation, providing perimeter boundary. Scope of work included the determination of sectional monuments on 6 sections south of Charlaston Boulevard to detormine final boundary. Filed Record of Survey. Mr. Burn directed all phases of field and office survey effort. Resolved conflicts. Directed preparation of record of survey for monuments used and sct.

. ..

Summertin West Boundary Survey: Boundary determination of Summerlin area to be annexed to CLV, and Red Rock Conservation area. Perfmeter extends from Charleston Boulevard to Cheyenne Avenue, and from Western Beitway to BLM property at Red Rock. Executed topographic surveys in many areas of the approximately 12-square mile area. Filed Record of Survey for monuments found and set. Mr. Burn was in responsible charge of all phases of field and office effort. Directed as many as six crews in monument search and recovery, and reestablishment of PLSS corners. -Signed and sealed all maps.

Charleston Overlay: Project required the establishment of land lines, land comers, centerline, and right-of-way alignment of approximately six miles along Charleston Boulevard from Commerce Avenue to Nellis Boulevard Including the production of right-of-way maps and hotizontal control prans. Mr. Burn, while a partner in his own firm, performed as project surveyor for NDOT, and was responsible for all phases of the survey work and ensuring the timely completion of all tasks.

LVCVA Master Plan Enhancement Program Surveys: As principal land surveyor and partner in his own firm, Mr. Burn provided survey services for the Central and South Hall Improvements and Renovations as part of the LVCVA's \$890 million master plan enhancement program, Primary elements of the project include adding meeting rooms to support the facility's South Hall exhibition space, and renovating and upgrading the existing Grand Concourse and Central Hall, Other projects in the program include improving access to and from the facility, relocating underground storm drains and utilities, construction of an enclosed connector between the convention center and the Las Vegas Monorail station, a Las Vegas Metropolitan Police Department substation, a Clark County Fire Department Station and a customer service support center. As part of the convention center major renovations, 3 firms collaborated to provide surveying services within a 3-month window. The project was recognized in POB

FORE002303

## ROR024090

# 25522

Magazine's annual national "Highlights in Surveying" 2008 contest (2nd Place) for the documentation of existing conditions and delivery of accurate 2D and 3D plans and models. Mr. Sum provided new interrelated data about existing convention center structures and grounds. He also supported project coordination of the boundary and control aspects with the other 2 firms.

ł

Trump Tower I: Mr. Burn was principal land surveyor for this project, preparing and recording a commercial final map for the Trump Towers. Prior to returning to GCW, his research and mapping on this

project included boundary verification, exhibits, and the Condominium Final Map for Tower I.

Cosmopolitan Surveys: GCW assumed responsibility for this project to perform major mapping services necessary for the advancement of the resort property development and continue on schedule with the planned opening. Tasks included 3 final maps, 2 records of survey, and numerous legal descriptions/documentation, GCW crews also performed on-site field surveys in support of the project. Mr. Burn was principal land surveyor for this project.

## FORE002304

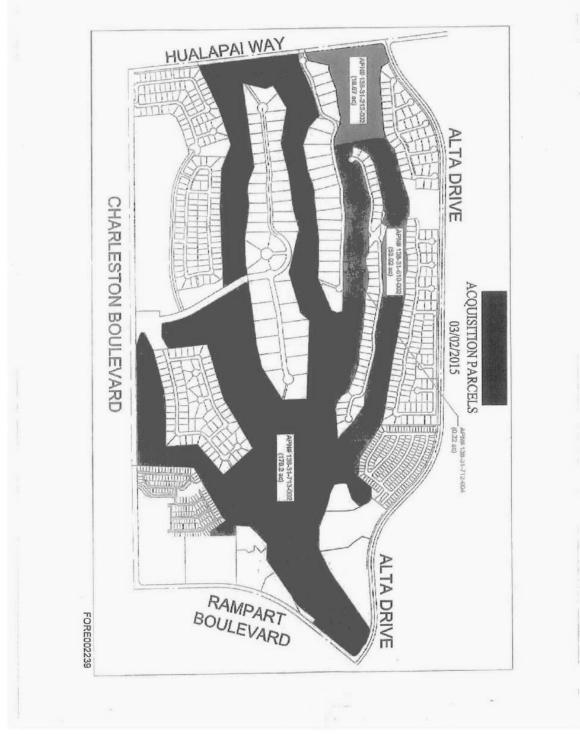
.

ROR024091

## 25523


;

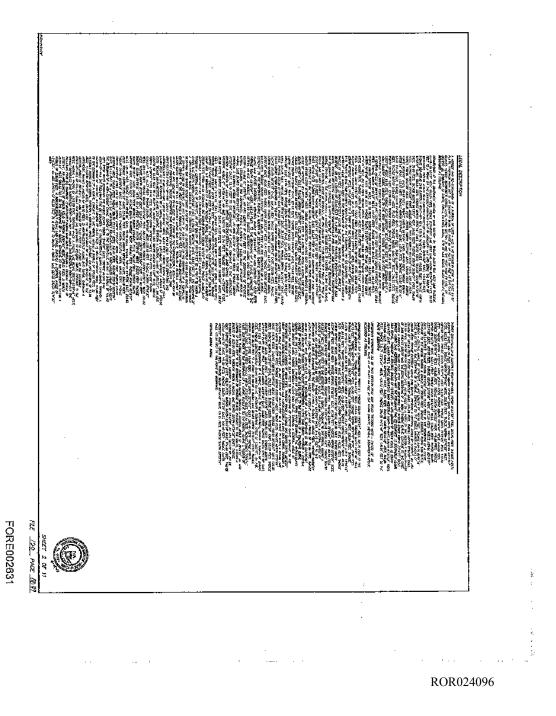


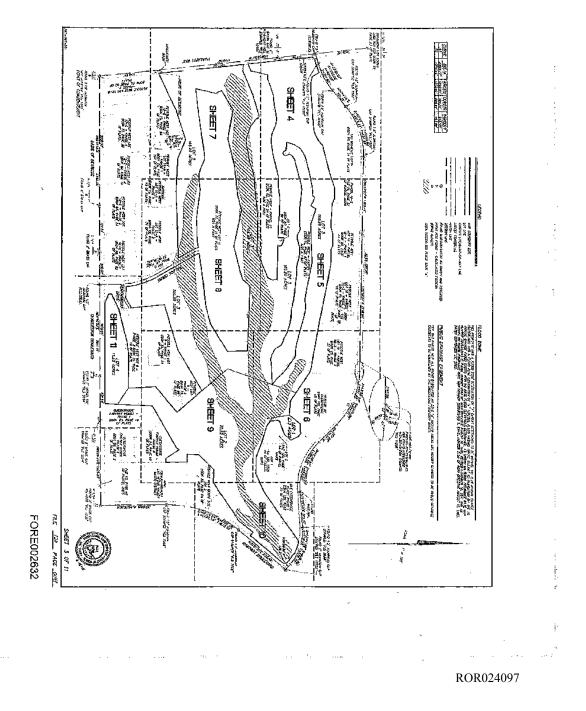


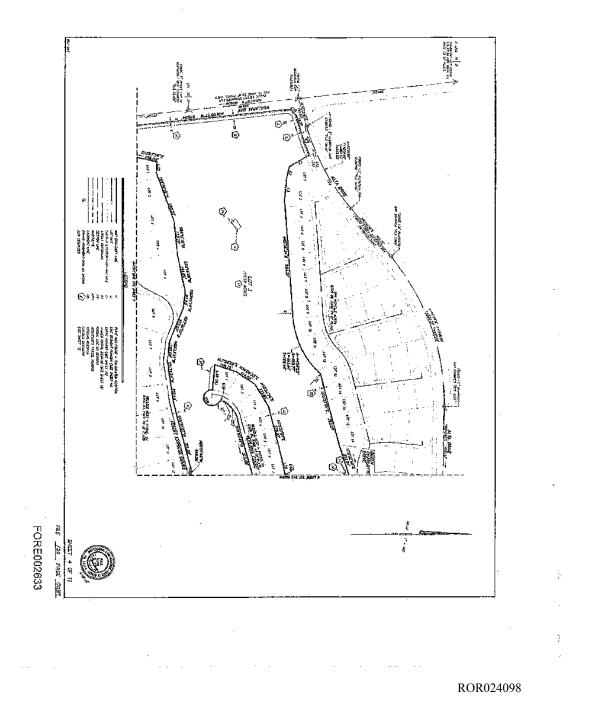
ROR024093

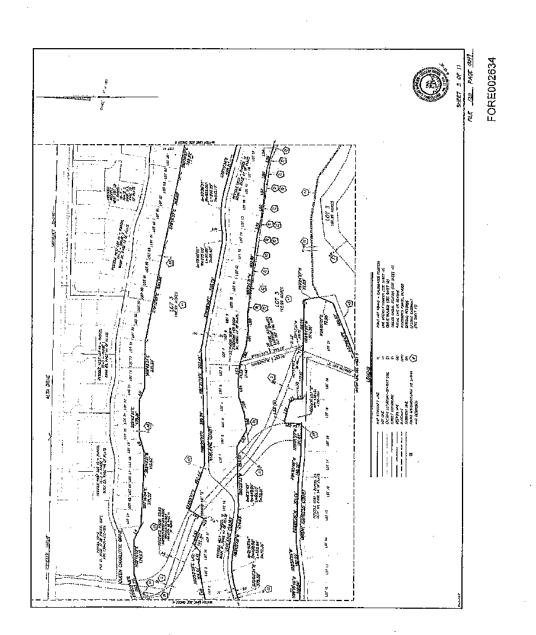










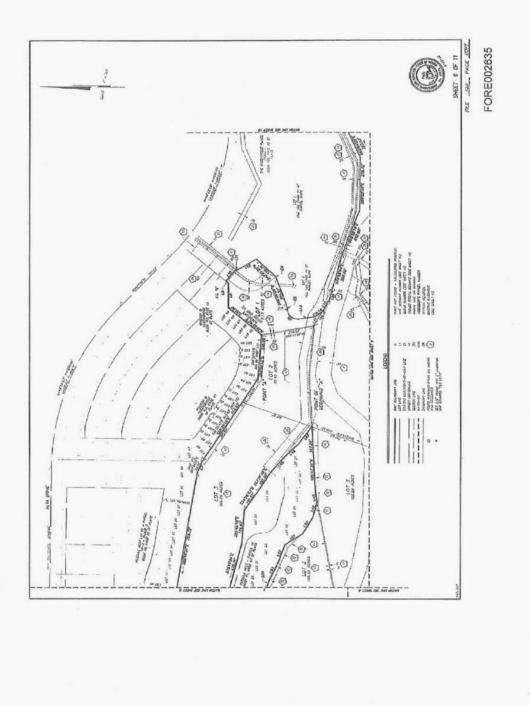


ī

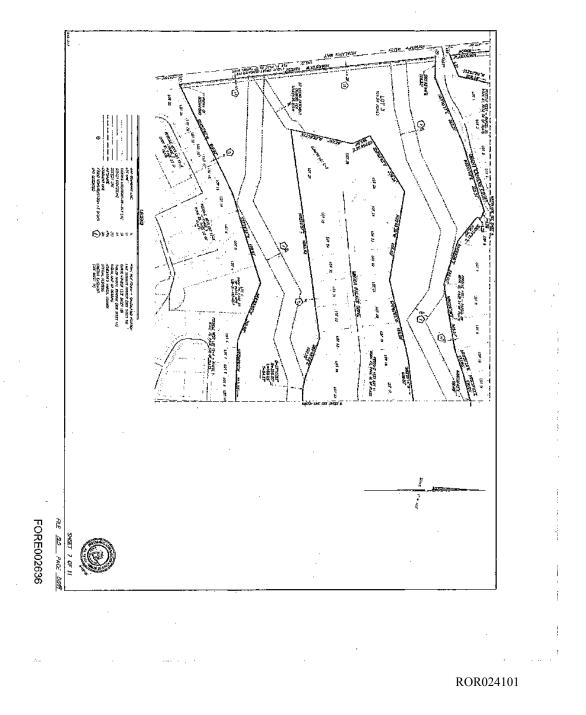
areas and

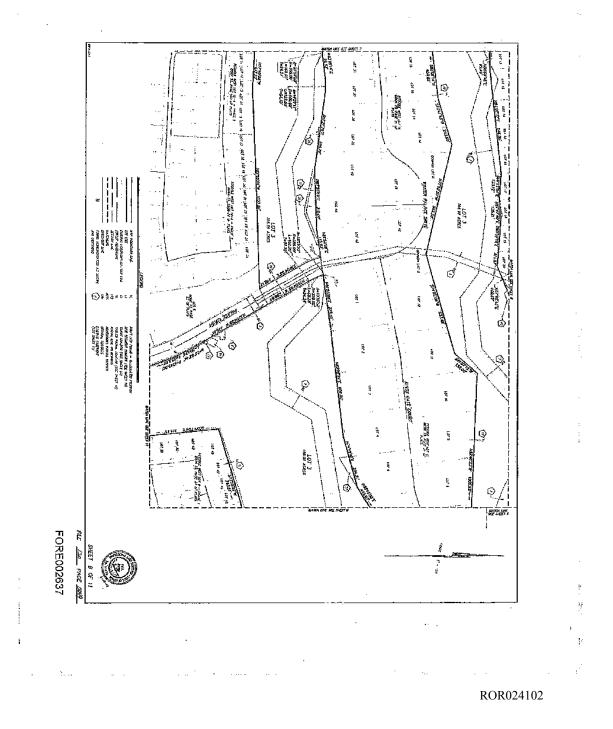
ROR024099

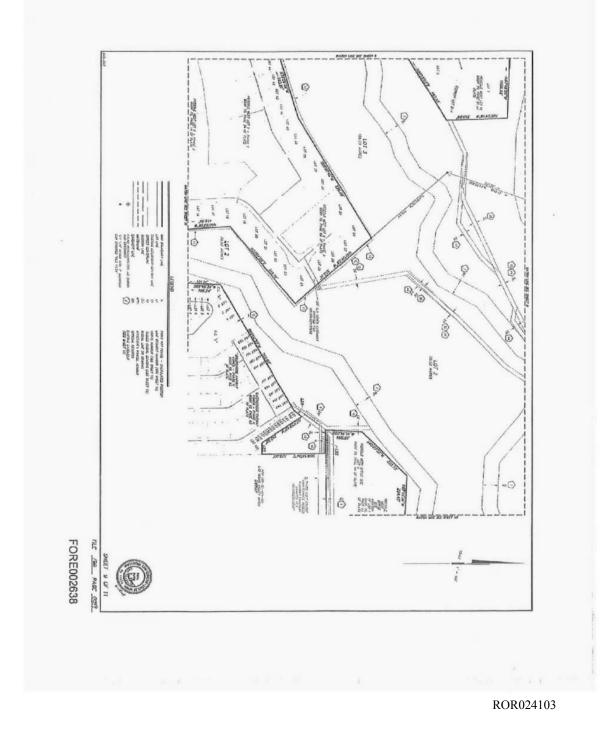
25531

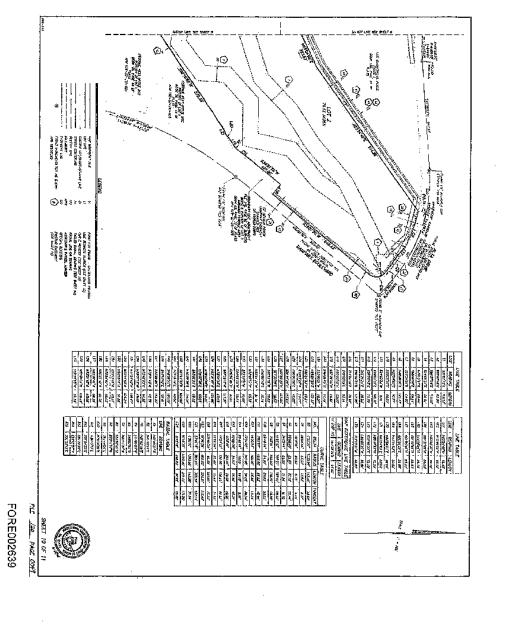






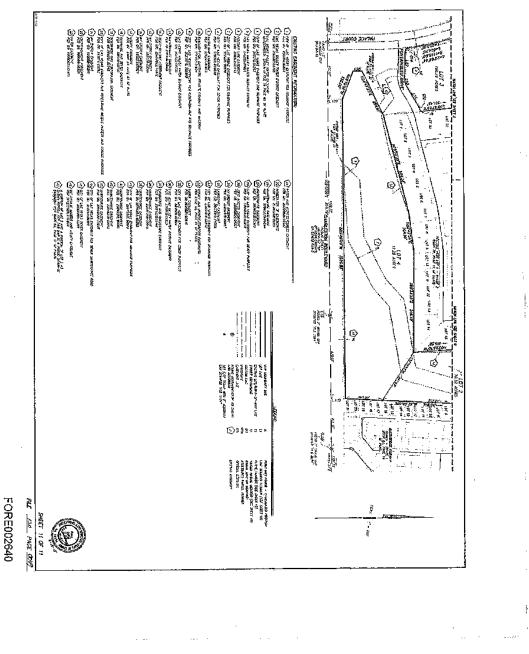






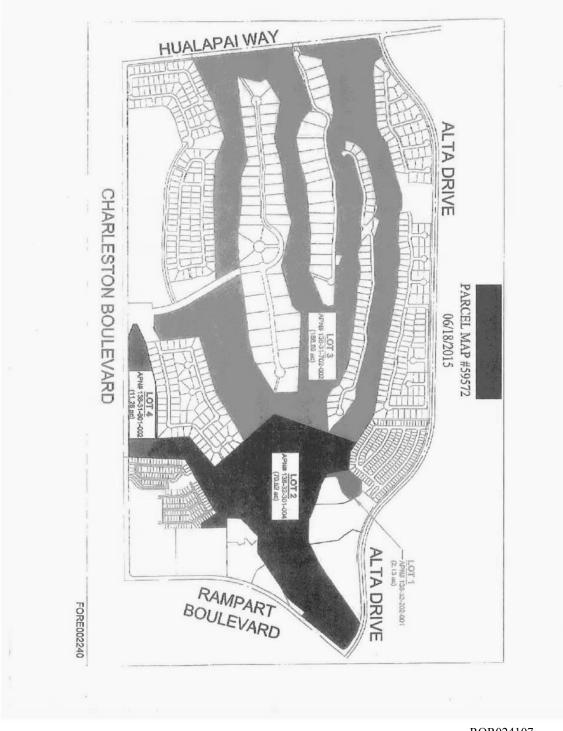












ROR024107



APN# 138-31-713-002; 138-31-610-002; 138-31-212-002

Roman Tu:

1

ł

t.

Fore Stars Ltd. Attention: Cynthia Callogaro 9755 West Charleston Boulovard Les Vegas, NV 69117

## BENEFICIARY STATEMENT

IWE, NLV LLC, AS BENEFICIARY UNDER THAT CURTAIN BEED OF TRUST AND FIXTURE FILING RECORDED ON MARCH 2, 2015, AS INSTRUMENT #20150302.0003807, DOES HEREBY CONSENT TO THE PREPARATION AND RECORDATION OF THIS <u>G.C.</u> <u>WALLACS, INC PARCEL MAP, OME SASTA COPY ATTACHEDY</u> IN CONFORMANCE WITH THE CURREN'S CERTIFICATE

NLV LLC, a Nevada Minited fishility conferny . Athir By: Domits Splegel, as Maunging Mentier of NLV LLC

INE 17, 2025

ACKNOWLEDGMENT

STATE OF NEWAOA

COUNTY OF GLARK

THIS INSTRUMENT WAS ACKNOWLEDGED REFORE ME ON JUNE 17, 2015

BY THEMAS SPIEREL AS MANAGING MELABER

ŌF 3/3d. بي خيله ال Apt Munit

NOTARY PUBLIC IN AND FOR SAID COUNTY AND STATE

MY APPOINTMENT EXPIRES,

OgoBeel 74, 1018

Pisase Do Not Stamp Outside of fids Boarder ŝ KATHLEEN K MOMOT KATHLEEN K MOMOY Notry Public, State of Navada Appointment Ho, 14-15783-1 Biy Apps, Explore Out 24, 2018

FORE002810

ROR024109

25541



	DISTRICT COURT	
	CLARK COUNTY, NEVADA	
	JACK B. BINION, an individual; )	
	DUNCAN R. and IRENE LEE, ) individuals and Trustees of the )	
	LEE FAMILY TRUST; FRANK A. SCHRECK,) an individual; TURNER INVESTMENTS, )	
	LTD., a Nevada Limited Liability )	
	Company; ROGER P. and CAROLYN G. ) WAGNER, individuals and Trustees )	
	of the WAGNER FAMILY TRUST; ) BETTY ENGLESTAD AS TRUSTEE OF THE )	
	BETTY ENGLESTAD TRUST; PYRAMID ) LAKE HOLDINGS, LLC.; JASON AND )CASE	A-15-729053-B
	SHEREEN AWAD AS TRUSTEES OF THE )	NO XXV11
ľ	THOMAS LOVE AS TRUSTEE OF THE )	NO XAVII
	ZENA TRUST; STEVE AND KAREN THOMAS ) AS TRUSTEES OF THE STEVE AND KAREN )	
	THOMAS TRUST; SUSAN SULLIVAN AS ) TRUSTEE OF THE KENNETH J. )	
	SULLIVAN FAMILY TRUST, AND ) DR. GREGORY BIGLER AND SALLY ) BIGLER, )	
	) Plaintiffs, )	di.
	)	
	vs. )	
	FORE STARS, LTD., a Nevada Limited ) Liability Company; 180 LAND CO., ) LLC, a Nevada Limited Liability )	
	Company; SEVENTY ACRES, LLC, a ) Nevada Limited Liability Company; )	
	and THE CITY OF LAS VEGAS,	
	Defendants. )	
	VIDEOTAPED DEPOSITION OF DOUG LAS VEGAS, NEVADA	RANKIN
	WEDNESDAY, MAY 3, 2017	
	REPORTED BY: MONICE K. CAMPBELL, NV CCR	NO, 312

H. Also dar

ROR024111

25543

	developer might provide 18, 19, 20 copies, and they
	would all be circulated to different departments
	within the city planning, and, generally speaking,
	all the departments; is that right?
	A. Correct. I don't know off the top of my
	head how many copies are required.
	Q. Nineteen?
	A. It's 19 usually.
	Q. It is 19.
	But my point being that it's an all-hands
	look at mapping, right? All the different
	departments within the City take a look at they
	have different functions. Some are looking for
	certain things, others look for different things, but
	collectively you're looking at the requested mapping
	or requested dividing of property, right?
	MR. BICE: Objection to form.
1	BY MR. JIMMERSON:
	Q. You can answer the question.
	A. Correct.
	Q. Have I said anything that's inappropriate
	or incorrect?
	A. No.
	Q. Now, over the last two or three years,
	would you know whether or not, for example, more

10.00

ROR024112

25544

1	at the City of Las Vegas you would defer to, or are
2	you the grand poo-bah?
3	MR. BICE: Objection to the form.
4	BY MR. JIMMERSON:
5	Q. Is there anybody whose opinion at the City
6	that you worked with that you would defer to?
7	A. If the City surveyor indicated that the
8	surveying on the mapping process was approved, I
9	would defer to the City surveyor in regards to those
0	type of mapping actions, as long as it was in
1	conformance of Title 19 in the zoning code.
2	Q. Who is the City surveyor within the
3	meaning of your last answer?
4	A. Currently, I believe the City surveyor is
15	Allen Riekki.
6	Q. How do you spell that name?
17	A. R-i-k-k R-i-e-k-e something. Well,
LB	wait a minute. It's on the map.
19	R-i-e-k-k-i.
20	Q. Thank you.
21	And what is his position?
22	A. He is the City of Las Vegas surveyor.
23	Q. And why would you defer to him?
24	A. He is a certified land use surveyor and is
25	the administrator specifically of mapping actions.

には思想に

ROR024113

25545

D	eposition of Doug Rankin 5/3/20
1	recorded?
2	A. It is.
3	Q. So would it be a fair statement that the
4	men and women of the City Planning Department who
5	made the determination that the parcel map being used
б	here was proper on these three maps that we've
7	discussed there is actually a fourth map you
8	didn't identify have a different view than you do?
9	MR. BICE: Objection to the form. Assumes
LO	facts not in evidence.
11	BY MR. JIMMERSON:
12	Q. You may answer the question, sir.
13	A. It would assume so.
1.4	Q. All right. And did you find the men and
15	women who would make decisions like this, in other
16	words approving parcel maps in the various
17	departments, were competent?
18	A. In my experience I found them to be
19	competent in their duties they performed.
20	Q. Okay. Did you consider yourself to be
21	competent?
22	A. I did.
23	Q. Okay. Did you believe the men and women
24	that you knew and worked on approval of these parcel
25	maps to be honest?

E L	Deposition of Doug Rankin 5/3/201
1	A. I do.
2	Q. As far as you know, did anyone approve a
3	parcel map for any developer because of improper
4	means, bribery or anything else?
5	A. I'm not aware of any of that.
6	Q. Are you aware of any planner who approved
7	parcel maps as being in bed with or conniving with a
8	developer?
9	A. I've not aware of any of that.
10	Q. It certainly is expected that these
11	decisions be made on the merits by the City Planning
12	Department employees?
13	A. I believe so.
14	Q. And while you can disagree or they can
15	disagree, you believe that both sides are coming from
16	a point of good faith?
17	MR. BICE: Objection to the form. Assumes
18	facts not in evidence.
19	BY MR. JIMMERSON:
20	Q. As far as you know?
21	A. I believe they acted in good faith, as we
22	are on our side.
23	Q. So what we have is a legal conclusion that
24	is being disagreed upon, right?
25	A. I believe that is the point.

の時間で、

たい、おいての行い


ROR024115

25547

Ľ	Deposition of Doug Rankin 5/3/20
1	BY MR. JIMMERSON:
2	Q. Is that all that you can recall in
3	terms
4	A. That's what I recall. That's what it
5	indicates, that you cannot avoid the mapping
6	process basically you can't serial map your way
7	into smaller units of developable land.
8	Q. Would the City have any reason, as the
9	approver, the final word, if you will, to circumvent
0	a tentative map process?
1	A. Not that I am aware of.
2	Q. So would the City's approval of these
.3	parcel maps, based upon your experience of working at
4	the City, be based upon their good faith belief that
15	the developer and his request is consistent with the
16	law?
17	MR. BICE: Objection. Objection as to the
18	form. Assumes facts not in evidence. Go ahead.
19	THE WITNESS: I believe they reviewed the
20	maps pursuant to what they believed was correct.
21	BY MR. JIMMERSON:
22	Q. And ultimately this is the City's
23	decision. Agreed?
24	MR, BICE: Objection as to the form.
25	Misstates the law.

D	eposition of Doug Rankin 5/3/201
1	that.
2	A. That's my opinion.
3	Q. I'm taking it further. Do you believe the
4	City has disregarded its own precedence in attempting
5	to circumvent the rights of the plaintiffs to benefit
6	Fore Stars? In other words, an intentional act upon
7	their part to circumvent the plaintiffs?
8	A. I don't know if they did, what process
9	they did the review on. I have no knowledge of that.
10	Q. You have no facts to offer?
11	A. I have no facts to offer.
12	Q. Were you consulted regarding the
13	preparation of this amended complaint?
14	A. I may I may have been consulted as far
15	as what is in the amended complaint, some of it.
16	Q. The date is October 10th of 2016. So
17	what I want to know is what what role, if any, did
18	you have with regard to the preparation of this
19	amended complaint?
20	A. I provided information similar to what
21	I've stated here today, and in my declaration, to
22	the to Mr. Bice and his law firm and to our
23	clients.
24	Q. Did you at any point communicate to
25	Mr. Bice to advise him that, in your opinion, there

1	was something intentional done by the City Planning
2	Department to hurt certain or to harm certain
3	plaintiffs and to benefit the defendants, the
4	non-City defendants?
5	A. No, I did not indicate that.
6	Q. Are you familiar with any use by Howard
7	Hughes Corporation in developing Summerlin parcel
8	maps by them within the City of Las Vegas?
9	A. I'm not familiar with any specific parcel
0	maps for Summerlin.
1	Q. Are you familiar with Summerlin utilizing
2	parcel maps to divide their property after a final
3	map has been recorded?
4	A. I'm not aware of any.
5	Q. Are you familiar with any use of parcel
6	maps to after a final map is recorded to add lots?
7	A. I am not aware of any that have done so.
8	Q. As a part of your general duties and
9	responsibilities, however, you were not working with
0	the mapping of land, right?
1	A. I did not I have reviewed final maps
2	and parcel maps but I did not do that on a day-to-day
3	basis. Only when needed.
4	Q. I'm not suggesting that you have never run
5	across that, I don't mean that, but realistically,



## DISTRICT COURT CLARK COUNTY, NEVADA

Case No.: A-15-729053-B Dept. No.: XXVII

CLARK COUNT JACK B. BINION, an individual; DUNCAN R. And IRENE LEE, individuals and Trustees of the LEE FAMILY TRUST; FRANK A. SCHRECK, an individual; TURNER INVESTMENTS, LTD., a Nevada Limited Liability Company; ROGER P. And CAROLYN G. WAGNER, individuals and Trustees of the WAGNER FAMILY TRUST; BETTY ENGLESTAD AS TRUSTEE OF THE BETTY ENGLESTAD TRUST; PYRAMID LAKE HOLDINGS, LLC.; JASON AND SHEREEN AWAD AS TRUSTEES OF THE AWAD ASSET PROTECTION TRUST; THOMAS LOVE AS TRUSTEE OF THE ZENA TRUST; STEVE AND KAREN THOMAS AS TRUSTEES OF THE STEVE AND KAREN THOMAS TRUST; SUSAN SULLIVAN AS TRUSTEE OF THE KENNETH J. SULLIVAN FAMILY TRUST, AND DR. GREGORY BIGLER AND SALLY BIGLER,

Plaintiffs,

vs.

> FORE STARS, LTD., a Nevada Limited Liability Company; 180 LAND CO., LLC, a Nevada Limited Liability Company; SEVENTY ACRES, LLC, a Nevada Limited Liability Company; and THE CITY OF LAS VEGAS,

> > Defendants.

DEPOSITION OF TOM PERRIGO VIDEOTAPED VOLUME II, PAGES 262 THROUGH 574 LAS VEGAS, NEVADA MONDAY, DECEMBER 19, 2016 REPORTED BY: CARRE LEWIS, CCR NO. 497, CSR NO. 13337 JOB NO. 1066

ROR024120

## 25552

1	Α.	Yes.
2	۵.	And Mr. Jerbic would have had to rely upon
3 you	or	someone in your office to do that
4 cal	cula	tion. Fair statement?
5	А.	Yes. Mr (overlapping dialogue.)
6	Q.	a City Attorney is going to know. If
7 Mr.	Bur	ns isn't going to know, he is going to call
8 you	up	or somebody like you to get the answer,
9 rig	ht?	
10	Α.	Yes, Mr. Jerbic was provided all of the
11 res	earc	h, all the documents.
12	Q.	Okay.
13	Α.	And
14	Q.	And by whom? By the City Planning
15 Dep	artm	ent?
16	λ.	Yes.
17	Q.	By your office?
18	à.	Yes.
19	Q.	Thank you, sir.
20		All right. You have read the Amended
21 Con	plai	nt. It accuses the City of complicity with
22 my	clie	nts. You're familiar with that?
23	а.	Yes.
24	Q.	Are any of those allegations true and
25 001	rect	?
L		Envision Legal Solutions 1-702-781-DEPO

「私の」」というに、「おいい」「「「「「「「「「「「」」」」」」

いたなな教育部にあり

ROR024121

25553

See at the second of the second se

A. No.
MR. BICE: Objection to form.
BY MR. JIMMERSON:
Q. You are doing fine.
And is there has there been any actions
on the part of you or the City of Las Vegas that you
are aware of that would be improper or unlawful?
A. Not that I'm aware of.
Q. Has there been any withdraw.
Have you met with representatives of the
plaintiffs, Mr. Binion or Mr. Schreck or Mr. Bice or
anyone else who you understood were some of the
individual homeowners who have brought this lawsuit?
A. I have.
Q. And why did you do that?
A. At one point we were invited, Mr. Jerbic
and I were invited to meet with excuse me,
members of the HOA board.
Q. Bless you.
A. I believe we met with them on two separate
occasions. Mr. Jerbic was invited me to attend a
meeting with hin with Mr. Binion and a few other
homeowners. And I believe there were two meetings.
There is this before or after the filing of this
Complaint?

Envision Legal Solutions 1-702-781-DEPO

421

ROR024122

25554

Well, the amended lawsuit is October. 1 0. 2 Mr. Bice could probably give us the date of the original. I'm going to say it was something in the 3 neighborhood of, what, February of 2016? 4 MR. BICE: Don't remember. I apologize. 5 And I don't have a copy of it here. 6 MR. JIMMERSON: We could probably find that 7 8 date. 9 MS. FOLSELLI: I can find that out. 10 MR. JIMMERSON: Would you? BY MR. JIMMERSON: 11 Q. But is the purpose of meeting with the 12 various plaintiffs to provide open access to your 13 agency and to your processes? 14 A. Yes. 15 16 Q. To not conduct business behind closed doors? 17 18 A. No. To ---19 Q. 20 Α. Yes, to not. 21 Q. To -- that was a double negative. I apologize. In other words, to act in an open and 22 transparent manner and not in a secret or 23 inappropriate one? 24 A. Yes, 25

-

Envision Legal Solutions 1-702-781-DEPO 422

ROR024123

Q.	Is there any truth to any of the
allega	tions made by the plaintiffs that the City has
been c	omplicit with the other defendants in this
case t	o deprive surrounding homeowners of legal
notice	?
	MR. BICE: Objection to the form.
	Go ahead.
	THE WITNESS: Not that I'm aware of.
BY MR.	JIMMERSON:
Q.	Has the City in any way acted improperly to
be com	plicit to deprive surrounding homeowners of an
opport	unity to be heard?
А.	Not that I'm aware of.
Q.	When it came to the new policy that you
were a	sked by opposing counsel many, many questions,
an hou	r or two at least, in that came on board on
Septem	ber 8th of 2015 do you recall that line of
questi	oning?
Α.	I do.
Q.	And you were I thought you were very
clear	that it was the City who developed that
policy	; is that true?
A.	Yes.
Q.	It was not something that had been
sugges	ted by Mr. Lowie, Ms. DeHart, Mr. DeHart or

1


The second second

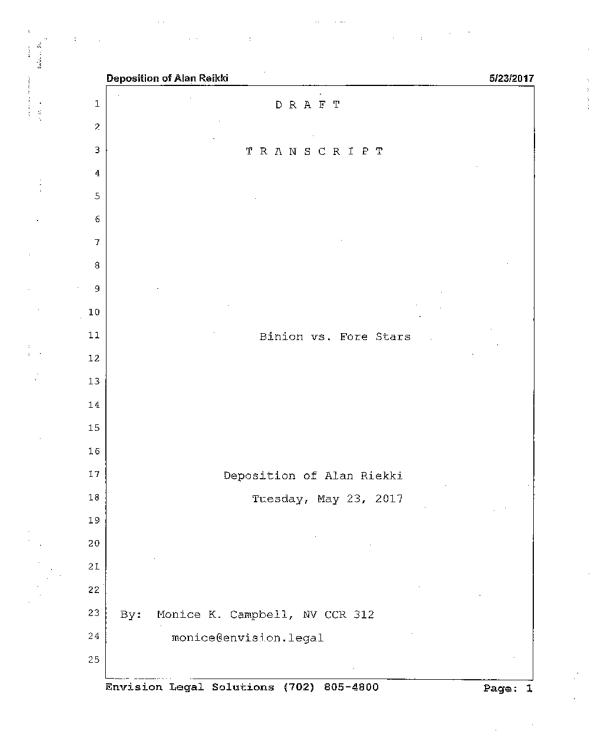
1-702-781-DEPO

423

ROR024124

25556





	eposition of Alan Reikki 5/23/2017
1	sorry last June or July of 2016.
2	Have you had a chance to review this or
.3	that amended complaint?
4	A. A couple of weeks ago, I read through it
5	once.
6	Q. All right. And in that complaint, or
7:	amended complaint, did you read that the allegation
8	by these plaintiffs is that the use the approval
9	by the City of Las Vegas of a proposed parcel map
LŌ	submitted by my clients was, quote, unlawful, end of
(ä)	quote, or allegations along those lines?
12	A: I did read that.
13	Q. And did you read that the City of
L4	Las Vegas has been complicit they use the word
15	"complicit" or "complicity" with my clients in
16)	having the parcel map approved?
17	MR. BICE: Objection to the form.
18	Go ahead.
19	THE WITNESS: I did read that.
20	BY MR. JIMMERSON:
21	Q. Okay. Now, are either one of those
22,	allegations true?
231	A. No,
24	Q. Now, I'm going to go back to this in
25	detail. But just tell us, why is the parcel map not

4

認知しい

場合している

ROR024127

25559

```
5/23/2017
  Deposition of Alan Reikki
1
     unlawful?
                MR. BICE: Objection to form.
2
                Go ahead.
3
    BY MR. JIMMERSON:
4
           Q. Why do you believe -- what reasons, if
5
     any, do you have to tell Judge Allf that the parcel
6
7
     map is not unlawful?
                MR. BICE: Same objection.
8
                 Go ahead.
 9
                THE WITNESS: The parcel map was submitted
10
     in accordance with Chapter 278 of Nevada Revised
11
12
     Statutes and, also, in accordance with local
13
     ordinance.
    BY MR. JIMMERSON:
14
           Q. Within the meaning of your last answer,
15
     what statute within 278? Do you have a specific
16
     statute you could point us to?
17
           A. It would fall, in part, under NRS 278,
18
     chapter -- or section 461 and, also, within 278.4925,
19
     I believe, under the merger and resubdivision
20
21
     statute.
           Q. All right. And relative to the local
22
     ordinance, if you could give us a number for that,
23
24
     sir?
           A. It's the Unified Development Code. It
25
  Envision Legal Solutions (702) 805-4800
                                                       Page: 14
```

25560

1	number another; is that right?						
2							
3	A. That's correct. The assessor would						
	reassign new assessor's parcel numbers for the						
4	resultant lots.						
5	Q. Now, as you read the plaintiff's amended						
6	complaint, they complain, as I read the complaint as						
7	well as you, that you that the recording, or that						
8	the approval of Exhibit Number 2, the parcel map,						
9	that was recorded in or about June 18th, 2015, was,						
10	quote, unlawful, end of quote.						
íı,	So knowing what it was before, three						
12	parcels, and then having it re having been divided						
13'	into four parcels, why is that not unlawful? Another						
141	way to say, why is it proper? Why is it lawful?						
15	MR. BICE: Objection. Form.						
16	THE WITNESS: I believe it follows the						
17)	provided-for statute for mergers and resubdivisions.						
18	BY MR. JIMMERSON:						
19	Q. Now, my understanding and can you maybe						
20	amplify that answer as to why you believe it follows						
21	the provided-for requirements, statutes, and						
22	ordinances?						
23	A. Under Nevada Revised Statutes 278.4925, it						
24-	allows for owners of adjoining properties, which were						
25	previously mapped, to simultaneously merge all of						
L	Envision Legal Solutions (702) 805-4800 Page: 2						

and that a

11 A. ...

ROR024129

25561

. [	· · · · · · · · · · · · · · · · · · ·						
-	those parcels together and redivide them with a						
2:	parcel map, a final map, or a division of lots into						
3	large parcels, I believe, without first reverting all						
4	of those lots to raw acreage.						
5	Prior to just for information purposes,						
6	prior to 1999, the steps would have been first a						
7	reversion to acreage of all the lots, and then a						
8	brand-new map would come into the system with the						
9	proposed division. The merger and resubdivision law						
0	went into effect in 199, I believe.						
1	Q. And with the merger and resubdivision law						
2	going into effect in 1999, what did it allow the						
3	developers to do and what did the City do in						
4	response?						
5	A. Rather than a two-map process, it could be						
6	done simultaneously with the same map. And that's						
7	throughout the State of Nevada.						
8	Q. Okay. Now, I want you to imagine that						
9	this camera is Judge Allf. Okay? Say hello to Judge						
0	Allf.						
1	A. Hello, Judge Allf.						
2	Q. By locking at the maps, would you show the						
3	Judge why what has occurred was lawful, in your						
4	opinion and your judgment, because you are the City						
5	surveyor, and why it falls under 278.461 and 4925?						

いとおものでなった

ROR024130

25562

1	MR. BICE: Objection to the form.
2	
3	MR. BYRNES: Mr. Jimmerson, are you asking the witness to describe why a parcel map would be
4	
5	proper as opposed to a tentative, slash, final map?
6:	MR. JIMMERSON: Yes. But I also want him
73	to show the Judge on videotape what the change was,
	from what to what, and why it's proper.
8	BY MR. JIMMERSON:
9	Q. So, yes, I'm asking both, but it's sort of
0	in a step-by-step process, like if you were to leave
Li	the witness stand and go to an easel and show us
2	exactly what took place.
3	MR. BICE: Objection to form.
4	Go ahead.
5	THE WITNESS: The parcels that were in-
6	existence on this particular exhibit were all owned
7	by the same entity. In accordance with state
8	statute, it is perfectly legal to apply for a map to
9:	marge all of those parcels into one parcel or to
0	re resubdivide them, which is exactly what
i	happened.
2	It's probably harder to explain why it's
3.	perfectly legal than it is to explain why it's not
4	illegal. Every step was followed before the map was
5	released for recordation, before I signed it. We

Deposition of Alan Reikki

ì

insist on seeing a subdivision guarantee from a title
company, guaranteeing that the owners of the
record of the parcels are the owners as listed on
that subdivision guarantee. We check to make sure
those are the same owners that are signing the map.
And if there is a holder of a beneficial
interest in any of the parcels which comes to light
through the title company and the subdivision
guarantee, then we ask further for a beneficiary
statement. And the beneficiary has to sign a
statement that says that they are aware of and that
they consent to the preparation and recordation of
the subject map before it's signed.
BY MR. JIMMERSON:
Q. Okay. All right. Now, would you look at
Exhibit 1, which was the parcel map owned by the
defendants at the time that they acquired the company
that owned it. So could you hold that up for the
Judge to look at?
So in March of 2015, my clients acquired
the membership interest in a company called Fore
Stars, Limited, and Fore Stars, Limited, in turn,
owned those three parcels: The green to the top
left; the light blue to the top of the map; and the
rest being in dark blue. Is that right?

ROR024132

25564

1	THE WITNESS: They would fill out a parcel
2	map application with planning, the department of
3	planning at the City of Las Vegas. They would hire a
4	professional land surveyor to survey the property and
5	prepare a parcel map. And that would be submitted,
6	along with the appropriate fees, at the front counter
7	in planning.
8	BY MR. JIMMERSON:
9	Q. Now, I took the deposition a couple of
0	weeks ago of a man named Doug Rankin, who used to be
r	a middle-level manager or manager of some sort at
2	City planning. And he said there's as many as 19
3	different departments or sets of eyes that review a
4	request for a parcel map; in other words, many, many
5	departments. The applicant has to supply 19 copies
6)	of his map, and so different people, different
7	agencies in the City, would review and approve it; is
8	that, right?
9	A. That's correct. In fact, there are a
0	couple of copies that go outside of the City.
1	Q. And who do they go to?
2	A. The Health Department and the Department
35	of Water Resources.
4	Q. Can you tell Judge Allf some of the
5	department names who have gotten copies of the 19

	copies that are required to be submitted for usage to
	reparcel a property?
	A. Sure.
	MR. BICE: Objection to form.
	Go ahead.
	THE WITNESS: They're not all full-on
	departments. There are certainly different sections.
	The planning department is one. A copy of the map
	goes to traffic planning. A copy of the map goes to
	traffic engineering, development coordination. I
	believe a copy of the map goes to the fire
	department. A copy of the map goes to the
	right-of-way section. There's a long list. I would
	hesitate to try to tell you that I could name them
-	all off the top of my head.
	We generally, in the survey section, we
	also get a copy of the map, of course. We mainly
	deal with planning and development coordination.
	Development coordination kind of pulls the comments
	in from all of the other sections in the City that
	review the map.
	BY MR. JIMMERSON:
	Q. And they're sort of the administrative
	leader in terms of gathering the results of all the
	investigation from all the different departments or

A READ THE RESERVE

ROR024134

25566

Deposition of Alan Reikki 5/23/2017 1 So you would be in a position to be Q. involved in the mapping and allocation of water 2 rights for one parcel to another or one location in 3 the City to another? 4 5 Α. That's correct. 6 Q. Okay. As a City of Las Vegas land 7 surveyor, how many parcel maps have you approved during your tenure? I think you said since 1997; is 8 that right? 9 Since -- I was appointed in 2004. The 10 Α. first six years of my tenure with the City of 11 12 Las Vegas, we were approving about 30 maps a month. It slowed down considerably. I couldn't tell you how 13 many. I know that we are in, I think it's book 130 14 at the recorder's office, since the -- since we first 15 started putting books in the Clark County Recorder's 16 17 office. 18 0. And how many maps would be in a book? 19 A. One hundred maps, one hundred parcel maps. Now, that doesn't include final maps and records of 20 21 survey. That's just parcel maps. So that's thousands of maps? 22 Q. So it's over one -- that's over 13,000 23 A. 24 parcel maps. Wow. All right. Do you also approve or 25 0. Envision Legal Solutions (702) 805-4800 Page: 33

ROR024135

25567

1	approved by the City of Las Vegas and then recorded,
2	as shown in Exhibit 2 in June of 2015, at that point,
3	that is to say upon the approval by the City, and by
4	recordation with the County Recorder's Office, the
5	property has been divided or redivided into these
6	chunks of ground, but the property is not ready for
7	development. Would you agree?
8	A. That would be I would have to defer to
9	the planning department on that.
LO	Q. Well, but in order to build half-acre
11	lots, for example, for a home, you would need to
12	depict that and call for the different things that a
13	tentative map and a final map requires; is that
14	right?
15	A. In this particular case, because the
16	resultant lots are so large, they certainly were not
17	ready for development.
18	Q. And to develop like a subdivision
19	requirement, it would require using a tentative map
20	and then ultimately moving to a final map; is that
21	right?
22;	A. That's correct.
23	Q. And there would be notice to adjoining
24	landowners within some radius required by law of that
25	intended development of a subdivision?

Ē	Deposition of Alan Reikki 5/23/20
1	A. I believe that's a regular step in the
2	tentative map/final map process.
3	Q. But it's not something that you use and
4	notice is not given to landowners for redivision of
5	parcel maps, correct?
6	A. No.
7	Q. And the difference is because of the
8	number of lots and, also, of the requirements that a
2	tentative map has regarding what its relationship is
0	to adjoining land and the like?
(I)	A. That's correct.
2	MR. BICE: Objection to form.
3	BY MR. JIMMERSON:
.4	Q. And with regard to the parcel map, they're
15	just dividing larger parcels that are internal to the
6	property owner's property; is that right?
家	A. In this case, the lines were internal to
8	the property owner's property.
9	Q. All right. Now, have you had an
20	opportunity to read an affidavit I'm sorry, not an
21	affidavit I'm sorry, an affidavit from a man named
22	Douglás Rankin?
23	A. I have read it.
24	Q. Okay. I want to bring it to your
15	attention. I am going to show it to you.

5/23/2017 Deposition of Alan Reikki all depositions. We've just got a few left. 1 (Exhibit Number AR-5J was marked.) 2 BY MR. JIMMERSON: 3 4 Q. Is this the declaration of Doug Rankin that you indicated you have seen sometime in the 5 past, Exhibit 5J? 6 I believe it is, yes. 7 Α. Q. All right. Now, in this declaration, he 8 9 claims that the use of the parcel map by my clients, 10 and the request that it be reparcelled from Exhibit 1, which was shown, to Exhibit 2, was 11 12 unlawful. Are you familiar with that? 13 MR. BICE: Objection to the form. 14 THE WITNESS: I remember reading that, 15 16 yes. BY MR. JIMMERSON: 17 Q. All right. And you have made it very 18 clear that you don't believe that to be true and that 19 you believe the City of Las Vegas' actions were 20 entirely lawful; is that right? 21 A. Yes. 22 Now, I want you to look at some of the 23 Q. 24 allegations within the Rankin declaration. And if you could explain why Mr. Rankin is in error and then 25 Envision Legal Solutions (702) 805-4800 Page: 42

ROR024138

25570

ſ	Deposition of Alan Reikki 5/23/
1	tell us, you know, what is correct, I would be
2	appreciative. There is just a few that I want to
3	cover.
4	The way I understand his declaration is,
5	he's saying that once you have a final map, you can
6	never use a parcel map to add lots. I think that's a
7	very succinct statement of what he claims.
8	MR, BICE: Objection to the form.
9	BY MR. JIMMERSON:
Ĵ,0,	Q. Do you agree with that?
ĴĴ.	A. No, I do not.
12	Q. Please tell the Court why, if you have a
13	final map, you can still use a parcel map to add lots
14:	and not have to use a tentative map?
15:	A. The choice of parcel map has to do with
16	the number of resultant lots that you're going to end
17	up with. It has nothing to do with the character of
1,8	the lots that you start with.
19	I have myself mapped final map lots into
20	parcel map lots. I've divided a single lot in a
21	subdivision into multiple lots. I've taken three
22	lots in a subdivision and merged them into one lot
23	with a merger and resubdivision. I can think of
24	numerous cases where that's been done. And I have
25	never found anything in the code that would give me

5/23/20	Deposition of Alan Reikki
	1 any pause about
Rankin's deposition, the	2 Q. When
r anything he could point	3 only statute of
ght be a reason that you	4 to about what h
ntative map and not a	5 would be forced
n that said, "You shall	ଚ parcel map was
t mapping requirements."	7 take no action
with that general statute	8 Are
	9 or rule?
tion to the form of the	10 MR.
	11 question.
s. I believe that falls	12 THE
maps.	13 under exception
	14 BY MR. JIMMERSON
at within the exhibit I	15 Q. Okay
e NRS 278.461? I think it	ie just showed you
	17 was 5P.
number 8.	18 A. Yes
that's at the second page	19 Q. All
	20 of Exhibit (5P
	21 A. Cor
he language into the court	22 Q. Wou
	23 record for Jud
method of dividing land	A. Sur
or would have the effect	25 is adopted for

ROR024140

25572

:

1	Now, has there been any effort on the part
2	of my clients, with regard to any parcel map that
3	they've asked for the City of Las Vegas' approval and
4	for which approval has been given, and the subject
5	parcel maps recorded, any suggestion from your
6	observation of any intent on its part to evade any
7	provisions of the NRS 278 or the united Unified
8	Development Code?
9	MR. BICE: Objection to form.
10	Go ahead.
11	THE WITNESS: I don't know that I can
12	answer that. I certainly don't see any I can't
13	speak to their intent. Every map we look at, we look
.4	at the map in front of us. We don't go beyond the
15	four corners of the map.
16	BY MR. JIMMERSON:
17	Q. Okay. But has there been any activity or
18	any actions on the part of my clients that would
19	suggest in any way that they're trying to circumvent
0	the rules and regulations upon which they are obliged
21	to comply?
22	A. No.
23	MR. BICE: Objection to form.
24	BY MR. JIMMERSON:
25	Q. Now, has there been any conduct by any

l r	Deposition of Alan Reikki 5/23/
1	representative of my clients, who you recognize as a
2	representative of my clients, who have conducted
3	themselves in any way to deviate from or to not
4	follow the rules and regulations regarding mapping?
5	MR. BICE: Objection to the form.
6	Go ahead.
7	THE WITNESS: No.
8	BY MR. JIMMERSON:
9	Q. Have they taken any actions that would
10	suggest that they are trying to do something improper
11	in any regard in conjunction with the City of
12	Las Vegas to somehow avoid requirements for mapping
13	or for dividing their property?
14	A. No.
15	Q. Has there been any type of back-door
16	meetings or secret meetings or anything untoward that
17	you observed by my clients or by anyone acting on
18	behalf of the City of Las Vegas?
19	A. No.
20	Q. Has there been anything untoward regarding
21	the City of Las Vegas and my clients regarding any
22	type of a mapping issue?
23	MR. BICE: Objection to form.
24	Go ahead.
25	THE WITNESS: No."

1	EY MR. JIMMERSON:
2	Q. Now, since June of 2015, my clients have
3	submitted different parcel maps, I think another two
4	or three, in the months following 2015 and into early
5	2016; I think even one in 2017.
6	Are you familiar with that?
7	A. I am aware that there are more maps.
8	Q. Okay. And those are parcel maps, correct?
9	A. Yes.
0	Q. Because they involve four or less lots?
1	A. Yes.
2	Q. And each of them were approved by or, as
3	you say, released for recording by the City of
4	Las Vegas; is that right?
5	A. I haven't checked that, but I believe
6	there were several that recorded.
7	Q. I would submit there is only two or three
8	others, three or four others, but not very many. And
9	then they were subsequently recorded, as far as you
0	know?
1	A. As far as I know.
2	Q. During that process, at any time, did my
à	clients act in any inappropriate or improper manner
42	to avoid their obligation to comply with the Nevada
5	Revised Statutes and Uniform Development Code?

1	
	MR. BICE: Objection to the form.
2	THE WITNESS: No.
3	BY MR. JIMMERSON:
4	Q. Has the City of Las Vegas, in any of the
5)	reviews that they've conducted and in the decision to
6	release for recordation the requested parcel maps of
7	my clients, acted in any proper improper or,
8	untoward regarding the to avoid the requirement of
9	the laws?
LOI	A, No.
11	Q. Requirement of the laws under 278 or the
2	Unified Development Code?
(3)	A. No.
4	MR. BICE: Objection to the form.
15	BY MR. JIMMERSON:
16	Q. Do you have any information whatsoever to
7:	suggest or support the allegations by these
8	plaintiffs that the City of Las Vegas has been
.9	complicit with the other codefendants, the developers
0	here, my clients, with regard an attempt to evade any
ii.	laws of mapping whatsoever?
12	MR. BICE: Objections to form.
3	THE WITNESS: NO.
4	BY MR. JIMMERSON:
15	Q. Are you familiar with any do you have

ROR024144

```
5/23/2017
  Deposition of Alan Reikki
1
                And you have seen 13,000 parcel maps,
           0.
2
     approximately, over your years?
                I haven't seen them personally, but
3
           Α.
     certainly every parcel map processed through the City
4
     of Las Vegas since January of 2004, yes.
5
           Q. Now, you mentioned that you, of course,
6
7
     are reviewing the applicants' submission to the City
8
     and to its 19, you know, different parts to review
     this. Agreed?
9
           A. Agreed.
10
           Q. And in the unique facts of our case, you
11
12
     have some additional reassurance in the sense that
     it's -- the submitting company for my clients was
13
     also a qualified surveyor at GCW; is that right?
14
15
                MR. BICE: Objection to form.
                THE WITNESS: Correct.
16
    BY MR. JIMMERSON:
17
18
           Q. Please tell me why that gives you comfort,
     who GCW is and what their role is, and then how it
19
     interplays with the City of Las Vegas' role and the
20
     City of Las Vegas' approval and release for
21
     recordation?
22
23
                MR. BICE: Objection to form.
                THE WITNESS: Well, of course, anyone
24
     submitting a map to the entity has to engage a
25
  Envision Legal Solutions (702) 805-4800
                                                      Page: 56
```

25577

professional land surveyor that is licensed by the
state licensing board, and that license guarantees
that the licensee, the professional land surveyor,
has a minimum professional competency.
Some firms submit more maps than others.
There are many professional land surveyors who never
submit a map or limit their practice specifically to
construction staking, for example, layout.
GCW puts a great number of maps through
the system. I would hesitate to, you know, go on
record as saying that one firm is better than
another, one professional land surveyor is better
than another.
BY MR. JIMMERSON:
Q. All right. This gentleman to my right is
man named Paul Burn. Do you know him?
A. I do.
Q. How do you know him?
A. I first met Paul through the Southern
Nevada Chapter of the Nevada Association of Land
Surveyors. And I think Paul was the president of the
Southern Chapter was it the year after?
MR. BURN: Before you.
THE WITNESS: He was my predecessor as
president of the association.

Deposition of Alan Reikki

	beposition of Alan Neikki
1	Q. Why would it be an irritation?
2	A. Well, not knowing the reason for the lines
,	that were being drawn by the maps and I have seen
1	situations where developers began a mapping process,
5	changed their mind, changed their product, and came
5	back in and filed another map, changed their mind
7	again, or sold a portion off because of financial
3	purposes, and then came back in with another map.
9	And you have to remember that the City of
0	Las Vegas collects a very, very nominal fee to check
1	these maps. It's just irritating to see another map
2	come in when you've just barely finished looking at
3	the last one.
4	Q. All right. So your only issue would just
5	be the time and expense that it would take the City
6	to process each successive map?
7	A. Yes.
8	Q. In this particular case, have you obtained
9	any form of beneficiary statement from the property
0	owner?
ı	A. I believe at the time of the signing and
2	release of the map, there was a beneficiary
3	statement.
4	Q. Do you recall who had signed it?
5	A. I believe it was a company, something like

ROR024147

25579

	PNC or N it was a series of initials. It was an			
	LLC that had a beneficiary interest in the property.			
	Q. And you received that before you released			
	the map?			
	A. Yes, sir.			
	Q. And that would be docketed where in the			
	City's records on the date it was received?			
ř.	A. It's in the survey we have a copy of			
	the original document. I believe the original			
,	document is required for recording at the Clark			
L	County Recorder's office. So we insist on seeing the			
	original beneficiary statement, as well as a			
	subdivision guarantee. We make a copy of it for our			
	records.			
	Q. So you have that in your mapping file that			
	you just described?			
7	A. Yes, sir.			
3	Q. Do you have any other than just that one?			
	A. No, there was just the one beneficiary			
	statement listed on the subdivision guarantee.			
	Q. I wrote this down. Tell me if I got this			
	wrong. Did you say that a tentative map is for			
	planning purposes?			
1	A. Yes, planning and entitlements, I believe			
5	Q. Okay. And then a final map is just a			

ſ	BY MR. BYRNES:			
2	Q. Right.			
	Now, somebody comes to or	a landowner		
	decides in lot number 1, I want to put	40 houses on		
5	the west 10 acres of lot number 1. And I come to the			
6	City with a subdivision, with a tentative map,			
7	showing 40 acres only on the west 10 acres.			
8	Would the City accept that?			
9	A. In other words, a tentative	map that only		
0	covered a portion of Lot 1?			
1	Q. Yes.			
2	A. No.			
3	Q. What would the City make you	do?		
4	A. They would make you do a par	cel map to		
5	create that boundary.			
6	Q. So you create a boundary div	iding lot		
7	number 1 in half?			
8	A. Uh-huh.			
9	Q. And then you would accept the	e 10-acre lot.		
0	A. Then we would accept the ten	tative map		
1	that covered the west 10 acres.			
2	Q. And that wouldn't be serial	mapping?		
3	A. No.			
4	Q. Or wouldn't violate the law?			
5	A. No.			

1	shown you here today, to get a building permit, you
2	would have to go to a tentative map/final map
3	process, agreed?
4	A. I don't think a tentative map or final map
5	process is part of the requirements for the building
6	permit.
7	If the zoning was appropriate and they
8	wanted to put a gas station on the corner, I suppose
9	they could. But that would have been true for the
10	entire golf course parcel to begin with. Anything
11	that they could have done with the original four lots
12	in the golf course, they could do today. But again,
13	I I'm not aware of those criteria.
14	Q. All right. But to follow up again, I'm
15	trying to get specific to my clients.
16	Their desire to build residential housing
17	would require, at some point, their submission of a
18	tentative map and final map or a final map?
19	MR. BICE: Objection to form.
20	THE WITNESS: Unless they wanted to build
21	eight 50-, 60-, 70-, 80-, 90-acre home sites.
22	BY MR. JIMMERSON:
23	Q. Was there ever any intention or
24	information you've acquired from my client that they
25	wanted to build eight 50-, 60-, 70-, 80-, or 90-acre



ROR024151

Please refer to the sources listed for complete information regarding the following questions.

- Where can I find information regarding mapping requirements?
   Where do I submit a Tentative Map (TM), Final Map (FM), Parcel Map (PM) or Boundary Line Adjustment (BLA) application? Where do I submit mylars?
- Do map applications require a public hearing for approval?
  - What type of map is required to subdivide a lot?
- 5) What are the differences between an Amended map, a Reversionary map and a Merger and Re-subdivision map? What is a Certificate of Amendment?
- 6) How do I submit an Amended or Reversionary (FM or PM) map?
- 7) How long does it take to review a FM?
- How long does it take to review a PM? 8)
- 9) How long does it take to review a BLA?
- 10) When does a TM expire? Can the expiration date of a TM be extended?
- 11) What happens when a TM expires? 12) When does a PM expire?
- 13) Can the FM name be different from the TM name? What if there is to be a series of FMs based on a single TM?
- 14) Do PMs and BLAs need to be named? If so, how is the name determined?
- 15) What is a BLA?
- 16) Can a parcel without access to a public street (i.e. a "land-locked" parcel) be created with a map?
   17) When subdividing a parcel, what other issues should be considered?
- 18) What are the fees involved for each type of map?
- 19) If a FM / PM / BLA technical review is denied, do I have to submit a new application and start over?
- 20) Who do I contact if I have additional questions?

1) Where can I find information regarding mapping requirements?

- a) General mapping information and requirements may be found in:
   i) NRS Chapter 278: <u>http://www.leg.state.nv.us/nrs/nrs-278.html</u>
  - (ii)
  - LVMC Title 19 (Unified Development Code)
- b) Application checklists, Monument requirements, and required Certificates may be found in LVMC Title 19, Appendices A-E.
- c) Specific submittal requirements and application forms may be found on the City of Las Vegas website or by clicking here
- 2) Where do I submit a Tentative Map (TM), Final Map (FM), Parcel Map (PM) or Boundary Line Adjustment (BLA) application? Where do I submit mylars?
  - a) Initial applications for all maps are submitted at the front counter for the Department of Planning, at the Development Services Center (333 N. Rancho Drive, first floor), and the materials are then distributed to the appropriate departments for review. A pre-application meeting is required prior to submission of a TM, but not for a FM, PM or BLA.
  - b) Mylars for FMs and PMs are submitted to the Department of Building and Safety Land Development, and then routed to appropriate departments for review
  - Mylars for BLAs are submitted directly to the Department of Planning, and are then routed to the Department C) of Public Works - Survey for review.
- 3) Do map applications require a public hearing for approval?
   a) Only a TM map application will require a public hearing. Final action on the TM will be taken at the Planning Commission, unless the decision is appealed to City Council within seven days, or City Council requests that the map application be heard at a council meeting. A pre-application meeting is required prior to TM submittal. b) FMs, PMs and BLAs are reviewed administratively.

### 4) What type of map is required to subdivide a lot?

a) A PM may be used to create four or fewer lots for purposes of sale, transfer or development. No TM is required.

b) A FM may be used to create more than four lots, or a one-lot commercial subdivision. A TM is required. [LVMC Title 19.16.040, NRS 278]

Updated 03/28/16

ROR024152



- 5) What are the differences between a Reversionary map, a Merger and Re-subdivision map, and an Amended map? What is a Certificate of Amendment?
  - a) A Reversionary map is submitted to revert a previously subdivided parcel or multiple contiguous parcels into raw acreage. If contiguous parcels are involved, the intervening property lines are removed. It may be a PM or FM, depending on the type of map that was previously recorded for the parcel(s) involved.
  - b) A Merger and Re-subdivision map may be either a parcel map or final map, and is submitted to simultaneously merge contiguous parcels and then re-subdivide the acreage into one or more lots (see #4, above, for type of map required).
  - An Amended map is submitted to correct an error or omission on a recorded map, if the correction changes c) the physical location of any survey monument, property line or boundary line. It may be a PM or FM, depending on the type of map to be corrected, [NRS 278]
  - d) A Certificate of Amendment may be submitted to correct an error or omission on a recorded map, if the correction does not change the physical location of any survey monument, property line or boundary line. The Certificate of Amendment is submitted directly to the City Surveyors office. [NRS 278]

#### 6) How do I submit an Amended or Reversionary (FM or PM) map?

a) Submittal requirements and review times are the same as for any other FM or PM. The type of map required (FM or PM) depends on the type of map that was previously recorded.

#### 7) How long does it take to review a FM?

- a) Upon submittal of a FM, a determination of completeness must be made within 5 working days, and the map is
- then accepted for review, or denied until all required materials are submitted.
  b) Upon acceptance of a FM, a technical review is conducted to determine whether the map conforms to the approved TM, NRS Chapter 278, LVMC Title 19 and any applicable case files (i.e. a Site Development Review). The technical review must occur within a 30 day period following the initial determination that an application is complete. The review period does not apply if the FM is referred or appealed to the Planning
- Commission. The review period may also be walved by the subdivider. After technical review approval, FM mylars may be submitted for review. The review period for mylar submittal Is 10 days. The review period does not apply if the FM is referred or appealed to the Planning commission. The review period may also be waived by the subdivider.

[LVMC Title 19.16.060]

#### 8) How long does it take to review a PM?

a) Upon acceptance of a PM, a lechnical review is conducted to determine whether the map conforms to NRS Chapter 278, LVMC Title 19 and any applicable case files (i.e. a Site Development Review). The technical review must occur within a 45 day period. The review period may be waived by the subdivider. ILVMC Title 19.16.040; NRS 278]

### 9) How long does it take to review a BLA?

a) On average, BLAs take less than 30 days for a technical review (a maximum time period is not set by either NRS 278 or LVMC Title 19).

#### 10) When does a TM expire? Can the expiration date of a TM be extended?

- a) If no FM is recorded within the initial four years after approval, the TM expires, and no extension of time is permitted.
- b) If a series of FMs are to be recorded based on a single TM (i.e. multiple units, pods, phases, etc.), the first map in the series <u>must</u> be recorded within the initial 4-year period, or the TM expires. Subsequent maps must record within two years of the date of recordation of the most recently recorded FM.
- A single two-year extension may be granted to any one of the series of FMs (with the exception of the initial c) FM, as stated in "a" above), subject to an application for an Extension of Time (EOT) submitted prior to expiration of the TM.
- d) If a TM is approved that is based on an approved Site Development Plan Review (SDR), and the SDR is allowed to expire prior to recordation of a FM, then the TM expires concurrent with the SDR. For residential subdivisions with an approved SDR, recordation of the FM exercises the SDR. Recordation of the FM does not exercise an SDR for a commercial development.

[LVMC Title 19.16.050]

#### Updated 03/28/16

ROR024153

## 25585

#### 11) What happens when a TM expires?

ġ

 a) Approval of a new TM application is required, even if nothing will change from the previously approved map.
 b) If a FM has been submitted based on a TM, but has not been recorded when the TM it is based on expires, the submitted FM is void. Once a new TM is approved, a new FM application may be accepted for review, based on the conditions of approval for the new TM. [LVMC Title 19.16.050]

#### 12) When does a PM expire?

a) A PM expires if it is not recorded within one year of the approval date by the City of Las Vegas.

[LVMC Title 19.16.040]

13) Can the FM name be different from the TM name? What if there is to be a series of FMs based on a single TM<sub>2</sub>

- a) No. The name of the FM must match the name of the approved TM <u>exactly</u>.
  b) If a project is to be developed with a series of FMs based on the same TM, then each FM shall also receive an appropriate secondary unit/phase designation, i.e. if the TM is named Spring Mountain Ranch, then the first FM in the series would be named Spring Mountain Ranch, Unit 1; the second would be named Spring Mountain Ranch, Unit 2, etc.

### 14) Do PMs and BLAs need to be named? If so, how is the name determined?

a) For administrative purposes, all maps require a name. Names for PMs and BLAs are usually based on a project/owner name or location (i.a. Smith PM, Jones-Johnson BLA, 123 Las Vegas Blvd PM, etc.), and may be selected by the applicant.

15) What is a BLA?

- a) A BLA is an adjustment to a boundary line between two or more property owners. Although considered as a single application with a single fee, an Application form and Deeds for each affected property/owner must be completed and submitted with the corresponding map application.
- b) A BLA <u>cannot</u> be used to create a new parcel.

ÍNRS 2781

#### 16) Can a parcel without access to a public street (i.e. a "land-locked" parcel) be created with a map?

a) No, All lots or parcels shall have frontage upon a public street; provided however, that lots within a recorded subdivision or Parcel Map may provide access to a public street by way of a commonly owned private street or a private access easement.

[LVMC Title 19.06.030, 19.08.030]

#### 17) When subdividing a parcel, what other issues should be considered?

- a) All development standards in LVMC Title 19 (Unified Development Code) or other applicable Master Plan must be met, including minimum lot size, minimum lot width, setbacks (for existing structures) and maximum lot coverage (as applicable).
- No buildings, structures or utilities that will service multiple lots are permitted to cross a lot line, i.e. sewer b) service, water, etc. shall be provided independently to each lot. Easements may be required as part of the map for the provision of utilities, drainage, sewer service, shared access and/or shared parking.
- All required trails, as depicted in the Las Vegas Master Plan Transportation Trails and Recreational Trails c) Elements, shall be indicated on submitted map applications.
- [LVMC Title 19]

#### 18) What are the fees involved for each type of map?

- a) Fees for all Planning applications may be found on the City of Las Vegas website or by clicking here.
- b) Additional review fees may be assessed at the time of mylar submittal; contact the Department of Building and Safety - Land Development at (702) 229-6251 for more information.

19) If a FM / PM / BLA technical review is denied, do | have to submit a new application and start over?

a) No. If a technical review is denied, a revised map may be submitted with corrections completed based on the technical review. The map will then be reviewed again, and the process will continue. Additional focs may apply for multiple reviews.

Updated 03/28/16

ROR024154



.

1

20) Who do I contact if I have additional questions?
a) Department of Planning at (702) 229-6301.
b) Department of Building and Safety - Land Development at (702) 229-6251.
c) Department of Public Works - Development Coordination at (702) 229-6578.
d) Department of Public Works - Survey at (702) 229-6517.
e) Additional Information is also available online at:

i) <u>http://www.lasvegasneyada.gov/</u> and
ii) <u>http://www.lagv.state.ny.us/nrs/nrs-278.html.</u>

25587

Updated 03/28/16

ROR024155

94° F

LASVEGASNEVADA.GOV

I'M A LOCAL


THINGS TO DO

OUR CITY

DDING BUSINESS

## **PLANNING FORMS**

Home / Doing Business / Business Forms / Planning Forms



### Having trouble viewing PDF files?

Right-click on the link to the PDF and choose Save link as... or Save target as... Open the downloaded pdf from your desktop. Some forms below may not be viewable on mobile devices.

### Using Google Chrome for Desktop

Type "chrome://plugins" into the address bar and press Enter. Then click "Disable" under the "Chrome PDF Viewer" plugin. Return to the forms page and click the desired pdf link again.

### Land Use & Project Development Application Forms

- Labels Request Form
- Public Records Request Form
- Justification Letter
- PreApplication Conference Request Form
- Application Form
- Statement of Financial Interest (required for all applications)

https://www.lasvegasnevada.gov/portal/faces/wcnav\_externalld/bf-planning-forms?\_adf.ctrl-state=1bf9abpl8x\_49&\_afrLoop=36509980289909855

1/4

ROR024156

## 25588

		ning Forms		
	DINA/Project of Regional Significance Forr     4 F     5			
	<ul> <li>Mapping FAQs</li> </ul>	I'M A LOCAL		
	<ul> <li>Planning Comments</li> </ul>			
1	Administrative Permits	THINGS TO DO		
•	<ul> <li>Commercial Addressing Information</li> <li>Apartment Addressing Information</li> <li>Address Change Requirements</li> <li>Administrative Deviation Submittal Require</li> <li>Boundary Line Adjustment</li> <li>Conditional Use Verification</li> </ul>			
	<ul> <li>Final Map Technical Review Submittal Requ</li> </ul>	LIFEDENELSUSINESS		
	<ul> <li>Minor Deviation</li> <li>Minor Modification</li> <li>Model Home Submittal Requirements</li> </ul>	CONNECT		
	Nonconforming Sign Registration			17.1
	<ul> <li>Open Air Vendor Submittal Requirements</li> <li>Parcel Map Submittal Requirements PM C</li> </ul>	anddict	ρ	1
	<ul> <li>Subdivision Addressing Residential Submit</li> <li>Temporary Commercial Permit Submittal Requirem</li> <li>Temporary Sign Permit Submittal Requirem</li> <li>Wireless Communications Facility</li> </ul>	tal Requirements Requirements	I Want To	
	<ul> <li>Subdivision Addressing Residential Submit</li> <li>Temporary Commercial Permit Submittal Requirem</li> <li>Temporary Sign Permit Submittal Requirem</li> </ul>	tal Requirements equirements nents	I Want To	
	<ul> <li>Subdivision Addressing Residential Submit</li> <li>Temporary Commercial Permit Submittal R</li> <li>Temporary Sign Permit Submittal Requirem</li> <li>Wireless Communications Facility</li> </ul>	tal Requirements Requirements nents I Requirements	I Want To	
	<ul> <li>Subdivision Addressing Residential Submit</li> <li>Temporary Commercial Permit Submittal R</li> <li>Temporary Sign Permit Submittal Requirem</li> <li>Wireless Communications Facility</li> <li>Planning Commission Application Submittal</li> <li>Annexation Submittal Requirements <ul> <li>Petition for Annexation</li> <li>Extension of Time Submittal Requirements</li> <li>General Plan Amendment</li> <li>Major Deviation</li> </ul> </li> </ul>	tal Requirements Requirements nents I Requirements	I Want To	
	<ul> <li>Subdivision Addressing Residential Submit</li> <li>Temporary Commercial Permit Submittal Requirem</li> <li>Temporary Sign Permit Submittal Requirem</li> <li>Wireless Communications Facility</li> <li>Planning Commission Application Submittal</li> <li>Annexation Submittal Requirements <ul> <li>o Petition for Annexation</li> <li>Extension of Time Submittal Requirements</li> <li>General Plan Amendment</li> <li>Major Deviation</li> </ul> </li> </ul>	tal Requirements Requirements nents I Requirements	I Want To	
	<ul> <li>Subdivision Addressing Residential Submit</li> <li>Temporary Commercial Permit Submittal Requirem</li> <li>Wireless Communications Facility</li> <li>Planning Commission Application Submittal</li> <li>Annexation Submittal Requirements <ul> <li>Petition for Annexation</li> <li>Extension of Time Submittal Requirements</li> <li>General Plan Amendment</li> <li>Major Modification</li> <li>Master Sign Plan Submittal Requirements</li> </ul> </li> </ul>	tal Requirements equirements nents I Requirements	I Want To	
	<ul> <li>Subdivision Addressing Residential Submit</li> <li>Temporary Commercial Permit Submittal Requirem</li> <li>Wireless Communications Facility</li> <li>Planning Commission Application Submittal</li> <li>Annexation Submittal Requirements <ul> <li>o Petition for Annexation</li> </ul> </li> <li>Extension of Time Submittal Requirements</li> <li>General Plan Amendment</li> <li>Major Deviation</li> <li>Master Sign Plan Submittal Requirements</li> <li>Review of Conditions Submittal Requirements</li> </ul>	tal Requirements equirements nents I Requirements	I Want To	
	<ul> <li>Subdivision Addressing Residential Submitt</li> <li>Temporary Commercial Permit Submittal Requirem</li> <li>Temporary Sign Permit Submittal Requirem</li> <li>Wireless Communications Facility</li> <li>Planning Commission Application Submittal</li> <li>Annexation Submittal Requirements <ul> <li>o Petition for Annexation</li> <li>Extension of Time Submittal Requirements</li> <li>General Plan Amendment</li> <li>Major Deviation</li> <li>Master Sign Plan Submittal Requirements</li> <li>Review of Conditions Submittal Requirements</li> <li>Rezoning Submittal Requirements</li> </ul> </li> </ul>	tal Requirements equirements nents I Requirements	I Want To	
	<ul> <li>Subdivision Addressing Residential Submit</li> <li>Temporary Commercial Permit Submittal Requirem</li> <li>Wireless Communications Facility</li> <li>Planning Commission Application Submittal</li> <li>Annexation Submittal Requirements <ul> <li>Petition for Annexation</li> <li>Extension of Time Submittal Requirements</li> <li>General Plan Amendment</li> <li>Major Modification</li> <li>Master Sign Plan Submittal Requirements</li> <li>Review of Conditions Submittal Requirements</li> <li>Site Development Plan Review Submittal Requirements</li> </ul> </li> </ul>	tal Requirements Requirements I Requirements I Requirements ents Requirements	I Want To	
	<ul> <li>Subdivision Addressing Residential Submit</li> <li>Temporary Commercial Permit Submittal Requirem</li> <li>Temporary Sign Permit Submittal Requirem</li> <li>Wireless Communications Facility</li> <li>Planning Commission Application Submittal</li> <li>Annexation Submittal Requirements <ul> <li>o Petition for Annexation</li> </ul> </li> <li>Extension of Time Submittal Requirements</li> <li>General Plan Amendment</li> <li>Major Deviation</li> <li>Master Sign Plan Submittal Requirements</li> <li>Review of Conditions Submittal Requirements</li> <li>Site Development Plan Review Submittal Requirements</li> </ul>	tal Requirements equirements nents I Requirements ents ents Requirements	I Want To	
	<ul> <li>Subdivision Addressing Residential Submitt</li> <li>Temporary Commercial Permit Submittal Requirem</li> <li>Temporary Sign Permit Submittal Requirem</li> <li>Wireless Communications Facility</li> <li>Planning Commission Application Submittal</li> <li>Annexation Submittal Requirements <ul> <li>o Petition for Annexation</li> </ul> </li> <li>Extension of Time Submittal Requirements</li> <li>General Plan Amendment</li> <li>Major Deviation</li> <li>Master Sign Plan Submittal Requirements</li> <li>Review of Conditions Submittal Requirements</li> <li>Site Development Plan Review Submittal Requirement</li> <li>Special Use Permit Submittal Requirement</li> <li>Street Name Change Submittal Requirement</li> </ul>	tal Requirements equirements nents I Requirements ents ents Requirements	I Want To	
	<ul> <li>Subdivision Addressing Residential Submit</li> <li>Temporary Commercial Permit Submittal Requirem</li> <li>Temporary Sign Permit Submittal Requirem</li> <li>Wireless Communications Facility</li> <li>Planning Commission Application Submittal</li> <li>Annexation Submittal Requirements <ul> <li>o Petition for Annexation</li> </ul> </li> <li>Extension of Time Submittal Requirements</li> <li>General Plan Amendment</li> <li>Major Deviation</li> <li>Master Sign Plan Submittal Requirements</li> <li>Review of Conditions Submittal Requirements</li> <li>Site Development Plan Review Submittal Requirements</li> </ul>	tal Requirements equirements nents I Requirements ents ents Requirements	I Want To	

ROR024157



ROR024158

#### NRS: CHAPTER 278 - PLANNING AND ZONING

(b) The board of adjustment, if the governing body has created a board of adjustment pursuant to <u>NRS 278.270</u>;
 (c) A hearing examiner, if the governing body has appointed a hearing examiner pursuant to <u>NRS 278.262</u>; or
 (d) Any other person appointed or employed by the governing body who is authorized to make administrative decisions

(d) Any other person appointed of employed by the governing bedy in governing bedy in a governing bedy in a governing bedy. In a county whose population is 700,000 or more, a person shall be deemed to be aggreeved under an ordinance adopted pursuant to this subsection if the person appeared, either in person, through an authorized representative or in writing, before a person or entity described in paragraphs (a) to (d), inclusive, on the matter which is the subject of the decision.

2. Except as otherwise provided in NRS 278.310, an ordinance adopted pursuant to subsection 1 must set forth, without limitation:

limitation:

(a) The period within which an appeal must be filed with the governing body.
(b) The procedures pursuant to which the governing body will hear the appeal.
(c) That the governing body may affirm, modify or reverse a decision.
(d) The period within which the governing body must render its decision except that:

(1) In a county whose population is 700,000 or more, that period must not exceed 45 days.
(2) In a county whose population is less than 700,000, that period must not exceed 60 days.
(e) That the decision of the governing body will be guided by the statement of purpose underlying the regulation of the improvement of land expressed in <u>NRS 278.020</u>.
(g) That the governing body may charge the appellant a fee for the filing of an appeal.

3. In addition to the requirements set forth in subsection 2, in a county whose population is 700,000 or more, an ordinance adopted pursuant to subsection 1 must: adopted pursuant to subsection 1 must:

(a) Set forth procedures for the consolidation of appeals; and
 (b) Prohibit the governing body from granting to an aggrieved person more than two continuances on the same matter, unless the governing body determines, upon good cause shown, that the granting of additional continuances is waranted.

4. Any person who:
(a) Has appealed a decision to the governing body in accordance with an ordinance adopted pursuant to subsection 1; and
(b) Is aggreeved by the decision of the governing body,
imay appeal that decision to the district court of the proper county by filing a petition for judicial review within 25 days after the date of filing of notice of the decision with the clerk or secretary of the governing body, as set forth in <u>NRS 278.0235</u>.
5. As used in this section, "person" includes the Armed Forces of the United States or an official component or representative themeof

thereof.

(Added to NRS by 2001, 2803; A 2003, 1734; 2007, 354; 2011, 1193)

#### DIVISIONS OF LAND

#### Subdivision of Land: General Provisions

NRS 278.320 "Subdivision" defined; exemptions for certain land. 1. "Subdivision" means any land, vacant or improved, which is divided or proposed to be divided into five or more lots, parcels, ites, units or plots, for the purpose of any transfer or development, or any proposed transfer or development, unless exempted by one of the following provisions: (a) The term "subdivision" does not apply to any division of land which is subject to the provisions of <u>NRS 278.471</u> to <u>278.4725</u>,

inclusive.

(b) Any joint tenancy or tenancy in common shall be deemed a single interest in land.
(c) Unless a method of disposition is adopted for the purpose of evading this chapter or would have the effect of evading this chapter, the term "subdivision" does not apply to:

(1) Any division of land which is ordered by any court in this State or created by operation of law;
(2) A lien, mortgage, deed of tust or any other security instrument;

(3) A security or unit of interest in any investment trust regulated under the laws of this State or any other interest in an investment entity;

(4) Cemetery lots; or
(5) An interest in oil, gas, minerals or building materials, which are now or hereafter severed from the surface ownership of real property.

2. A common-interest community consisting of five or more units shall be deemed to be a subdivision of land within the meaning of this section, but need only comply with <u>NRS 278.326</u> to <u>278.460</u>, inclusive, and <u>278.473</u> to <u>278.490</u>, inclusive.
 3. The board of county commissioners of any county may exempt any parcel or parcels of land from the provisions of <u>NRS</u>

3. The board of county commissioners of any county may exempt any parcel or parcels of land from the provisions of <u>NRS</u> 278.010 to 278.630, inclusive, if:

(a) The land is owned by a milroad company or by a nonprofit corporation organized and existing pursuant to the provisions of <u>Chapter 81</u> or 82 of NRS which is an immediate successor in title to a milroad company, and the land was in the past used in connection with any railroad operation; and
(b) Other persons now permanently reside on the land.
4. Except as otherwise provided in subsection 5, this chapter, including, without limitation, any requirements relating to the adjustment of boundary lines or the filing of a parcel map or record of survey, does not apply to the division, exchange or transfer of land for agricultural purposes if each parcel resulting from such a division, exchange or transfer.
(a) Is 10 acres or more in size, unless local zoning laws require a larger minimum parcel size, in which case each parcel resulting from the division, exchange or transfer.
(b) Has a zoning classification that is consistent with the designation in the master plan, if any, regarding land use for the parcel;
(c) Can be described by reference to the standard subdivisions used in the United States Public Land Survey System;
(d) Qualifies for agricultural use assessment under <u>NRS 361A.100</u> to <u>361A.160</u>, inclusive, and any regulations acopted pursuant thereto; and

thereto; and (e) Is accessible:

By way of an existing street, road or highway;
 Through other adjacent lands owned by the same person; or
 By way of an easement for agricultural purposes that was granted in connection with the division, exchange or transfer.

https://www.leg.state.nv.us/NRS/NRS-278.html

ROR024159

25591

43/78

#### NRS: CHAPTER 278 - PLANNING AND ZONING

5. The exemption from the provisions of this chapter, which exemption is set forth in subsection 4, does not apply with respect to any parcel resulting from the division, exchange or transfer of agricultural lands if:

(a) Such resulting from the division, exchange of transfer of agricultural fands in: (a) Such resulting parcel ceases to qualify for agricultural use assessment under <u>NRS 361A.100</u> to <u>361A.160</u>, inclusive, and any regulations adopted pursuant thereto; or (b) New commercial buildings or residential dwelling units are proposed to be constructed on the parcel after the date on which the division, exchange or transfer took place. The provisions of this paragraph do not prohibit the expansion, repair, reconstruction, removation or replacement of preexisting buildings or dwelling units that are: (1) Dilapidated.

Dilapidated;
 Dangerous;
 At risk of bein
 Damaged or of

At risk of being declared a public nuisance; Damaged or destroyed by fire, flood, earthquake or any natural or man-made disaster; or

(5) Otherwise in need of expansion, repair, reconstruction, renovation or replacement.
 [18.1:110:1941; added 1947, 834; 1943 NCL § 5063.17a]—(NRS A 1971, 938; 1973, 1336; 1975, 6, 1178, 1563; 1977, 1495; 1979, 1498; 1991, 582, 1312, 1318; 2003, 974; 2007, 563; 2013, 3224)

NRS 278.325 Mapping for industrial or commercial development; restriction on sale of parcel for residential use; requirements for creating boundary by conveyance.

 If a subdivision is proposed on land which is zoned for industrial or commercial development, neither the tentative nor the final map need show any division of the land into lots or parcels, but the streets and any other required improvements are subject to the requirements of <u>NRS 278.010</u> to <u>278.630</u>, inclusive.
 No parcel of land may be sold for residential use from a subdivision whose final map does not show a division of the land into lots.

lots.

Iots.
3. Except as otherwise provided in subsection 4, a boundary or line must not be created by a conveyance of a pareel from an industrial or commercial subdivision unless a professional land surveyor has surveyed the boundary or line and set the monuments. The surveyor shall file a record of the survey pursuant to the requirements set forth in <u>NRS 625.340</u>. Any conveyance of such a parcel must contain a legal description of the parcel that is independent of the record of survey.
4. The provisions of subsection 3 do not apply to a boundary or line that is created entirely within an existing industrial or commercial building. A certificate prepared by a professional engineer or registered architect certifying compliance with the applicable law of this State in effect at the time of the preparation of the certificate and with the building code in effect at the time the building was constructed must be attached to any document which proposes to subdivide such a building.
5. A certificate prepared pursuant to subsection 4 for a building located in a county whose population is 700,000 or more must be reviewed, approved and signed by the building official having jurisdiction over the area within which the building is situated. (Added to NRS by <u>1969, 723; A 1993, 2560; 2005, 2668; 2007, 2922; 2011, 1194; 2013, 3226</u>)

NRS 278.326 Local ordinances governing improvements, mapping, accuracy, engineering and related subjects.

1. Local subdivision ordinances shall be enacted by the governing body of every incorporated city and every county, prescribing regulations which, in addition to the provisions of <u>NRS 278.010</u> to <u>278.630</u>, inclusive, govern matters of improvements, mapping, accuracy, engineering and related subjects, but shall not be in conflict with <u>NRS 278.010</u> to <u>278.630</u>, inclusive.
2. The subdivider shall comply with the provisions of the appropriate local ordinance before the final map is approved. [23:110:1941; 1931 NCL § 5063.22]—(NRS A <u>1973, 1769; 1977, 1500; 2013, 3226</u>)

NRS 278.327 Approval of map does not preclude further division. Approval of any map pursuant to the provisions of <u>NRS</u> <u>278.010</u> to <u>278.630</u>, inclusive, does not in itself prohibit the further division of the lots, parcels, sites, units or plots described, but any such further division shall conform to the applicable provisions of those sections.

(Added to NRS by 1975, 1562; A 1977, 1496; 2013, 3227)

NRS 278.328 Final action by planning commission on tentative map and final map: Authorization; appeal. The governing body may, by ordinance, authorize the planning commission to take final action on a tentative map and a final map. Any person aggrieved by the commission's action may appeal the commission's decision in accordance with the ordinance adopted pursuant to NRS 278.3195. (Added to NRS by 1987, 658; A 1997, 2424; 2001, 2808)

NRS 278.329 Relief from requirement to dedicate certain easements. A governing body or its authorized representative may relieve a person who proposes to divide land pursuant to <u>NRS 278.360</u> to <u>278.460</u>, inclusive, or <u>278.471</u> to <u>278.4725</u>, inclusive, from the requirement to dedicate easements to public utilities that provide gas, electric, telecommunications, water and sewer services and any video service providers pursuant to paragraph (d) or (e) of subsection 9 of <u>NRS 278.372</u> or paragraph (e) or (d) of subsection 4 of <u>NRS 278.472</u> if the person demonstrates to the public body or its authorized representative that there is not an essential nexus to the public purpose for the dedication and the dedication is not roughly proportional in nature and extent to the impact of the proposed development. (Added to NRS by <u>2003.2345</u>; A <u>2007.1379</u>)

#### Subdivision of Land: Tentative Maps

NRS 278.330 Preparation of tentative map; filing and distribution of copies; action by planning commission.

 The initial action in connection with the making of any subdivision is the preparation of a tentative map.
 The subdivider shall file copies of the map with the planning commission or its designated representative, or with the clerk of the governing body if there is no planning commission, together with a filing fee in an amount determined by the governing body.
 The commission, its designated representative, the clerk or other designated representative of the governing body or, when authorized by the governing body, the subdivider or any other appropriate agency shall distribute copies of the map and any accompanying data to all state and local agencies and persons charged with reviewing the proposed subdivision.
 If there is no planning commission, the clerk of the governing body shall submit the tentative map to the governing body at its next regular meeting.

its next regular meeting.

(a) In a county whose provided by subsection 6, if there is a planning commission, it shall:
(a) In a county whose population is 700,000 or more, within 45 days; or
(b) In a county whose population is less than 700,000, within 60 days,

https://www.leg.state.nv.us/NRS/NRS-278.html

44/78

ROR024160

25592

#### NRS: CHAPTER 278 - PLANNING AND ZONING

after accepting as a complete application a tentative map, recommend approval, conditional approval or disapproval of the map in a written report filed with the governing body.
 6. If the governing body has authorized the planning commission to take final action on a tentative map, the planning commission shall:

(a) In a county whose population is 700,000 or more, within 45 days; or
 (b) In a county whose population is less than 700,000, within 60 days,
 → after accepting as a complete application a tentative map, approve, conditionally approve or disapprove the tentative map in the manner provided for in <u>NRS 278,349</u>. The planning commission shall file its written decision with the governing body.
 [21:110:1941; 1931 NCL § 5063.20]—(NRS A 1971, 1207; 1973, 1829; 1977, 647, 1496; 1979, 58; 1987, 658; 1993, 2561; 1997, 2424; 2001, 1967, 2808; 2003, 975; 2011, 1194)

NRS 278.335 Review of tentative map by agencies of State; reviews and inspections by district board of health. 1. A copy of the tentative map must be forwarded by the planning commission or its designated representative, or if there is no planning commission, the clerk or other designated representative of the governing body, for review to: (a) The Division of Water Resources and the Division of Environmental Protection of the State Department of Conservation and Natural Resources; (b) The district heart of health entire for the Division of Environmental Protection of the State Department of Conservation and

Natural Resources;
(b) The district board of health acting for the Division of Environmental Protection pursuant to subsection 2; and
(c) If the subdivision is subject to the provisions of <u>NRS 704,6672</u>, the Public Utilities Commission of Nevada.
2. In a county whose population is 100,000 or more, if the county and one or more incorporated cities in the county have established a district board of health, the authority of the Division of Environmental Protection to review and certify proposed subdivisions and to conduct construction or installation inspections under this section shall consider all the requirements of the district board of health, which conducts reviews and inspections under this section shall consider all the requirements of the district board of health which conducts reviews and inspections under this section shall consider all the requirements of the district board of health which conducts reviews and inspections under this section shall consider all the requirements of the district board of health.

law concerning sewage disposal, water pollution, water quality and water supply facilities. At least four times annually, the district board of health shall notify the Division of Environmental Protection which subdivisions met these requirements of law and have

bear der lieft is shart northy the Division of Environmental Protection when subdivisions net these requirements of naw and nave been certified by the district board of health.
4. The State is not chargeable with any expense incurred by a district board of health acting pursuant to this section.
5. Each reviewing agency shall, within 15 days after the receipt of the tentative map, file its written comments with the planning commission or the governing body recommending approval, conditional approval or disapproval and stating the reasons therefor. (Added to NRS by 1977, 1497; A 1979, 704; 1987, 520; 1993, 2561; 1997, 1984; 2005, 559, 692)

NRS 278.340 Review by city of tentative map of subdivision proposed to be located within 1 mile of boundary of city. Except as otherwise provided in a comprehensive regional plan adopted pursuant to <u>NRS 278.026</u> to <u>278.029</u>, inclusive, whenever a subdivider proposes to subdivide any land within 1 mile of the boundary of a city, the planning commission of the county or its designated representative, or, if there is no planning commission, the clerk or other designated representative of the governing body of the county shall forward a copy of the tentative map to the planning commission of the city or, if there is no planning commission, the governing body of the city for review and comment. [19:110:1941; 1931 NCL § 5063.18]—(NRS A 1959, 499; <u>1973, 1768; 1993, 2562</u>)

NRS 278.345 Review by county of tentative map of subdivision proposed to be located within 1 mile of boundary of unincorporated area of county. Whenever a subdivider proposes to subdivide any land within an incorporated city in a county whose population is 100,000 or more, and the proposed subdivision is within 1 mile of the boundary of an unincorporated area of the county, the planning commission of the city or its designated representative, or, if there is no planning commission, the governing body of the city or its designated representative shall forward a copy of the subdivider's tentative map: 1. To the planning commission of the county for review and comment; or 2. If there is no planning commission of the county, to the clerk of the governing body of the county. The clerk shall submit the map to the governing body of the county at its next regular meeting for review and comment. (Added to NRS by 1963, 102; A <u>1969, 1539; 1973, 1768; 1979, 530; 1989, 1917; 1993, 2563</u>)

NRS 278.346 Tentative map to be forwarded to school board; acquisition or disposal of school site.
1. The planning commission or its designated representative or, if there is no planning commission, the clerk or other designated representative of the governing body shall, not more than 10 days after the tentative map is filed pursuant to the provisions of subsection 2 of <u>NRS 278.330</u>, forward a copy of the tentative map to the board of trustees of the school district within which the proposed subdivision is located. Within 15 days after receipt of the copy, the board of trustees or its designee shall, if a school site is needed within the area, notify the commission or governing body that a site is requested.
2. If the board of trustees requests a site:
(a) The subdivider shall excert as otherwise manufact in subsection 8 set wide a site of the circ which is described to the school site.

(a) The subdivider shall, except as otherwise provided in subsection 8, set aside a site of the size which is determined by the board.

(b) The subdivider and the board of trustees shall, except as otherwise provided in subsections 7 and 8, negotiate for the price of the site, which must not exceed the fair market value of the land as determined by an independent appraisal paid for by the board. 3. If any land purchased by the school district pursuant to the provisions of subsection 2 has not been placed in use as a school site at the end of 10 years from the date of purchase, the land must be offered to the subdivider or the successor in interest of the subdivider at a sale price equal to the fair market value of the land at the time of the offer, as determined by an independent appraisal raid for the subdivider or the successor in interest of the subdivider at a sale price equal to the fair market value of the land at the time of the offer, as determined by an independent appraisal raid for the price of the subdivider or the subdivider or the subdivider or the successor in interest of the subdivider of the fair market value of the land at the time of the offer, as determined by an independent appraisal raid for the subdivider or the subdiv

subdivider at a sale price equal to the fair market value of the land at the time of the offer, as determined by an independent appraisal paid for by the board.
4. If the subdivider or the successor in interest of the subdivider does not accept an offer made pursuant to the provisions of subsection 3 or 9, then the board of trustees may:
(a) Sell or lease such property in the manner provided in <u>NRS 277,050 or 393,220 to 393,320</u>, inclusive;
(b) Exchange such property in the manner provided in <u>NRS 277,050 or 393,326 to 393,3293</u>, inclusive; or
(c) Retain such property, if such retention is determined to be in the best interests of the school district.
5. Except as otherwise provided in subsection 6, when any land dedicated to the use of the public school system or any land purchased and used as a school site becomes unsuitable, undesirable or impractical for any school district in subsection 4.
6. Land dedicated under the provisions of former <u>NRS 116,020</u>, as it read before April 6, 1961, which the board of trustees determines is unsuitable, undesirable or subsection 7 successor or successors in interest of the dedicator.

https://www.leg.state.nv.us/NRS/NRS-278.html

45/78

ROR024161

25593

#### NRS; CHAPTER 278 - PLANNING AND ZONING

 Except as otherwise provided in subsection 8, in a county whose population is 100,000, or more but less than 700,000, the school district may purchase the site for a price negotiated between the subdivider and the board of trustees, which price must not exceed the lesser of

(a) The fair market value of the land at the time the tentative map was approved, as determined by an independent appraisal paid for by the board, plus any costs paid by the subdivider with respect to that land between the date the tentative map was approved and (b) The fair market value of the land on the date of purchase, as determined by an independent appraisal paid for by the board.
8. If, 5 years after the date on which the final map that contains the school site was approved, a school district has not purch

8. If, 5 years after the date on which the final map that contains the school site was approved, a school district has not purchased the site pursuant to the provisions of subsection 7, the subdivider need not continue to set aside the site pursuant to the provisions of subsection 2.

Subsection 2. 9. If, 10 years after the date on which the final map that contains the school site was approved, construction of a school at the school site has not yet begun, the land purchased by the school district pursuant to subsection 7 must be offered to the subdivider or the successor in interest of the subdivider at a sale price equal to the fair market value of the land at the time of the offer, as determined by an independent appraisal paid for by the board. (Added to NRS by <u>1977, 1499; A 1993, 2563; 2009, 1234; 2011, 1195</u>)

NRS 278.347 Review of tentative map by general improvement district. When any subdivider proposes to subdivide land, any part of which is located within the boundaries of any general improvement district organized or reorganized pursuant to <u>chapter</u> <u>318</u> of NRS, the planning commission or its designated representative, or, if there is no planning commission, the clerk or other designated representative of the governing body shall file a copy of the subdivider's tentative map with the board of trustees and the planning commission or governing body. The planning commission or governing body shall take any such comments into consideration before approving the tentative map. (Added to NRS by <u>1977, 424;</u> A <u>1993, 2564</u>)

NRS 278.348 Review of tentative map by irrigation district in county whose population is less than 100,000. In any county whose population is less than 100,000, when any subdivider proposes to subdivide land, any part of which is located within the boundaries of any irrigation district organized pursuant to <u>chapter 539</u> of NRS, the planning commission or its designated representative, or, if there is no planning commission, the clerk or other designated representative of the governing body shall file a copy of the subdivide's tentative map with the board of directors of the district. The board of directors shall within 30 days review and comment in writing upon the map to the planning commission or governing body. The planning commission or governing body shall take those comments into consideration before approving the tentative map. (Added to NRS by <u>1987, 1391;</u> A <u>1993, 2564</u>)

NRS 278.3485 Review of tentative map for subdivision of land containing irrigation ditch located outside irrigation district in county whose population is less than 100,000. 1. In any county whose population is less than 100,000, when any subdivider proposes to subdivide land which is located outside the boundaries of any irrigation district organized pursuant to chanter 539 of NRS on which an irrigation ditch is located, the planning commission or its designated representative, or if there is no planning commission, the clerk or other designated representative of the governing body, shall forward a copy of the subdivider's tentative map, by certified or registered mail, to the last known address of the owner of record of any land to which the irrigation ditch is appurtenant that is on file in the office of the county assessor pursuant to this section. An owner of record who receives a copy of a subdivider's tentative map shall, within 30 days after receiving the map, review and comment in writing upon the map to the planning commission or governing body. The planning commission or governing body shall take those comments into consideration before approving the tentative map. 2. A subdivider whose tentative map is provided to an owner of record pursuant to this section is responsible for any costs incurred by the planning commission or is designated representative, or by the clerk or other designated representative of the days 3.4 (Added to NRS by 2003, 974)

NRS 278.349 Action on tentative map by governing body; considerations in determining action on tentative map; final disposition.

 Except as otherwise provided in subsection 2, the governing body, if it has not authorized the planning commission to take final action, shall, by an affirmative vote of a majority of all the members, approve, conditionally approve or disapprove a tentative (a) In a county whose population is 700,000 or more, within 45 days; or
 (b) In a county whose population is less than 700,000, within 60 days;
 (c) after receipt of the planning commission's recommendations.

after receipt of the planning commission's recommendations.
 after receipt of the planning commission, the governing body shall approve, conditionally approve or disapprove a tentative map:

 (a) In a county whose population is 700,000 or more, within 45 days; or
 (b) In a county whose population is less than 700,000, within 60 days,
 after the map is filed with the clerk of the governing body.
 The governing body, or planning commission if it is authorized to take final action on a tentative map, shall consider:
 (a) Environmental and health laws and regulations concerning water and air pollution, the disposal of solid waste, facilities to supply water, community or public sewage disposal and, where applicable, individual systems for sewage disposal;
 (b) The availability of water which meets applicable health standards and is sufficient in quantity for the reasonably foreseeable needs of the subdivision;

needs of the subdivision;

(c) The availability and accessibility of utilities;
(d) The availability and accessibility of public services such as schools, police protection, transportation, recreation and parks;
(e) Conformity with the zoning ordinances and master plan, except that if any existing zoning ordinance is inconsistent with the master plan, the zoning ordinance takes precedence;
(f) General conformity with the governing body's master plan of streets and highways;
(g) The effect of the proposed subdivision on existing public streets and the need for new streets or highways to serve the subdiv bdivision; (h) Physical characteristics of the land such as floodplain, slope and soil;

https://www.leg.state.nv.us/NRS/NRS-278.html

46/78

ROR024162

#### NRS: CHAPTER 278 - PLANNING AND ZONING

(i) The recommendations and comments of those entities and persons reviewing the tentative map pursuant to <u>NRS 278.330</u> to <u>278.3485</u>, inclusive;
(j) The availability and accessibility of fire protection, including, but not limited to, the availability and accessibility of water and services for the prevention and containment of fires, including fires in wild lands; and
(k) The submission by the subdivider of an affidavit stating that the subdivider will make provision for payment of the tax imposed by <u>chapter 375</u> of NRS and for compliance with the disclosure and recording requirements of subsection 5 of <u>NRS 598.0923</u>, if applicable, by the subdivider or any successor in interest.

It applicable, by the subdivider of any successor in interest. 4. The governing body or planning commission shall, by an affirmative vote of a majority of all the members, make a final disposition of the tentative map. The governing body or planning commission shall not approve the tentative map unless the subdivider has submitted an affidavit stating that the subdivider will make provision for the payment of the tax imposed by <u>chapter</u> 375 of NRS and for compliance with the disclosure and recording requirements of subsection 5 of NRS 598.0023, if applicable, by the subdivider or any successor in interest. Any disapproval or conditional approval must include a statement of the reason for that retain action.

(Added to NRS by 1977, 1498; A 1979, 705; 1981, 1707; 1987, 659; 1989, 499; 1993, 2564; 1997, 2424; 2001, 1126, 1968, 2809; 2003, 976; 2009, 1113; 2011, 1196)

NRS 278.350 Limitations on time for action on tentative or final map; effect of certain agreements extending time limits covering portion of approved tentative map.
1. Unless a longer time is provided in an agreement entered into pursuant to <u>NRS 278.0201</u>:
(a) The time limit for acting and reporting on a tentative or final map may be extended by mutual consent of the subdivider and the governing body or planning commission, as the case may be.
(b) If no action is taken within the time limits set forth in <u>NRS 278.010</u> to <u>278.630</u>, inclusive, a tentative map as filed shall be deemed to be approved, and the clerk of the governing body, or the planning commission if it has been authorized to take final action, shall certify the map as approved.

action, shall certify the map as approved.
 (c) The time limits set forth in <u>NRS 278.010</u> to <u>278.630</u>, inclusive, for tentative and final maps are suspended for a period, not to exceed I year, during which this State or the Federal Government takes any action to protect the environment or an endangered species which prohibits, stops or delays the processing of a tentative map or the development, processing or recordation of a final

map. 2. If the subdivider enters into an agreement pursuant to paragraph (a) of subsection 1 covering a portion of an approved tentative map, no requirements other than those imposed on each of the final maps in a series of final maps may be placed on a map when the agreement is entered into unless the requirement is directly attributable to a change in applicable laws which affects the public health, safety or welfare. [Part 22:110:1941; 1931 NCL § 5063.21]-(NRS A 1977, 1499; 1985, 2116; 1987, 660, 1304; 1991, 299; 1997, 2425; 2009,

164)

NRS 278.353 Disclosure required when property offered for sale before final map recorded. If any property in a subdivision is offered for sale before a final map is recorded for that subdivision, the seller or his or her agent shall disclose to any potential buyer that the final map has not been recorded.

(Added to NRS by 1979, 1361)

#### Subdivision of Land: Final Maps

NRS 278.360 Requirements for presentation of final map or series of final maps; extensions of time.
Unless a longer time is provided in an agreement entered into pursuant to <u>NRS 278.0201 or 278.350</u>;
(a) Unless the time is extended, the subdivider shall present to the governing body, or the planning commission or the director of planning or other authorized person or agency if authorized to take final action by the governing body, within 4 years after the approval of a tentative map:

(1) A final map, prepared in accordance with the tentative map, for the entire area for which a tentative map has been

(1) A that map, prepared in accordance with the tentative map, for the entire area for which the tentative map has been (1). A final map, prepared in accordance with the tentative map, for the entire area for which the tentative map has been (1). A final map, prepared in accordance with the tentative map, for the entire area for which the tentative map has been (1). A final map, prepared in accordance with the tentative map, for the entire area for which the tentative map has been (1). A final map, prepared in accordance with the tentative map, for the entire area for which the tentative map has been (1).

(b) If the next final map in the series of final maps covering a portion of the approved tentative map.
 (b) If the subdivider fails to comply with the provisions of paragraph (a), all proceedings concerning the subdivision are

 (c) The governing body or planning commission may grant an extension of not more than 2 years for the presentation of any final map after the 2-year period for presenting a successive final map has expired.
 2. If the subdivider is presenting in a timely manner a series of final maps, each covering a portion of the approved tentative map, no requirements other than those imposed on each of the final maps in the series may be placed on the map when an extension of time is granted unless the requirement is directly attributable to a change in applicable laws which affect the public health, safety or variables. welfare

[Part 22:110:1941; 1931 NCL § 5063.21]-(NRS A 1973, 1768; 1977, 1500; 1981, 165, 1182; 1985, 564, 2116; 1987, 660, 1304; 1993, 2565; 1997, 2426; 2001, 2810; 2003, 2343; 2009, 165; 2011, 695)

NRS 278.371 Survey, setting of monuments and preparation of final map; performance bond. 1. The survey, setting of monuments and final map must be made by a professional land surveyor licensed in the State of Nevada.

2. The final monuments must be set before the recordation of the final map unless the subdivider furnishes a performance bond or other suitable assurance to the governing body or planning commission guaranteeing that the subdivider will provide a professional land surveyor to set the monuments on or before a day certain. The governing body or planning commission shall

https://www.leg.state.nv.us/NRS/NRS-278.html

47778

ROR024163

#### NRS: CHAPTER 278 - PLANNING AND ZONING

determine the amount of the performance bond, if any is required. If a surveyor other than the one signing the final plat accepts responsibility for the setting of monuments, a certificate of amendment must be filed and recorded.

3. The final monument must, except as otherwise provided in subsections 6 and 7, consist of a nonferrous tablet, disc or cap securely attached to the top of a metallic shaft solidly embedded in the ground, with a minimum diameter of 5/8 of an inch and a length sufficient to resist removal, and a mark for the exact point and stamped "PLS" followed by the number of the professional land surveyor's license.

4. Final monuments must be set at:
 (a) Each comer of the boundary of the subdivision and at any point necessary to ensure that each monument on a given boundary can be seen from the next monument on that boundary.

(b) Intersections of centerlines of streets.

(b) Intersections of centerlines of streets.
 (c) Sufficient locations along the centerlines of streets so that the centerlines may be retraced. These locations may be at, or on an offset to, an angle to the centerline of a street, the center of a cul-de-sac, a point which defines a curve (the beginning or end of a curve or a point of intersection of a tangent) or an intersection with a boundary of the subdivision.
 (d) A position for a corner of the system of rectangular surveys which is used as control in the survey required by this chapter to establish property lines and corners of the subdivision.

The governing body shall, by ordinance, adopt any additional standards for the setting of final monuments which are reasonably necessary, including the establishment of Nevada state plane coordinates thereon pursuant to <u>chapter 327</u> of NRS.
 5. A final monument required in subsection 4 which falls in a paved area must:

 (a) Consist of a well with lid placed so that the top of the tablet, disc or cap of the monument is not less than 4 inches below the

surface of the pavement; or

surface of the pavement; or
(b) Be of comparable construction as required by the governing body.
The monument must be set flush with the top of the pavement with such references as are required by the governing body.
6. If a point designated in subsection 4 falls on solid bedrock or on a concrete or stone roadway, curb, gutter or walk, a dumble nonferrous metal tablet, disc or cap must be securely anchored in the rock or concrete and marked as required in subsection 3.
7. If a monument required by subsection 3 cannot be set because of steep terrain, water, marsh or existing structures, or if it would be obliterated as a result of proposed construction, one or more reference monuments must be set. In addition to the physical requirements for a monument set forth in subsections 3 to 6, inclusive, the letters "RM" and "WC" must be stamped in the tablet, disc or cap. If only one reference monument is used, it must be set to the actual line or a prolongation thereof. Otherwise, at least two reference monuments must be set. These monuments shall be deemed final monuments.
8. A comer of a lot must be set by the land surveyor in the manner approved by the governing body. (Added to NRS by <u>1977, 1501; A 1985, 564; 1987, 660; 1989, 790; 1993, 1196; 1997, 1063</u>)

NRS 278.372 Final map: Requirements and contents.

NRS 278.372 Final map: Requirements and contents.

 The final map inst be clearly and legibly drawn in permanent black ink upon good tracing cloth or produced by the use of other materials of a permanent nature generally used for such purpose in the engineering profession. Affidavits, certificates and acknowledgments must be legibly drawned or printed upon the final map with permanent black ink.
 The size of each sheet of the final map must be 24 by 32 inches. A marginal line must be drawn completely around each sheet, leaving an entirely blank margin of 1 inch at the top, bottom and right edges, and of 2 inches at the left edge along the 24-inch dimension.

dimension.

3. The scale of the final map must be large enough to show all details clearly. The final map must have a sufficient number of sheets to accomplish this end.

Each sheet of the final map must indicate its particular number, the total number of sheets in the final map and its relation to

4. Each sheet of the marking sector and mathematical information and data necessary to locate all monuments and to locate and netrace all interior and exterior boundary lines appearing thereon, including the bearings and distances of straight lines, central angle, radii and are length for all curves and such information as may be necessary to determine the location of the centers of curves.
6. Each lot must be numbered and each block may be numbered or lettered.

bach for must be numbered or fettered.
Each street must be named, and each block may be numbered or lettered.
The exterior boundary of the land included within the subdivision must be indicated by graphic border.
The final map must show:

The definite location of the subdivision, particularly its relation to surrounding surveys.
The area of each lot and the total area of the land in the subdivision in the following manner:
Date area of each lot and the nearest enable hundred the form each of the area is for a component or an area.

In acres, calculated to the nearest one-hundredth of an acre, if the area is 2 acres or more; or
 In square feet if the area is less than 2 acres.

(c) Any roads or easements of access which the owner intends to offer for dedication.
(d) Except as otherwise provided in <u>NRS 278.329</u>, an easement for public utilities that provide gas, electric and telecommunications services and for any video service providers that are authorized pursuant to <u>chapter 711</u> of NRS to operate a video service network in that area.

(c) Except as otherwise provided in <u>NRS 278,329</u>, an easement for public utilities that provide water and sewer services.
 10. The final map for a condominium must also indicate, for the purpose of assessing taxes, whether any garage units, parking spaces or storage units may be conveyed separately from the units within the condominium or are parceled separately from those units. As used in this subsection, "condominium" has the meaning ascribed to it in <u>NRS 116.027</u>.
 11. The final map must also satisfy any additional survey and map requirements, including the delineation of Nevada state plane coordinates established pursuant to <u>chapter 327</u> of NRS, for any corner of the subdivision or any other point prescribed by the local ordinates.

ordinance.

[Part 26:110:1941; 1931 NCL § 5063.25]-(NRS A 1960, 137; <u>1973, 1830; 1977, 1502; 1985, 896; 1991, 827; 1993, 1197, 2566; 2003, 2345; 2005, 2669; 2007, 1379</u>)

NRS 278.373 Certificates and acknowledgments to appear on final map. The certificates and acknowledgments required by <u>NRS 116.2109</u> and <u>278.374</u> to <u>278.378</u>, inclusive, must appear on a final map and may be combined where appropriate. (Added to NRS by <u>1977, 1502</u>; A <u>1991, 583</u>)

NRS 278.374 Certificate of owner of land; report and guarantee of title company.

 Except as otherwise provided in subsection 2, a final map presented for filing must include a certificate signed and acknowledged, in the manner provided in <u>NRS 240.1665</u> or <u>240.167</u>, by each person who is an owner of the land:

https://www.leg.state.nv.us/NRS/NRS-278.html

48/78

ROR024164

25596

#### 6/7/2017

 (a) Consenting to the preparation and recordation of the final map.
 (b) Offering for dedication that part of the land which the person wishes to dedicate for public use, subject to any reservation contained therein.

contained therein.
(c) Reserving any parcel from dedication.
(d) Granting any permanent easement for utility or video service network installation or access, as designated on the final map, together with a statement approving such easement, signed by the public utility, video service provider or person in whose favor the easement is created or whose services are required.
2. If the map presented for filing is an amended map of a common-interest community, the certificate need only be signed and acknowledged by a person authorized to record the map under <u>chapter 116</u> of NRS.
3. A final map of a common-interest community presented for recording and, if required by local ordinance, a final map of any other subdivision presented for recording maximum dec.

other subdivision presented for recording must include: (a) A report from a title company in which the title company certifies that it has issued a guarantee for the benefit of the local government which lists the names of: (1) Each owner of record of the land to be divided; and (2) Each holder of record of a security interest in the land to be divided, if the security interest was created by a mortgage or a

deed of trust.

The guarantee accompanying a final map of a common-interest community must also show that there are no liens of record against the common-interest community or any part thereof for delinquent state, county, municipal, federal or local taxes or assessments (b) The written consent of each holder of record of a security interest listed pursuant to subparagraph (2) of paragraph (a), to the

preparation and recordation of the final map. A holder of record may consent by signing

The final map; or
 A separate document that is filed with the final map and declares his or her consent to the division of land.
 For the purpose of this section, the following shall be deemed not to be an interest in land:
 (a) A lien for taxes or special assessments.

(b) A trust interest under a bond indenture.
 (b) A trust interest under a bond indenture.
 5. As used in this section, "guarantee" means a guarantee of the type filed with the Commissioner of Insurance pursuant to paragraph (e) of subsection 1 of <u>MRS 692A,120</u>.
 (Added to NRS by <u>1977, 1502; A 1991, 583; 1993, 205, 2337, 2378, 2566; 1995, 710; 2003, 2346; 2007, 1380</u>)

NRS 278.375 Certificate of professional land surveyor. A final map presented for filing must include a certificate of the surveyor responsible for the survey. The certificate must be in the following form:

#### Surveyor's Certificate

This plat represents the results of a survey conducted under my direct supervision at the instance of (Owner, Trustee, Etc.).

2. The lands surveyed lie within.

(Section, Township, Range, Meridian and, if required by the governing body, a description by metes and bounds for any subdivision which is divided into lots containing 5 acres in area or less),

(OR) 4. The monuments depicted on the plat will be of the character shown and occupy the positions indicated by recordation to ensure the installation of the monuments. License Number and Stamp:

(Name of Surveyor)

(Added to NRS by 1977, 1503; A 1979, 440; 1981, 1159; 1989, 791; 1993, 2567; 1997, 1064)

NRS 278.376 Certificate by county or city surveyor or by county or city engineer.
I. A final map presented for filing must include a certificate by the county surveyor or county engineer if a subdivision lies within an unincorporated area, and if a subdivision lies within a city, a certificate by the city surveyor, city engineer or county surveyor when for that purpose appointed by the governing body of the city, stating:

(a) That he or she has examined the final map; and
(b) That the map is technically correct and that if the monuments have not been set, that a proper performance bond has been deposited guaranteeing their setting on or before a day certain.
2. The person certifying the information required by this section must be licensed as a professional land surveyor or civil engineer pursuant to <u>chapter 625</u> of NRS.
(Added to NRS by <u>1977, 1503; A 1989, 792; 1991, 1890; 1997, 1065</u>)

NRS 278.377 Certificates of certain governmental entities required; appeal from adverse decision of Division of Environmental Protection; copies of certain certificates to be furnished to subdivider and purchaser.

Environmental Protection; capies of certain certain certain certain continues to subdivider and parenaser.
 A final map presented for filing must include a certificate by:

 (a) The Division of Environmental Protection of the State Department of Conservation and Natural Resources or the district board of health acting pursuant to <u>NRS 273.335</u> indicating that the final map is approved concerning sewage disposal, water pollution, water quality and water supply facilities. The district board of health may not issue a certificate unless it has received:

https://www.leg.state.nv.us/NRS/NRS-278.html

49/73

ROR024165

#### NRS: CHAPTER 278 - PLANNING AND ZONING

(1) Written verification from the Division of Environmental Protection that the final map has been approved by the Division

Written verification from the Division of Environmental Protection that the final map has been approved by the Division with regard to water pollution and sewage disposal in accordance with the Nevada Water Pollution Control Law; and
 If the final map pertains to a subdivision which is subject to the provisions of MRS 704.6672, written verification from the Public Utilities Commission of Nevada that the final map has been approved by the Public Utilities Commission with regard to continuity and adequacy of water supply or sewer service, or both, as applicable.
 (b) The Division of Water Resources of the State Department of Conservation and Natural Resources, showing that the final map is approved by the Division of Water Resources concerning water quantity. If the final map pertains to a subdivision which is subject to the provisions of <u>NRS 704.6672</u>, the Division of Water Resources may not issue a certificate unless it has received written verification from the Public Utilities Commission of Water Resources or denial of approval with regard to water public Utilities Commission of water supply or sewer service, or both, as applicable.
 2. Any person aggrieved by the issuance or denial of approval with regard to water pollution and sewage disposal by the Division of Environmental Protection. The State Environmental Commission, which shall affirm, modify or reverse the action of the Division of Environmental Protection. The State Environmental Commission.
 3. A copy of the certificate by the Division of Water Resources required by subsection 1 must be furnished to the subdivider who in turn shall provide a copy of the certificate to each purchaser of land before the time the sale is completed. Any statement of approval as required in subsection 1 is not a waranty or representation in fivor of any person as to the safety or quantity of such water.

(Added to NRS by 1977, 1504; A 1979, 706, 1919, 1920; 1993, 2568; 2005, 560, 693)

NRS 278.378 Certificate by clerk of governing body, planning commission or other authorized person or agency; elerk to

NRS 278.378 Certificate by clerk of governing body, planning commission or other authorized person or agency; clerk to present final map to county recorder for recording. I. A final map to county recorder for recording must include a certificate by the clerk of the governing body or planning commission, or the director of planning or other authorized person or agency if authorized to take final action by the governing body, stating that the governing body, planning commission, director of planning or other authorized person or agency: (a) Approved the map; (b) Accepted or rejected on behalf of the public any parcel of land offered for dedication for public use in conformity with the terms of the offer of dedication; and (c) If anolicelue determined that a public street, casement or utility casement that will not remain in effect after a memor and

(c) If applicable, determined that a public street, easement or utility easement that will not remain in effect after a merger and resubdivision of parcels conducted pursuant to <u>NRS 278.4925</u>, has been vacated or abandoned in accordance with <u>NRS 278.480</u>.
2. The director of planning or, if there is no director of planning, the elerk of the governing body shall certify on the final map that it substantially complies with the tentative map and all conditions have been met.
3. The clerk of the governing body or planning commission shall cause the approved final map to be presented to the county recorder for recording.

recorder for recording. (Added to NRS by 1977. 1504; A 1985, 566; 1987, 662; 1999, 788; 2001, 1759)

NRS 278.380 Approval of final map: General requirements; acceptance of dedications; imposition and appeal of requirements for improvements and security. 1. After receipt of the final map:

(a) The governing body or planning commission, at its next meeting; or
 (b) If authorized by the governing body, the director of planning or other authorized person or agency, within 10 days after the map is accepted as a complete application by the governing body, planning commission, the director of planning or other authorized

map is accepted as a complete application by the governing body, planning commission, the director of planning of other authorized person or agency,  $\rightarrow$  shall approve the map if it conforms to all the requirements of <u>NRS 278.010</u> to <u>278.630</u>, inclusive, and of any local ordinance applicable at the time of approval of the final map, or any mlings made thereauder. 2. The governing body, planning commission or director of planning or other authorized person or agency shall at that time also accept or reject all offers of dedication and may, as a condition precedent to the acceptance of streets or easements, require that the subdivider improve or agree to improve the streets or easements. 3. If an agreement for a required improvement is entered into, the governing body or planning commission may require that the agreement be secured by a good and sufficient bond or other security in the amount determined by the governing body, planning commission or other suborized person or agency.

agreement be secured by a good and sufficient bond of other security in the amount determined by the governing body, planning commission or director of planning or other authorized person or agency. 4. Any requirement imposed by the planning commission, director of planning or other authorized person or agency pursuant to this section may be appealed in accordance with the ordinance adopted pursuant to <u>NRS 278.3195</u>. If such an appeal is filed, the limit on time to approve or disapprove a final map in subsection 1 is extended until 10 days after: (a) The decision of the governing body on the appeal; or (b) The decision of the district court, if the decision of the governing body is appealed to the district court. [24:110:1941; 1931 NCL § 5063.23]—(NRS A <u>1977, 1500; 1981, 1183; 1985, 566; 1987, 662; 1997, 2426; 2001, 2811</u>)

NRS 278.385 Approval of final map: Submission of plans to install water meters. The governing body, planning commission or director of planning or other authorized person or agency shall not approve any final map for a subdivision served by a public water system which it receives after May 15, 1977, unless the subdivider has submitted plans which provide for the installation of water meters or other devices which will measure water delivered to each water user in the subdivision. (Added to NRS by 1977, 1401; A 1987, 662; 1997, 2427)

NRS 278.390 Title to dedicated property passes when final map recorded; offer of dedication may remain open. Title to property dedicated or accepted for streets and easements passes when the final map is recorded. If at the time the final map is approved any streets are rejected, the offer of dedication shall be deemed to remain open and the governing body or planning commission may by resolution at any later date, and without further action by the subdivider, rescind its action and accept and open the streets for public use. Such an acceptance must be recorded in the office of the county recorder and be so noted by the recorder on the individual streets are rejected. subdivision plat, if the county recorder does not maintain a cumulative index for such plats and amendments. If such an index is maintained, the county recorder shall direct an appropriate entry for the acceptance or amendment. [25:110:1941; 1931 NCL § 5063.24]—(NRS A 1977, 1501; 1987, 379, 662, 664; 1997, 2427)

NRS 278.450 Fee for recording final map. For the recordation of any final map, the county recorder shall collect a fee of \$50 for the first sheet of the map and \$10 for each additional sheet. The fee must be deposited in the general fund of the county where https://www.leg.state.nv.us/NRS/NRS-278.html 50/78

ROR024166

25598

#### 6/7/2017

#### NRS: CHAPTER 278 - PLANNING AND ZONING

it is collected.

[32:110:1941; 1931 NCL § 5063.31]-(NRS A 1973, 1773; 1975, 1425; 1977, 1504; 1993, 1357; 2001, 3217)

NRS 278.460 Requirements for recording final map; county recorder to provide copy of final map or access to digital final

NRS 278.460 Requirements for recording final map; county recorder to provide copy of final map or access to digital final map to county assessor.
1. A county recorder shall not record any final map unless the map:

(a) Contains or is accompanied by the report of a title company and all the certificates of approval, conveyance and consent required by the provisions of <u>NRS 278.374</u> to <u>278.378</u>, inclusive, and by the provisions of any local ordinance; and
(b) is accompanied by a written statement signed by the treasurer of the county in which the land to be divided is located indicating that all property faxes on the land for the fiscal year have been paid and that the full amount of any deferred property taxes for the conversion of the property from agricultural use has been paid pursuant to <u>NRS 361A.265</u>.
2. The provisions of <u>NRS 278.010</u> to <u>278.630</u>, inclusive, do not prevent the recording, pursuant to the provisions, nor do <u>NRS 278.010</u> to <u>278.630</u>, inclusive, and any applicable local ordinances, of a map of any land which is not a subdivision, nor do <u>NRS 278.010</u> to <u>278.630</u>, inclusive, records of surveys.
3. A county recorder shall accept or refuse a final map for recordation within 10 days after its delivery to the county recorder.
4. A county recorder who records a final map pursuant to this section shall, within 7 working days after he or she records the final map, provide to the county assessor at no clarge:

(a) A duplicate copy of the final map and any supporting documents; or
(b) A coess to the digital final map and any supporting documents; or
(b) A coess to the digital final map and any supporting documents. The map and supporting documents must be in a form that is acceptable to the county recorder and the county assessor.
(18.2.110:1941; added 1947, 834; 1943 NCL § 5063.17b]—(NRS A <u>1973, 1773; 1977, 1504; 1989, 500; 1991, 1383; 1993, 2569; 1997, 1584; 2001, 1559, 1760; 2003, 2785; 2009, 834)<</u>

#### Parcel Maps

NRS 278.461 General requirements; exemptions. 1. Except as otherwise provided in this section, a person who proposes to divide any land for transfer or development into four lots or less shall:

lots or less shall:

(a) Prepare a parcel map and file the number of copies, as required by local ordinance, of the parcel map with the planning commission or its designated representative or, if there is no planning commission, with the clerk of the governing body; and
(b) Pay a filing fee in an amount determined by the governing body,
unless those requirements are waived or the provisions of <u>NRS 278.471</u> to <u>278.4725</u>, inclusive, apply. The map must be accompanied by a written statement signed by the treasurer of the country in which the land to be divided is located indicating that all property taxes on the land for the fiscal year have been paid, and by the affidavit of the person who proposes to divide the land stating that the person will make provision for the payment of the tax imposed by <u>chapter 375</u> of NRS and for compliance with the disclosure and recording requirements of subsection 5 of <u>NRS 598.0923</u>, if applicable, by the person who proposes to divide the land or any successor in interest. or any successor in interest.

2. In addition to any other requirement set forth in this section, a person who is required to prepare a parcel map pursuant to subsection 1 shall provide a copy of the parcel map to the Division of Water Resources of the State Department of Conservation and Natural Resources and obtain a certificate from the Division indicating that the parcel map is approved as to the quantity of water available for use if:

(a) Any parcel included in the parcel map:

 (1) Is within or partially within a basin designated by the State Engineer pursuant to <u>NRS 534.120</u> for which the State Engineer has issued an order requiring the approval of the parcel map by the State Engineer, and
 (2) Will be served by a domestic well; and
 (b) The dedication of a right to appropriate water to ensure a sufficient supply of water is not required by an applicable local arbitrary.

ordinan

3. If the parcel map is submitted to the clerk of the governing body, the clerk shall submit the parcel map to the governing body

4. A common-interest community consisting of four units or less shall be deemed to be a division of land within the meaning of this section, but need only comply with this section and <u>NRS 278.371</u>, <u>278.373</u> to <u>278.378</u>, inclusive, <u>278.462</u>, <u>278.464</u> and

this section, but need only comply with this section and <u>intro zeroserie</u>, <u>section</u> and <u>intro zeroserie</u>, <u>section</u> and <u>zeroserie</u>, <u>section</u> and <u>zeroserie</u>, <u>section</u> and <u>zeroserie</u>, <u>section</u> and <u>zeroserie</u>, <u>section</u> and <u>section</u> are assembled.
5. A parcel map is not required when the division is for the express purpose of:

(a) The creation or realignment of a public right-of-way by a public agency.
(b) The creation or realignment of the boundary line between two abutting parcels or the transfer of land between two owners of abutting parcels, which does not result in the creation of any additional parcels, if such an adjustment is approved pursuant to <u>NRS 278.5692</u> and is made in compliance with the provisions of <u>NRS 278.5693</u>.
(d) The purchase, transfer or development of space within an apartment building or an industrial or commercial building.
(e) Carrying out an order of any court or dividing land as a result of an operation of law.
(f) A parcel map is not required for any of the following transactions involving land:
(a) The creation of a lien, mortgage, deed of trust or any other security instrument.
(b) The creation of a security or unit of interest in any investment trust regulated under the laws of this State or any other interest in an investment entity.

in an investment entity.
(c) Conveying an interest in oil, gas, minetals or building materials, which is severed from the surface ownership of real property.
(d) Conveying an interest in land acquired by the Department of Transportation pursuant to <u>chapter 408</u> of NRS.
(e) Filing a certificate of amendment pursuant to <u>NRS 278.473</u>.
7. When two or more separate lots, parcels, sites, units or plots of land are purchased, they remain separate for the purposes of this section and <u>NRS 278.468</u>, <u>778.590</u> and <u>278.630</u>. When the lots, parcels, sites, units or plots are resold or conveyed they are exempt from the provisions of <u>NRS 278.401</u> to <u>278.630</u>, inclusive, until further divided.
8. Unless a method of dividing land is adopted for the purpose or would have the effect of evading this chapter, the provisions for the division of land by a parcel map do not apply to a transaction exempted by paragraph (c) of subsection 1 of <u>NRS 278.320</u>.
9. As used in this section, "domestic welf" has the meaning ascribed to it in <u>NRS 534.350</u>.

https://www.leg.state.nv.us/NRS/NRS-278.html

51/78

ROR024167

[27.1:110:1941; added 1947, 834; 1943 NCL § 5063.26a]—(NRS A 1973, 453, 1338; 1975, 1564; 1977, 1508; 1979, 1499; § 251; 1985, 709; 1989, 501; 1991, 583, 1383, 1387; 1993, 2569; 2007, 349; 2009, 1114) 1983

NRS 278.462 Requirements which may be imposed by governing body. The governing body or, if authorized by the

NRS 278.462 Requirements which may be imposed by governing body. The governing body or, if authorized by the governing body, the planning commission or other authorized person:

 May require street grading, drainage provisions and lot designs as are reasonably necessary.
 If it anticipates, based upon duly adopted ordinances and plans, that the parcels will be used for residential, commercial or industrial purposes, may require off-site access, street alignment, surfacing and width, water quality, water supply and sewerage provisions only as necessary and consistent with the existing use of any land zoned for similar use which is within 660 feet of the proposed parcel. If the proposed parcels are less than 1 acre, the governing body or, if authorized by the governing body, the planning commission or other authorized person may require additional improvements which are reasonably necessary and consistent with the use of the land if it is developed as proposed. use of the land if it is developed as proposed. 3. For a second or subsequent parcel map with respect to:

As ingle parcel; or
 (a) A single parcel; or
 (b) A contiguous tract of land under the same ownership, may require any reasonable improvement, but not more than would be required if the parcel were a subdivision. (Added to NRS by <u>1977, 1509</u>; A <u>1991, 624</u>; <u>1993, 2570</u>; <u>1995, 710</u>; <u>2003, 656</u>)

NRS 278.4625 Minimum size of mobile home lot. The governing body of a city or county may not require the minimum size of a mobile home lot that is individually owned to be larger than the minimum size of a mobile home lot that is leased to a tenant.

(Added to NRS by 1993, 1470)

NRS 278.463 Survey required; exception. Except as otherwise provided in this section, a parcel map must be based on a survey made for that purpose. The county surveyor, city surveyor or professional land surveyor appointed by the governing body, may pursuant to <u>NRS 278.464</u> weive the requirement of a survey if, in his or her judgment, a survey is not required to accomplish the purposes of <u>NRS 278.010</u> to <u>278.630</u>, inclusive. (Added to NRS by <u>1975, 1562</u>; A <u>1993, 2571</u>)

NRS 278.464 Action on parcel map by planning commission, governing body or other authorized person or agency; waiver of requirement for map and survey; consideration of certain criteria authorized in determining approval of certain parcel maps; appeals; certificate of approval of parcel map. 1. Except as otherwise provided in subsection 2, if there is a planning commission, it shall: (a) In a county whose population is 700,000 or more, within 45 days, or (b) In a county whose population is ban 700,000, within 60 days, or \* after accepting as a complete application a parcel map, recommend approval, conditional approval or disapproval of the map in a written report. The planning commission shall submit the parcel map and the written report to the governing body. 2. If the governing body has authorized the planning commission to take final action on a parcel map, the planning commission shall: shall

(a) In a county whose population is 700,000 or more, within 45 days; or
 (b) In a county whose population is less than 700,000, within 60 days,
 → after accepting as a complete application the parcel map, approve, conditionally approve or disapprove the map. The planning commission shall file its written decision with the governing body. Unless the time is extended by mutual agreement, if the planning commission is authorized to take final action and it fails to take action within the period specified in this subsection, the parcel map

commission shall file its written decision with the governing body. Unless the time is extended by mutual agreement, if the planning commission or if the governing body has not authorized the planning commission to take final action, the governing body, the director of planning or other authorized person or agency shall:
a. If there is no planning commission or if the governing body, the director of planning or other authorized person or agency shall:
a. In a county whose population is less than 700,000 or more, within 45 days; or
and a county whose population is less than 700,000, within 60 days,
after acceptance of the parcel map as a complete application by the governing body pursuant to subsection 1 or pursuant to subsection 1 or pursuant to subsection 1 or pursuant to subsection is less than 700,000, within 60 days,
after acceptance of the parcel map as a complete application by the governing body pursuant to subsection 1 or pursuant to subsection 1 or pursuant to subsection 3 of <u>NRS 278.461</u>, review and approve, conditionally approve or disapprove the parcel map. Unless the time is extended by mutual agreement, if the governing body, the director of planning or other authorized person or agency shall not approve the parcel map unless the person proposing to divide the land has submitted an affidavit stating that the person will make provesion for the payment of the tax imposed by charger 175 of NRS and for compliance with the disclosure and recording the attraction 5 of <u>NRS 278.463</u>, if unsual circumstances exist, a governing body or if authorized by the governing body, we planning body on if authorized by the governing body, the glanning commission may waive the requirement for a parcel map. Before waiving the requirement for a parcel map. Accemtantion must be made by the county surveyor, city surveyor or pressional land surveyor appointed by the governing body within 60 days,
atter the date of the request for the waiver or, in the absence

https://www.leg.state.nv.us/NRS/NRS-278.html

52/78

ROR024168

25600

#### NRS: CHAPTER 278 - PLANNING AND ZONING

6/7/2017

utility easement which will not remain in effect after a merger and resubdivision of parcels conducted pursuant to <u>NRS 278.4925</u> has been vacated or abandoned in accordance with <u>NRS 278.480</u>. (Added to NRS by <u>1977, 1510</u>; A <u>1989, 792</u>; <u>1993, 2571</u>; <u>1997, 2427</u>; <u>1999, 788</u>, <u>893</u>; <u>2001, 64</u>, <u>1969</u>, <u>2811</u>; <u>2007, 850</u>; <u>2009</u>,

1116; 2011, 1197)

NRS 278.466 Form and contents of parcel map; reference to parcel number and recording.

The parcel map must be legibly drawn in permanent black ink on tracing cloth or produced by the use of other materials of a permanent nature generally used for that purpose in the engineering profession. Affidavits, certificates and acknowledgments must be legibly stamped or printed upon the map with permanent black ink. The size of each sheet must be 24 by 32 inches. A marginal line must be drawn completely around each sheet, leaving an entirely blank margin of 1 inch at the top, bottom and right edges, and of 2 inches at the left edge along the 24-inch dimension.
A parcel map must indicate the owner of any adjoining land, or any right-of-way if owned by the person dividing the land.
A parcel map must show:

(a) The area of each parcel or lot and the total area of the land to be divided in the following manner:
(1) In acres, calculated to the nearest one-hundredth of an acre, if the area is 2 acres or more; or
(2) In square fect if the area is less than 2 acres.
(b) All monuments found, set, reset, replaced or removed, describing their kind, size and location and giving other data relating thereto.

thereto

(c) Bearing or witness monuments, the basis of bearings, bearing and length of lines and the scale of the map.
(d) The name and legal designation of the tract or grant in which the survey is located and any ties to adjoining tracts.
(e) Any casements granted or dedications made.
(f) Any other data necessary for the intelligent interpretation of the various items and locations of the points, lines and area shown.

4. A parcel map must include:
(a) The memorandum of oaths described in <u>NRS 625.320</u>.
(b) The certificate of the surveyor required pursuant to <u>NRS 278.375</u>.
(c) The certificate of the Division of Water Resources of the State Department of Conservation and Natural Resources issued pursuant to <u>NRS 278.461</u>, if any.

(d) The signature of each owner of the land to be divided.
5. A governing body may by local ordinance require a parcel map to include:
(a) A report from a title company which lists the names of:
(1) Each owner of record of the land to be divided; and

 (1) Each holder of record of a security interest in the land to be divided,
 (2) Each holder of record of a security interest in the land to be divided,
 (b) The written consent of each holder of record of a security interest listed pursuant to subparagraph (2) of paragraph (a) to the preparation and recordation of the parcel map. A holder of record of a security interest may consent by signing: ) The parcel map; or

(1) The parcel map, or
 (2) A separate document that is recorded with the parcel map and declares his or her consent to the division of land, if the map contains a notation that a separate document has been recorded to this effect.
 6. If the requirement for a parcel map is waived, the governing body may specify by local ordinance the type and extent of information or mapping necessary for the division of land.

7. Reference to the parcel number and recording data of a recorded parcel map is a complete legal description of the land contained in the parcel. [Part 27.2:110:1941; added 1947, 834; 1943 NCL § 5063.26b]—(NRS A 1960, 138; <u>1973, 1338; 1975, 1566; 1977, 1510; 1985, 897; 1989, 793; 1993, 2572; 1995, 198; 2007, 352</u>)

NRS 278.467 Preparation, recordation and contents of document which may be required if parcel map waived; statement indicating that property taxes have been paid; county recorder to provide copy of document or access to digital document to county assessor

If the requirement for a parcel map is waived, the authority which granted the waiver may require the preparation and recordation of a document which contains: (a) A legal description of all parts based on a system of rectangular surveys;

(b) A regarding the dedication or reservation of any road right-of-way or easement; and
 (c) The approval of the authority which granted the waiver.
 2. If a description by metes and bounds is necessary in describing the parcel division, it must be prepared by a professional land surveyor and bear his or her signature and stamp.

The person preparing the document may include the following statement:

This document was prepared from existing information (identifying it and stating where filed and recorded), and the undersigned assumes no responsibility for the existence of monuments or correctness of other information shown on or copied from any such prior documents.

A document recorded pursuant to this section must be accompanied by a written statement signed by the treasurer of the county in which the land to be divided is located indicating that all property taxes on the land for the fiscal year have been paid.
 A county recorder who records a document pursuant to this section shall, within 7 working days after he or she records the

 document, provide to the county assessor at no charge;
 (a) A duplicate copy of the document; or
 (b) Access to the digital document. The document must be in a form that is acceptable to the county recorder and the county asses

(Added to NRS by 1977, 1511; A 1989, 501, 794; 1991, 1384; 1993, 2573; 2001, 1560; 2003, 2786)

NRS 278.468 Duties of preparer of parcel map upon approval; duties of county recorder.
If a parcel map is approved or deemed approved pursuant to <u>NRS 278.464</u>, the preparer of the map shall:

(a) Except as otherwise provided in subsection 2, cause the approved map to be recorded in the office of the county recorder within 1 year after the date the map was approved or deemed approved, unless the governing body establishes by ordinance a longer

https://www.leg.state.nv.us/NRS/NRS-278.html 53/78

ROR024169

#### NRS: CHAPTER 278 - PLANNING AND ZONING

6/7/2017

 MRS. CHAPTER 278 - PLANNING AND ZONING

 period, not to exceed 2 years, for recording the map. The map must be accompanied by a written statement signed by the treasurer of the county in which the land to be divided is located indicating that all property taxes on the land for the fiscal year have been paid.

 (b) Pay a fee of \$17 for the first sheet of the map puts \$10 for each additional sheet to the county recorder for filing and indexing.

 2. In a county whose population is less than 100,000, if the parcel map shows an area totaling 50 acres or more that is subject to a conservation easement, the preparer of the map shall cause the approved map to be recorded in the office of the county recorder for filing and indexing.

 2. In a county whose population is less than 100,000, if the parcel map shows an area totaling 50 acres or more that is subject to a conservation easement, the preparer of the map was approved or decemed approved, unless the governing body grants an extension of time for recording the map, which may not exceed 1 year. As used in this subsection, "conservation easement" means an easement that permanently preserves or protects open space, a floodplain or agricultural land.

 3. Upon receipt of a parcel map, the county recorder shall file the map in a suitable place. The county recorder shall keep proper indexes of parcel maps by the name of grant, tract, subdivision or United States subdivision.

 4. A county recorder who records a parcel map pursuant to this section shall, within 7 working days after he or she records the parcel map, provide to the county assessor at no charge:

 (a) A duplicate copy of the parcel map and any supporting documents; or

 (b) Access to the digital parcel map and any supporting

NRS 278.469 Map to indicate record of survey not in conflict with planning and zoning requirements. If a record of survey contains two or more lots or parcels, the surveyor or a person for whom the record of survey is nade shall place upon the map thereof a statement of the facts which will clearly show that such record of survey is not in conflict with the requirements of <u>NRS</u> 278.010 to <u>278.030</u>, inclusive, and the regulations of transactions pertaining thereto shall be complied with. [Part 27.2:110:1941; added 1947, 834; 1943 NCL § 5063.26b]—(NRS A <u>1973, 1339; 1977, 1511</u>)—(Substituted in revision for NRS 278.540)

#### **Division of Land Into Large Parcels**

NRS 278.471 Divisions of land subject to <u>NRS 278.471</u> to <u>278.4725</u>, inclusive; exemption. 1. Except as provided in subsections 2 and 3, a proposed division of land is subject to the provisions of <u>NRS 278.471</u> to <u>278.4725</u>, inclusive, if each proposed lot is at least:

(a) One-sixteenth of a section as described by a government land office survey; or
 (b) Forty acres in area, including roads and easements.

(b) Forty acres in area, including roads and easements.
2. The governing body of a city, the board of county commissioners with respect to the unincorporated area, may by ordinance elect to make <u>NRS 278.471</u>, to <u>278.4725</u>, inclusive, apply to each proposed division of fand where each proposed lot is at least:
(a) One-sixty-fourth of a section as described by a government land office survey; or
(b) Ten acres in area, including roads and easements.
3. A proposed division of fand into lots or parcels, each of which contains not less than one section or 640 acres, is not subject to <u>NRS 278.471</u> to <u>278.4725</u>, inclusive.
(Added to NRS by <u>1979, 1504</u>)

NRS 278.4713 Preparation, contents and filing of tentative map; affidavit required.
I. Unless the filing of a tentative map is waived, a person who proposes to make a division of land pursuant to <u>NRS 278.471</u> to <u>278.4725</u>, inclusive, must first:

(a) File a tentative map for the area in which the land is located with the planning commission or its designated representative or with the clerk of the governing body if there is no planning commission:
(b) Submit an affidavit stating that the person will make provision for the payment of the tax imposed by <u>chapter 375</u> of NRS and for compliance with the disclosure and recording requirements of subsection 5 of <u>NRS 598.0923</u>, if applicable, by the person who (c) Pay a filing fee of no more than \$750 set by the governing body.
 2. This map must be:

This map must be:
 (a) Entitled "Tentative Map of Division into Large Parcels"; and

(b) Prepared and certified by a professional land surveyor.
 This map must show:

(a) The supproximate, calculated or actual acreage of each lot and the total acreage of the land to be divided.
(b) Any roads or easements of access which exist, are proposed in the applicable master plan or are proposed by the person who intends to divide the land.

(c) Except as otherwise provided in <u>NRS 278.329</u>, an easement for public utilities that provide gas, electric and telecommunications services and for any video service providers that are authorized pursuant to <u>chapter 711</u> of NRS to operate a video service network in that area.

video service network in that area.
(d) Except as otherwise provided in NRS 278.329, an easement for public utilities that provide water and sewer services.
(e) Any existing easements for inigation or drainage, and any normally continuously flowing watercourses.
(f) An indication of any existing road or easement which the owner does not intend to dedicate.
(g) The name and address of the owner of the land.
4. The planning commission and the governing body or its authorized representative shall not approve the tentative map unless the person proposing to divide the land has submitted an affidavit stating that the person will make provision for the payment of the tax imposed by <u>chapter 375</u> of NRS and for compliance with the disclosure and recording requirements of subsection 5 of <u>NRS 58,0923</u>, if applicable, by the person proposing to divide the land or any successor in interest.
(Added to NRS by <u>1979, 1504</u>; A <u>1989, 794; 1993, 2574; 1997, 2429; 1999, 895; 2003, 2347; 2007, 1381; 2009, 1117</u>)

NRS 278.4715 Waiver of requirement to file tentative map; designation of easements.

The planning commission or, if there is no planning commission, the governing body or its authorized representative may waive the requirement of filing the tentative map.
 If the tentative map is filed with the planning commission or with the governing body or its authorized representative, the planning commission or the governing body or its authorized representative map

https://www.leg.state.nv.us/NRS/NRS-278.html 54/78

ROR024170

designate the location and width of any easements for roads and public utilities as shown on the master plan if there is one applicable to the area to be divided, or designate the location and width of any easements for roads and public utilities which may be reasonably necessary to serve the area to be divided if there is no master plan.
3. The planning commission or the governing body or its authorized representative shall not designate an easement after the expiration of 60 days from the filing of the tentative map. (Added to NRS by <u>1979, 1505; A 1997, 2429</u>)

NRS 278.472 Final map: Filing; form and contents.

 After the planning commission or the governing body or its authorized representative has approved the tentative map or waived the requirement of its filing, or 60 days after the date of its filing, whichever is earlier, the person who proposes to divide the land may file a final map of the division with the governing body or its authorized representative or, if authorized by the governing body, with the planning commission. The map must be accompanied by a written statement signed by the treasurer of the county in which the land to be divided is located indicating that all property taxes on the land for the fiscal year have been paid.

2. This map must be:
(a) Entitled "Map of Division into Large Parcels."
(b) Filed with the governing body or its authorized representative or, if authorized by the governing body, with the planning commission not later than 1 year after the date that the tentative map was first filed with the planning commission or the governing body or its authorized representative or its authorized representative or that the requirement of its filing was waived.
(c) Prepared by a professional land surveyor.

(c) Prepared by a professional land surveyor.
(d) Based upon an actual survey by the preparer and show the date of the survey and contain the certificate of the surveyor required pursuant to <u>NRS 278.375</u>.
(e) Clearly and legibly drawn in permanent black ink upon good tracing cloth or produced by the use of other materials of a permanent nature generally used for this purpose in the engineering profession. Affidavits, certificates and acknowledgments must be legibly stamped or printed upon the map with permanent black ink.
(f) Twenty-four by 32 inches in size with a marginal line drawn completely around each sheet, leaving an entirely blank margin of l inch at the top, bottom, and right edges, and of 2 inches at the left edge along the 24-inch dimension.
(g) Of scale large enough to show clearly all details.
3. The particular number of the sheet and the total number of sheets comprising the map must be stated on each of the sheets, and its relation to each adjoining sheet must be clearly shown.
4. This map must show and define:
(a) All subdivision lots by the number and actual acreage of each lot.
(b) Any roads or easements of access which exist and which the owner intends to offer for dedication, any roads or easements of access which are specially required by the planning commission or the governing body or its authorized representative.
(c) Except as otherwise provided in NRS 278.329, an easement for public utilities that provide gas, electric and video service network in that area.
(d) Nevert sould be availed for that area.

(d) Except as otherwise provided in <u>NRS 278.329</u>, an easement for public utilities that provide water and sever services.
(e) Any existing easements for irrigation or drainage, and any normally continuously flowing watercourses.
(Added to NRS by <u>1979</u>, 1505; A <u>1989</u>, 502, 795; <u>1991</u>, 280, <u>1384</u>; <u>1993</u>, 2575; <u>1997</u>, 2430; <u>2003</u>, 2348; <u>2007</u>, 1382)

NRS 278.4725 Final map: Action by planning commission or governing body; appeal; procedures in event of disapproval; conditions for approval; filing; contents; fee for recording; county recorder to provide copy of final map or access to digital final

conditions for approval; filing; contents; fee for recording; county recorder to provide copy of final map or access to digital final map to county assessor.
1. Except as otherwise provided in this section, if the governing body has authorized the planning commission to take final action on a final map, the planning commission shall approve, conditionally approve or disapprove the final map, basing its action upon the requirements of <u>NRS 278.472</u>;
(a) In a county whose population is 700,000 or more, within 45 days; or
(b) In a county whose population is less than 700,000, within 60 days;
\* after accepting the final map as a complete application. The planning commission shall file its written decision with the governing body. Except as otherwise provided in subsection 5, or unless the time is extended by unutual agreement, if the planning commission is authorized to take final action and it fails to take action within the period specified in this subsection, the final map shall be deemed approved unconditionally.

is authorized to take final action and it fails to take action within the period specified in this subsection, the final map shall be deemed approved unconditionally. 2. If there is no planning commission or if the governing body has not authorized the planning commission to take final action, the governing body or its authorized representative shall approve, conditionally approve or disapprove the final map, basing its action upon the requirements of <u>NRS 278.472</u>: (a) In a county whose population is 100,000 or more, within 45 days; or (b) In a county whose population is less than 700,000, within 60 days, after the final map is accepted as a complete application. Except as otherwise provided in subsection 5 or unless the time is extended by mutual agreement, if the governing body or its authorized representative fails to take action within the period specified in this subsection, the final map shall be deemed approved unconditionally. 3. An applicant or other person aggrieved by a decision of the authorized representative of the governing body or by a final act of the planning commission may appeal the decision in accordance with the ordinance adopted pursuant to <u>NRS 278.3195</u>. 4. If the map is disapproved, the governing body or its authorized representative or the planning commission shall return the map acceptable.

map to the person who proposes to divide the land, with the reason for its action and a statement of the changes necessary to render the map acceptable.
5. If the final map divides the land into 16 lots or more, the governing body or its authorized representative or the planning commission shall not approve a map, and a map shall not be deemed approved, unless:

(a) Each lot contains an access road that is suitable for use by emergency vehicles; and
(b) The comers of each lot are set by a professional land surveyor.
6. If the final map divides the land into 15 lots or less, the governing body or its authorized representative or the planning commission may, if reasonably necessary require the map to comply with the provisions of subsection 5.
7. Upon approval, the map must be filed with the county recorder. Filing with the county recorder operates as a continuing:
(a) Offer to dedicate for public roads the areas shown as proposed roads or easements of access, which the governing body may accept in whole or in part at any time or from time to time.

accept in whole or in part at any time or from time to time.

https://www.leg.state.nv.us/NRS/NRS-278.html

55/78

ROR024171

25603

#### NRS: CHAPTER 278 - PLANNING AND ZONING

(b) Offer to grant the easements shown for public utilities, which any public utility may similarly accept without excluding any other public utility whose presence is physically compatible.
 8. The map filed with the county recorder must include:

 (a) A certificate signed and acknowledged by each owner of land to be divided consenting to the preparation of the map, the dedication of the roads and the granting of the easements.
 (b) A certificate signed by the clerk of the governing body or authorized representative of the governing body or the secretary to the planning commission that the map was approved, or the affidavit of the person presenting the map for filing that the time limited by subsection 1 or 2 for action by the governing body or its authorized representative or the planning commission has expired and that the requirements of subsection 5 have been met. A certificate signed by yor planning commission determined that a public street, easement or utility easement which will not remain in effect after a merger and resubdivision of parcels conducted pursuant to <u>NRS 278.4925</u>, has been vacated or abandoned in accordance with <u>NRS 278.480</u>.
 (c) A written statement signed by the treasurer of the county in which the land to be divided is located indicating that all property

accordance with <u>NRS 278.480</u>.
(c) A written statement signed by the treasurer of the county in which the land to be divided is located indicating that all property taxes on the land for the fiscal year have been paid.
9. A governing body may by local ordinance require a final map to include:
(a) A report from a title company which lists the names of:
(1) Each owner of record of the land to be divided; and
(2) Each holder of record of a security interest in the land to be divided, if the security interest was created by a mortgage or a deed of trust.

deed of trust.

(b) The signature of each owner of record of the land to be divided.
 (c) The written consent of each holder of record of a security interest listed pursuant to subparagraph (2) of paragraph (a), to the preparation and recordation of the final map. A holder of record may consent by signing:

preparation and recordation of the final map. A holder of record may consent by signing:

(1) The final map; or
(2) A separate document that is filed with the final map and declares his or her consent to the division of land.
10. After a map has been filed with the county recorder, any lot shown thereon may be conveyed by reference to the map, without further description.
11. The county recorder shall charge and collect for recording the map a fee set by the board of county commissioners of not more than \$50 for the first sheet of the map plus \$10 for each additional sheet.
12. A county recorder who records a final map pursuant to this section shall, within 7 working days after he or she records the final map and any supporting documents; or
(a) A duplicate copy of the final map and any supporting documents. The map and supporting documents must be in a form that is acceptable to the county recorder and the county assessor.
(Added to NRS by 1979, 1506; A 1979, 1506; 1989, 503; 1991, 281, 1385; 1993, 1358, 2576; 1995, 199, 710; 1907, 2430; 1999, 790; 2001, 1561, 1970, 2813, 3218; 2003, 227, 2787; 2011, 1199)

#### Amendment of Plats, Surveys and Maps

NRS 278.473 Certificate of amendment to correct or amend recorded plat, survey or map if correction or amendment does not change location of survey monument, property line or boundary line: Request; preparation, contents and recordation.
1. To correct an error or omission in or to amend any recorded subdivision plat, record of survey, parcel map, map of division

into large parcels or reversionary map, if the correction or amendment does not change or purport to change the physical location of any survey monument, property line or boundary line, a certificate of amendment must be requested and recorded pursuant to this section.

section.
A certificate of amendment may be requested by:

(a) The county surveyor to make a correction or amendment which affects land located within the boundaries of an unincorporated area or Carson City;
(b) The city surveyor or a professional land surveyor appointed by the governing body of the city to make a correction or amendment which affects land located within an incorporated city;
(c) The planning commission if authorized by local ordinance; or
(d) A professional land surveyor registered pursuant to <u>clupter 625</u> of NRS.
3. If a certificate of amendment is requested to correct or amend a record of survey, the surveyor who:

(a) Requests the certificate of amendment; or
 (b) Is responsible for an error or omission which is to be corrected,
 (c) shall prepare and record the certificate of amendment within 90 days after the surveyor receives notification of the request made pursuant to subsection 2. If the surveyor is no longer professionally active, the county surveyor, city surveyor or a professional land surveyor appointed by the governing body shall prepare and file the certificate.
 4. The certificate of amendment must:

4. The certificate of amendment must:

(a) Be in the form of a letter addressed to the county surveyor, the city surveyor, a professional land surveyor appointed by the governing body of the city or, if authorized by local ordinance, the planning commission;
(b) Specify the title, legal description and recording date of the document being corrected or amended;
(c) Concisely state the data being changed and the correction or amendment;
(d) Be dated, signed and sealed by the surveyor preparing the certificate; and
(e) Contain the following statement, dated and signed by the county surveyor, city surveyor or a professional land surveyor appointed by the governing body:

I hereby certify that I have examined the certificate of amendment and that the changes to the original document specified therein are provided for in applicable sections of <u>NRS 278.010</u> to <u>278.630</u>, inclusive, <u>625.340</u> to <u>625.380</u>, inclusive, and local ordinances adopted pursuant thereto, and I am satisfied that this certificate of amendment so amends or corrects the document as to make it technically correct.

5. Upon the recording of a certificate of amendment, the county recorder shall cause a proper notation to be entered upon all recorded sheets of the original document being amended, if the county recorder does not maintain a cumulative index for such maps and amendments. If such an index is maintained, the county recorder shall direct an appropriate entry for the amendment. (Added to NRS by 1977, 1505; A 1979, 1500; 1987, 380; 1989, 795; 1991, 1151; 1993, 2577; 1997, 2432)

https://www.leg.state.nv.us/NRS/NRS-278.html

56/78

ROR024172

#### NRS: CHAPTER 278 - PLANNING AND ZONING

(b) Access to the digital map and any digital supporting documents. The map and supporting documents must be in a form that is

acceptable to the county recorder and the county assessor. [31:110:1941; 1931 NCL § 5063.30] (NRS A <u>1973, 1774; 1977, 1507; 1979, 1502; 1981, 1160; 1985, 1689; 1987, 381; 1991, 1152, 1891; 1993, 580, 2581; 1997, 2437; 1999, 792; 2001, 1564; 2003, 2790)</u>

NRS 278.4925 Merger and resubdivision of land without reversion to acreage: Authority; procedure; delineation of remaining streets and easements; crediting of security.
1. An owner or governing body that owns two or more contiguous parcels may merge and resubdivide the land into new parcels or lots without reversion to acreage pursuant to <u>NRS 278.490</u>.
2. Parcels merged without reversion to acreage pursuant to this section must be resubdivided and recorded on a final map, parcel map or map of division into large parcels, as appropriate, in accordance with <u>NRS 278.320</u> to <u>278.4725</u>, inclusive, and any applicable local ordinances. The recording of the preexisting parcels or lots on a final map, parcel and the simultaneous resubdivision of that single parcels into a single parcel and the simultaneous resubdivision of that single parcel into parcels or lots of a size and description set forth in the final map, parcel map or map of division into large parcels, as appropriate. appropriate.

3. With respect to a merger and resubdivision of parcels pursuant to this section, the owner or governing body conducting the merger and resubdivision shall ensure that streets, easements and utility easements, whether public or private, that will remain in effect after the merger and resubdivision, are delineated clearly on the final map, parcel map or map of division into large parcels, as

effect after the merger and resubdivision, are demented clearly on the mar map, parcet map or map of division into large parcets, as appropriate, on which the merger and resubdivision is recorded.
4. If a governing body required an owner or governing body to post security to secure the completion of improvements to two or more contiguous parcels and those improvements will not be completed because of a merger and resubdivision conducted pursuant to this section, the governing body shall credit on a pro rata basis the security posted by the owner or governing body toward the same purposes with respect to the parcels as merged and resubdivided. (Added to NRS by <u>1999, 784</u>)

NRS 278.4955 Requirements for submitting map of reversion.

 The map of reversion submitted pursuant to <u>NRS 278.490</u> must contain the appropriate certificates required by <u>NRS 278.376</u> or the original division of the land, any agreement entered into for a required improvement pursuant to <u>NRS 278.380</u> for the original division of the land, and the certificates required by <u>NRS 278.496</u> and <u>278.4965</u>. If the map includes the reversion of any street or easement owned by a city, a county or the State, the provisions of <u>NRS 278.480</u> must be followed before approval of the

map.
2. The final map of reversion must:

(a) Be prepared by a professional land surveyor licensed pursuant to <u>chapter 625</u> of NRS. The professional land surveyor shall state in his or her certificate that the map has been prepared from information on a recorded map or maps that are being reverted. The professional land surveyor may state in the certificate that he or she assumes no responsibility for the existence of the monuments or for correctness of other information shown on or copied from the document. The professional land surveyor shall include in the certificate information which is sufficient to identify clearly the recorded map or maps being reverted.
(b) Be clearly and legibly drawn in black permanent ink upon good tracing cloth or produced by the use of other materials of a permanent nature generally used for such a purpose in the engineering profession. Affidavits, certificates and acknowledgments must be legibly stamped or printed upon the map with black permanent ink.
3. The size of each sheet of the final map must be 24 by 32 inches. A marginal line must be drawn completely around each sheet, leaving an entirely blank margin of 1 inch at the top, bottom and right edges, and of 2 inches at the left edge along the 24-inch dimension.

dimension

4. The scale of the final map must be large enough to show all details clearly, and enough sheets must be used to accomplish this

5. The particular number of the sheet and the total number of sheets comprising the final map must be stated on each of the sheets, and its relation to each adjoining sheet must be clearly shown.
6. Each fitture conveyance of the reverted property must contain a metes and bounds legal description of the property and must include the name and mailing address of the person who prepared the legal description. (Added to NRS by 1993, 2558; A 1997, 1066, 2438; 2003, 2791)

NRS 278.496 Requirements for presenting map of reversion for recording. 1. A map of reversion presented for recording must include a certificate signed and acknowledged, pursuant to <u>NRS 240.166</u>, 240.1665 or 240.167, by each person who is an owner of the land consenting to the preparation and recordation of the map for the

240.1665 or 240.167, by each person who is an owner of the rand consenting to the preparation and recording to include:
2. A governing body may by ordinance require a map of reversion presented for recording to include:
(a) A report from a title company which lists the names of:
(b) Each owner of record of the land; and
(c) Each holder of record of a security interest in the land, if the security interest was created by a mortgage or a deed of trust.
(b) The written consent of each holder of record of a security interest listed pursuant to subparagraph (2) of paragraph (a), to the preparation and recordiation of the map of reversion. A holder of record of a security interest may consent by signing:
(c) The map of reversion; or
(d) The map of reversion; or
(e) A consent that is recorded with the map of reversion and declares his or her consent to the reversion, if the map

(2) A separate document that is recorded with the map of reversion and declares his or her consent to the reversion, if the map contains a notation that a separate document has been recorded to this effect.

For the purpose of this section, the following shall be deemed not to be an interest in land:

(a) A lien for taxes or special assessments.
(b) A trust interest under a bond indenture.
(Added to NRS by <u>1993, 2559</u>)

NRS 278.4965 Map of reversion must include certificate of approval from appropriate person. A map of reversion presented to the county recorder for recording must include a certificate by the clerk of the governing body or the planning commission or other authorized person stating that it approved the map. (Added to NRS by <u>1993, 2559</u>)

Parks and Playgrounds for Residential Developments

https://www.leg.state.nv.us/NRS/NRS-278.html#NRS278Sec4925

61/78

ROR024173



ROR024174

# 19.16.050

## **TENTATIVE MAP**

A. Purpose

The provisions of this Section set forth the administra-tive and procedural requirements for the subdivision of land by means of a tentative map. The tentative map process requires Planning Commission review and ac-tion.

532)·

**B.** Applicability

Whenever a division of land is proposed that does not meet the criteria for a parcel map, the applicant shall file a tentative map of the proposed subdivision with the Secretary of the Planning Commission at the office of the Department. The preparation and submission of a tentative map shall be in compliance with the prov-sions of NSC Chapter 2728 and any additional regula-tions contained in this Title.

- C. Conformance with Zoning Requirements
  - Conformance with Zaning Requirements
     No application for a tentative map is eligible for approval unless it is determined that the proposed subdivision will be in conformance with all applicable zoning regulations, including classification of the site; and all zoning, master plan or site plan approvals for the site, including all applicable provisions of this Title; the zoning classification of the site; and all zoning, master plan or site plan approvals for the site, including all applicable conditions that are in effect. If the proposed subdivision to accept or process an application for a tentative map until the applicant has made any necessary application for rezoning or site development plan review, or both; the Planning Commission has made a recommendation in support of the zoning-related application(s); and a Cty Counch hearing date has been set for the zoning-related application(s).
     Event as otherwise annuifed in Parament (4).
  - Except as otherwise provided in Paragraph (4) of this Section (C), in cases where approval of a rezoning or a site development plan review by the City Council is necessary before a tentative map can be approved:
    - a. The Director shall withhold presentation of the tentative map to the Planning Commission until at least two weeks after the Giy Council's final approval of the reconing or site development plan review application, or both; and
    - b. The Director may extend the time for reviewing the tentative map if the Counci's rezoning or site development plan approval requires that additional issues be addressed or changes

City of Las Vegas Unified Development Code

Map Typical 19.16.050 **Review Process** Tentative Map (TMP) Fre-Application Meeting w/Department of Planning Planning Commission Submittal Planning Routes Submittal Design Review Team (DRT) - Staff Review ↓ Decision - Public Hearing or Non-Public Hearing Planning Commission Meeting Recommendation Approval or Denial No Denied Appealed? Approved Yes Submittal of Traffic and Drainage Studies Denied Approved Thathic Studies take from 14 io 30 days to complete first review, winage Studies take approximately 14 days to complete fust review CityCooncil Ł Conditional Approva of Studies 1 1 st Review of 1 Improvement Plans must be completed prior to submission Submittal of Civil of Final Map Technical Review Improvement Plans Page 417 March 16, 2011 Chapter 19.16

> Motion Exhibit Page 020 FORE000153

> > ROR024175

25607

25584

Sec.

Tentative

#### made before map approval can occur.

. .::

Ż

्रं

d ł

e... 1

3

Except as otherwise provided in Paragraph (a)offthis Section (Q) in cases where are accurately is unnecessary and the Panning Commission is authorized to take final action on a site development plan review, the Offsector shall withoud presentation of the tentative map to the Planning Commission until at least two weeks after the Planning Commission has approved the application for site development plan review. з.

NotwithstandbrganycrowisionofParagraphs(2)and (3) above relative to the timing of the presentation of a tentative map, a subdivider or representative may elect an alternative procedure whereby a tentative map application may be submitted and processed concurrent with any related application for reacoing or site development plan roview. The intern to elect the alternative procedure should be indicated at the time of the pre-application conference and the election must be made at the time of submitted of the tentative map application on a form provided by the Department. In the case of any such election: 4,

 The election to use the alternative procedure and the Director's acceptance of a tentative map application as complete shall be deemed to constitute the parties' mutual consent to extend the time limits pursuant to NRS 278350; and and

Final action on the tentative map may not occur until final action has been taken on any related rezoning application, site development plan review, or both.

5. The Director's obligation to withhold action or ability to extend time under Paragraph (2) is subject to the time limits referred to in NR3278.350, as they may be extended by mutual consent. In addition, the Director's failure to comply with any obligation described in this Subsection shall not be deemed a violation subject to ciminal or administrative action and shall not invalidate any action taken.

### (<u>)ni 6782 § 2, 10402/13</u>‡

D. Procedure.

Tentative maps shall be processed in accordance with the procedures and standards set forth in the remain-ing sections of this Section.

Page 418 Chapter 19.16



#### E. Pre-Application Conference Required

 $a^{\sim}$ 

Before submitting an application for tentative map, the subdivider or a representative shall attend a pre-appli-cation conference with the Department to obtain the Department's assessment of the proposed (entative map and notice of any changes necessary to billing the application into conformance with City requirements.

#### Application - Form -- Copies

F.

Application – Form – Copies A complete application for a tertative map shall be made to the Plancing Comunision on a separate ap-plication for a tentative map shall be accompanied by a sufficient number of copies, as determined by the Director, each twenty-four by thry-six inches in size, of a tentitive map drawing and contain the items setforth in Appendix 8 to this fills. The drawing shall be made at an engineer's scale and should be such that it will fail notes than seventy-four portant of the sheet. A scale of 1~=20' is preferred, with 1~=40' i=10' and 1~=200' the next most preferred scales. If the Director determines that the tentative map will not fit on a twenty-four by thirty-six inch drawing such that all pertinent informa-tion is chard legible, the Director may approve the use of a larger map size that does not exceed thirty-six by forty-sight index.

G. Application - Determination of Completeness

The Director shall determine if the application is com-plete and includes all required data and information nacessary to conduct a complete evaluation, Within free working days after submitted of a tentrative map ap-plication, the Ofrector shall

- Accept the application as complete and begin the review process, scheduling the map for consideration on the next available Planning Commission agendator
- Provide written notice to the applicant specifying the deficiencies of the application. Such notice is sufficient if it has been delivered, mailed or faxed to the applicant. The Director shall take no further action on the application until the deficiencies are remedied.

#### H. Application -- Review

March 16, 2011

Upon determining that the tentative map application is complete, the Director shall cause review of the ap-plication and preparation of a staff report. The Director shall coordinate the review of the application by other departments and shall incorporate appropriate (ccom-mendations by those Departments into the staff report,

City of Les Vegas Unified Development Code

Motion Exhibit Page 021 FORE000154

ROR024176

## 25608

The report shall be made available to the applicant, if possible, at least five days before the Planning Convulssion meeting for which the application is scheduled to be heard. The Diractor shall recommend any changes in the design of the proposed subdivision necessary to achieve the purposes of this Title.

3. S. S.

). Tentative Map Requirements

....

a -

à

÷

÷

A tentative map shall indicate, without limitation:

- Demonstration of compliance with the necessary traffic circulation and access requirements set forth in this Title, including those relating to streets, access points, driveways, and site visibility restriction zones, as well as compliance with LVMC 19:02.170 and 19:02.280)
- Demonstration, by means of preliminary drawings, of compliance with good traffic control practices and applicable standards and ordinances, as determined by the institution interes;
- Demonstration of compliance with the requirements of the Title regarding residential parking, waits and landscaping; and
- Demonstration of how each parcel will be served by the public server system including the proposed sanitary server by out.
- Any and all trails that are necessary to be provided in accordance with the City's Master Plan and ordinances.
- J. Proposed Perimeter Grades
  - It is the interviol fine City to minimize to the extent possible those instances in which grade changes result in large expanses of monotorous wails facing adjacent property or public streats. Type "B" and Type "C" drainage and cross-fall streets, while undestrable, may be allowed on a cate-by-case basis as measures to miligabe large expanses of monotonous wails.
  - Each tentative map application must include, for all sites, a legible schematic cross section drawing which:
    - a. Has a minimum size of eleven induces by severateen induces and a maximum size of L, twenty-four inches by thirty-skinches;
    - b. Has an exaggerated vertical scale, with labeled horizontal and vertical dimensions at the property lines;

City of Las Vegas Unified Development Code

March 16, 2011

c. Shows the maximum grade differentials;

 Includes the existing and proposed condition elevations on the cross sections; . .

- e. Includes cross sections that extend a minimum of one humdred feet beyond the limits of the project at each property line, showing the location and finish floor elevations of adjacent structures. Measurements shall be made from the centerline of adjacent streads, or from the property line where no streat exists. The Dopartment may require cross sections for up to one hundred feet beyond the property line with ecenterline of an ebutting street, whichever is greater, and
- Includes cross sections, to scale, for maximum wall heights, typical wall heights and wall elevations.
- When considering the testative map application, the Planning Commission shall take into account the submitted plan of proposed project perioneter gradies. Approval of the tentative map shall constitute approval of the associated plan of project perimeter grades.
- 4. If the final drainage and grading plan for the project changes an approved plan for project perimeter grades by more than two feet in either direction, as determined by the Director of by the Director of Public Works, the tentative map and a new project perimeter grade plan must be reviewed and approved by the Pfanning Commission as in the first instance. Nothing In this Paragraph (4) affects the application of the maximum retaining wall height Emilations contained in this Title.
- K. Parks And Playgrounds In Lieu Of Residential Construction Tax

A subdMder who desires to construct parks or playgrounds in lieu of paying the residential construction fax described in LVMC Chapter 4.24 shall show such parks or playmounds on the tentative map, demonstrating that the parks and playgrounds will conform to all applicable City standards, regulations, plans and policies regarding the construction of such facilities in lieu of paying the tax.

#### Forwarding Copy of Map

 In connection with an application for tentative map that proposes to subdivide land within one mile of the boundary of an unincorporated area of the county, the City shall forward a copy of



Page 419 Chapter 19.16

Motion Exhibit Page 022 FORE000155

ROR024177

## 25609

25586

### 1978

۰. ÷

the proposed map to the Clark County Planning Commission or its designated representative, as required by NRS 278.345.

fer .

- In connection with any application for bantative map, the City shall forward a copy of the proposed map to the Citark County School District and to any general improvement district in which the property is located, as required by NRS 278.346 and 278.347.
- Comment and action by the agencies described in this Subsection concerning the proposed map shall be in accordance with and subject to the provisions of NRS 278.345 to 278.347, inclusive.

#### M. Planning Commission Review

1. A. A. 1.

ł

ŧ

٠,

÷

. . .

The Planning Commission shall conduct its review and take action on the application for tentative map in accordance with NPS Chapter 278, and within the time frames set forth in NPS 278.349 and 278.359,

### N. Revisions or Amendments to Tentative Map

In the event that Planning Commission approval of a tentative map is contingent upon significant revisions or amendments, the applicant shall submit to the Olrector four new prints of the revised tentative map incorporating such revisions or emendments before the submission of an application for final map.

- O. Recordation Time Limits
  - If a final map is not approved and recorded within:
    - Fouryears following the date of approval of the tentative map;
    - b. Two years following the date of approval of a previously-recorded final map covering a portion of the tentalive map; or
    - c. Two years following an extension of time granted pussions to Subsection (P) of this Section, the tentative map application and approval shall lapse and a new tentative map shall be required.
  - 2. For a phased project, the first of a series of final maps covering a portion of the approved tentative maps must be approved and recorded within four years following the date of approval of the tentative map. Subsequent final maps must be approved and recorded within way resultively the date of the approval of the previously recorded final map, unless an extension is granted pursient to Subsection (P) of this Section, or all further

Page 420 Chapter 19.16



City of Las Vegas

proceedings concerning the subdivision shall be terminated.

#### P. Recordation Extension of Time

1.197

By delegation, the Director, upon application, may grant a single two-year extension of three within which to present and record a final map or any one of a seties of final maps covering a portion of the tentative map, except that no extension may be granted it is final map, or the first in a series of final maps. Is not recorded within four years following the date of approval of the tentative map. In order to qualify for an extension of time under this subsection, application therefore must be made prior to expiration of the approval.

Q. Appeals

March 16, 2011

Any person aggreved by the final action of the Planhing Commission with respect to a tentative map may appeal that action, in writing, to the City Council within seven days after receiving written notice of the decision. All appeals shall be filed with the Director and he accomparied by a nonrefundable fee as a set forth in the fee schedule. The City Council shall hear the appeal within thirty days after the appeals filed.



Motion Exhibit Page 023 FORE000156

ROR024178

25610

ĩ



ROR024179

# 19.16.040

### PARCEL MAP

As Purgose

- -- .

The provisions of this Section set forth the admiristra-tive and protectural requirements for the division of bad by a pracefrman. The parter frag process does not require Planning Commission or City Council action.

9, Applicability

Whenever a division of ital fitopenty into four or fewer-fots is proposed for purposes of sale transfer or devel-opment, the submittal, appeared and records on of a packet new traumier. Parcent mays shall be processed in accordance with the proceedures and standards set forth in the remaining sections of this Section.

C. Application - Form and Copies

The owner of property to be civited by means of the parcel map process shall file with the Director an appli-cation on a form to be provided by the Department and maje evaluable to the public. The complete pared starp application submits for a trial be accompanied by a suf-ficient number of copies, as determined by the Director, of a whether four by thirty-two indicational of a large of the director map drawing and shall contain the items set forth in Appendix A to this Tale.

D. Application - Review

Epon determining that a pareet map application is complete, the Directorshall cause review of the applica-tion for a parent space of the information of the affected departments. This /velow shall be conducted within the time period specified by NRS Chapter 278;

6. Approval - Determination

The Director, in conjunction with the Director of Pub-Bic Works, shell determine whether or not a partel map compiles with this Section. Unout determining, pusc-ant to this Section, that all conditions and recultments have been met and that all appropriate derutification . Signatures are complete, the Director and the Director of Public Works shall give final approval for the parcet map, sign the appropriate certifications, and pelease the parcet map for recordation.

F. Approval - Compliance

1

-

Approval of a parcel map shall be contingent upon a determination that the map said the proposed generation of the proposed generation and the providence of the same set of

City of Liss Vegas United Development Coda March 16, 201 )

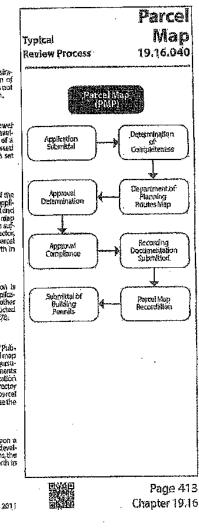
> Motion Exhibit Page 016 FORE000149

> > ROR024180





1



Subsections (G) to (S), inclusive, of this Section.

#### G. Water Supply Systems

4

÷ ŝ

4.1

÷

.

Ξ.

Water supply systems shall be installed and maintained in accordance with City standards, Las Vagas Valley Water District standards, Clark County District Board of Health standards of Stale of Nevada standards, which ever are applicable. Approval of a pacel map does not in any manner ensure the adequacy or availability of future water supplies to service the proposed develop-ment.

10

#### H. Sanitary Sewer Collection and Disposal Systems

Sanitary sewer collection and dispaced systems required, installed and maintained in accordance with CRy standards. Unless septic systems are permitted by the Clark County Health District, contraction to the pub-lic sanitary sewer system shall be required improvements are deterred, a public improvements covenant which runs with the land health be recorded which ensures future installation of any deferred im-provements.

I. Public Street Access

All lots resulting from the division of land in accordance with the parcel map process shall have frontage on a public street or access to a public street via a private street or private drive. Public street dedications to en-sure lot access or the continuity of necessary public streets adjacent to or through the parcel map site also may be required, as necessary, by the Department of Public Works.

# I. Lots Less Than Two And One-Half Acres -- Access By Way of All-Weather Street Required

All lots resulting from the division of land in accordance with the parcel map process that are less than two and one-half acces in size shall have access by way of an all-weather street which meets the requirements of the Ar Pollution Control Regulations of the Cark County Dis-trict Board of Heatth. Proof of legal access to the parcel map alte may be required to be submitted prior to ap-proval of the parcel map.

#### K. Public Improvements

Except as otherwise specifically provided in this Sub-section or in a development agreement, all public im-provements adjacent to and, if proposed, interior to the parcel reps site shall be fully installed, to current City standards, before the parcel map is released for recordation. The Director of Public Works is authorized to allow the installation of public improvements or any

Page 414 Chapter 19.16



portion thereof to be delayed for any of the following reasons, but only if the applicant provides security. In accordance with Suitscellon (Q), for the installation of all improvements so delayed prior to the release of the security of the reason to the security of the parcel map for recordation:

*:* 

- The parcel map will create large lots upon which no immediate development is intended; ٦.
- The parceimap site is located more than six handred sixty feet (one nominal block) from existing full or partial improvements;
- The parcel map site is located in an area where partial or full public street improvements are not customary: з.
- The parcel map sits is located in an area where no street improvements currently existent brownews been obligated by means of a public improvements covenant, a covenant running with land a greement, a valid outstanding condition of approval for zoning or site development plan exiters, a budget appropriation or signed contract, or another similar document or evidence of commitment; or 4,

Other adenuating site-related circumstances exist.

**Dust Control Improvements** 

The applicant shall be responsible for the installation of all dust control improvements that may be required under applicable law, or the contribution of moneys in lieu of improvements, on all public streets adjacent to the parcel map site. Bonds will not be allowed in lieu of improvements for dust control improvements.

#### M. Private Street Improvements

Private streets shall be constructed to applicable City standards,

N. Flood Control Requirements

A parcel map site two gross arcs or larger in size shall comply with the requirements of UMC Trie 20, relat-ing to flood control. A parcel map size smaller than two acres gross may be required to meets uch requirements if the site is determined by the Department of Public. Works to be in an arcs of known flooding or if the size is in an area of unknown flood potential.

O. Completion of Dedication and Required Improvements

Prior to or concurrent with the release of the parcel map for recordation, all dedications and required improve-

City of Las Vegas Unified Development Code March 16, 2011



Motion Exhibit Page 017 FORE000150

ROR024181

## 25613

ments shall be completed, unless additional time has been granted pursuant to Subsection (%) for the installa-tion of improvements shall be secured by means of a recorded coverant un-hing with land agreement or asoftnerwise provided un-der LVMAC Chapter 13.02.

P. Memorandum of Oaths and Certificate of Surveyor

The parcel map shall include the memorandum of oaths described in NRS 625.320 and the certificate of the surveyor required pursuant to NRS 278.375.

Q. Recording - Documentation Requirements

A parcel map presented for recording shall include the following items:

- A report from a tille company which lists the names of each owner of record of the land to be divided and each bodier of record of a security interest in the land to be divided, if the security interest we created by a mortgage or a deed of rust. Thereport must be updated as necessary so that it is current within seven days of the date the map is released for recording;
- The written consent of each holder of record of a security interest described in Paragraph (1), consenting to the preparation and recording to the parcel map. A holder of record may consent by signing the parcel map or a separate document that is filed with the parcer map and that doclares his consent to the division of land; z.
- Certificates that are in substantial compliance with Appendix 5; and
- All other information required by NRS Chapter 278.
- R. Recordation

The parcel map shall be recorded within one year after the map has been approved by the City, or such ap-proval shall become null and void. The approved parcel map and any cowands shall be filed and recorded with the County Recorder prior to the sale or transfer of hand that is included within a parcel map. Immediately fol-fowing recordation of the parcel map, the surveyor (or a designee) shall submit to the Director a reproducible copy of the recorded parcel map or a compatible digital format (or both, Il required by the Director).

City of Las Vegas Unified Development Code March 16, 2011

1000

No building permit shall be issued for any structure on property within a parcel map land civision until:

- The parcel map has been recorded with the County Recorder;
- A reproducible copy of the recorded parcel map has been filed in accordance with Subsection (R);
- All required publics treets and easements, including access from public streets to the parcels, have been dedicated; and
- Required street improvements have been constructed or their construction adequately requestion guaranteed.
- T. Appeals

Appress Any passon aggriseved by a decision of the Director or the Director of Public Works to approve or deny a parcel map may appeal to the Planning Commission in with-ing within fifteen days after receiving written notice of the decision. All appeass of parcel may decisions shall be fited with the Director and be accompanied by a nonrefundable fee as set forth in the fee stheckle. The Planning Commission shall hear the appeal within thir-ty days ofter the appeal is filled. If the appeal within thir-ty days ofter the appeal is filled. If the appeal within the the applicant shall have seven days in which to file an appeal with the City Council. The City Coundistall hear the appeal within thirty days after the appeal to the City Councils filted. All appeasing anteed by the Planning Commission shall be forwarded automatically to the City Council for final action.

# Page 415 Chapter 19.16

### Motion Exhibit Page 018 FORE000151

ROR024182

25614

ŝ i

I

4 • . . Street.  $\mathcal{D}^{\mathcal{U}}$ ... 1

Ì . . City of Las Vegas Unified Development Code Page 416 Chapter 19.16

March 16, 2011

Motion Exhibit Page 019 FORE000152

ROR024183

. .

# 25615



ROR024184

			Electronically Filed			
			10/19/2016 01:45:30 PM			
	1		No + blum			
	2	OGM	CLERK OF THE COURT			
	3	DISTRICT				
	4	CLARK COUNTY, NEVADA				
	5	ROBERT N. PECCOLE and NANCY A.				
	6	PECCOLE, individuals, and Trustees of the ROBERT N. and NANCY A. PECCOLE				
	7	FAMILY TRUST,				
	8	Plaintiffs,				
	9	vs.				
	10	FORE STARS, LTD., a Nevada Limited Liability Company; 180 LAND CO., LLC., a	CASE NO. A-16-739654-C			
	11	Nevada Limited Liability Company; SEVENTY ACRES, LLC., a Nevada Limited	DEPT. NO. VIII			
	12	Liability Company; EHB COMPANIES, LLC., a Nevada Limited Liability Company;				
	13	THE CITY OF LAS VEGAS; YOHAN LOWIE, an individual; VICKIE DEHART,				
	- 14	an Individual; FRANK PANKRATZ, an individual,				
	15	Defendants.				
	16					
		17 ORDER GRANTING CITY OF LAS VEGAS' MOTION TO DISMISS				
	18					
	19					
	20					
	21	Jimmerson of the Jimmerson Law Firm, P.C., appeared on behalf of Defendants Fore Stars,				
	22	Ltd., 180 Land Co., LLC, Seventy Acres, LLC, Yohan Lowie, Vickie DeHart and Frank				
23 Pankratz; Steven R. Hackett of Sklar Williams, PLLC appeared on behalf of Defendant						
24 Companies, LLC; and Donald H. Williams of Williams & Associates, and Lance C. E						
	25	Holland & Hart LLP appeared on behalf of Defendants Peccole Nevada Corporation, Bruce				
	76 Trust, Leann P. Goorjian 1976 Trust, Lisa P.					
	27	Miller 1976 Trust, Larry Miller, Lisa Miller, William Peccole 1982 Trust, William Peccole and				
	28					
	DOUGLAS E. SMITH District Adge					
	DEPARTMENT EIGHT LAS VEGAS NV 89155	· ·	·			
			FORE000401			

ROR024185

25617

	<u> </u>	IJ	
-		I	
		ļ	
1	Wanda Peccole 1991 Trust, William Peccole and Wanda Peccole 1971 Trust, and the William		
2	Peter and Wanda Peccole Family Limited Partnership.	I	
3	The Court having fully considered the motion, the Plaintiffs' opposition thereto, the		
4	City's reply and all other necessary papers on file therein, hearing oral argument, and good		
5	cause appearing, finds as follows:	ł	
6	1. The Amended Complaint alleges the following claims against the City of Las		
7	Vegas ("City"):		
8	(a) The City Director of Planning certified a parcel map marging three lots		
9	constituting the site of Badlands Golf Course. Amended Complaint ¶ 47, 49.		
10	(b) The Planning Director did not follow the procedures for a tentative map in		
11	certifying the parcel map. Amended Complaint \$\$50, 51.		
12	(c) The City accepted applications for a general plan amendment, zone change and	ł	
13	site development review for the site of the Badlands Golf Course and has scheduled a hearing	ĺ	
14	before the Planning Commission on the applications. Amended Complaint ¶ 53.		
15	2. Defendants Fore Stars, Ltd., 180 Land Co., LLC, Seventy Acres LLC, Yohan		
16	Lowie, Vickie DeHart and Frank Pankratz filed a Joinder to the City of Las Vegas' Motion to		
17	Dismiss Amended Complaint on October 5, 2016.		
18	3. Defendant EHB Companies, LLC filed a Joinder to the City of Las Vegas'		
19	Motion to Dismiss Amended Complaint on October 6, 2016.		
20	4. Section 19.16.040(T) of the City's Uniform Development Code ("UDC")		
21	provides an administrative appeal process for a person aggrieved by the decision of the		
22	Planning Director to approve a parcel map:		
23	Any person aggrieved by a decision of the Director or the Director of Public Works to approve or deny a parcel map may		
24	appeal to the Planning Commission in writing within fifteen days after receiving written notice of the decision. All appeals of		
25	parcel map decisions shall be filed with the Director and be accompanied by a nonrefundable fee as set forth in the fee		
26	schedule. The Planning Commission shall hear the appeal within thirty days after the appeal is filed. If the appeal is denied, the		
27	applicant shall have seven days in which to file an appeal with		
28	2		
· · ·			
	FORE000402	ſ	

and the second second

 $\cdot$  r

and a short

;

ì

:

Í

İ

Ì

1

ROR024186

25618

	· · · · · · · · · · · · · · ·	
1	the City Council. The City Council shall hear the appeal within	
2	thirty days after the appeal to the City Council is filed. All appeals granted by the Planning Commission shall be forwarded	
3	automatically to the City Council for final action.	
4	5. A party is required to exhaust available administrative remedies before seeking	
5	relief from the district court. Benson v. State Engineer, 131 Nev, 358 P.3d 221, 224	
6	(2015). In Allstate Insurance Co. v. Thorpe, 123 Nev. 565, 571, 170 P.3d 989, 993-94 (2007),	
7	the Nevada Supreme Court stated:	ļ
8	While in the past we have held that the failure to exhaust administrative remedies deprives the district court of subject-	
9	matter jurisdiction, more recently, in City of Henderson v. Kilgore, we noted that failure to exhaust all available	
10	administrative remedies before proceeding in district court renders the matter unripe for district court review. Nevertheless,	
11	whether couched in terms of subject-matter jurisdiction or ripeness, a person generally must exhaust all available administrative remedics before initiating a lawsuit, and	
12	failure to do so renders the controversy nonjusticiable. The exhaustion doctrine gives administrative agencies an opportunity	
13	to correct mistakes and conserves judicial resources, so its purpose is valuable; requiring exhaustion of administrative	
14	remedies often resolves disputes without the need for judicial involvement. [Emphasis added.]	
15		
16	6. Plaintiffs failed to exhaust the administrative remedies set forth in UDC	
17	19.16.040(T) prior to filing the instant action.	ļ
18	7. Plaintiffs' failure to exhaust their administrative remedies regarding the	
19	approval of the parcel map renders their claims against the City of Las Vegas nonjusticiable.	
20	8. Planning Commission decisions may be challenged in accordance with local	
21	ordinances adopted under NRS 278.3195. See City of North Las Vegas v. Eighth Judicial	
22	District Court ex rel. County of Clark, 122 Nev. 1197, 147 P.3d 1109 (2006). UDC 19.00.080(N) permits any person aggrieved in connection with the decision of any	
23	administrative officer or agency based upon or made in the course of the administration or	
24	the design of the second state design of the City Council	11
25	enforcement of any provision of the oppose in approximation of the	
26 27		
27		
20	3	
	FORE000403	

d,

under a di

:

ROR024187

25619

	· · · · · · · · · · · · · · · · · · ·
	9. City Council decisions also may be challenged in applicable law. NRS
3	278.0235 permits judicial relief or review of any final action, decision or order of the City
4	Council.
	10. In Eagle Thrifty Drugs & Markets, Inc. v. Hunter Lake Parent Teachers
6	Association, 85 Nev. 162, 165, 451 P.2d 713, 714 (1969), the Nevada Supreme Court held, in
	relevant part;
8	In Nevada it is established that equity cannot directly interfere with, or in advance restrain, the discretion of an administrative body's exercise of legislative power. This means that a court
9	could not enjoin the City of Reno from entertaining Eagle Thrifty's request to review the planning commission
10	In Nevada it is established that equity cannot directly interfere with, or in advance restrain, the discretion of an administrative body's exercise of legislative power. This means that a court could not enjoin the City of Reno from entertaining Eagle Thrifty's request to review the planning commission recommendation. This established principle may not be avoided by the expedient of directing the injunction to the applicant instead of the City Council. [Citation omitted.]
11	11. Plaintiffs have not exhausted their administrative remedies regarding the
12	applications pending hearing before the City Council. Plaintiffs' claims regarding the pending
	applications are nonjusticiable and cannot become justiciable until the completion of the City's
14	administrative procedures and judicial review of the final decision of the Las Vegas City
	Council pursuant to NRS 278.0235.
16 17	12. Plaintiffs contend that the actions of the City violate the Master Declaration of
17	Covenants, Conditions, Restrictions and Easements for Queensridge in effect as of July 25,
10	2000, when Plaintiffs Robert and Nancy Peccole purchased property within the Queensridge
20	common interest community.
20	13. UDC 19.00.080(J) provides:
22	No provision of this Title is intended to interfere with or abrogate or annul any easement, private covenants, deed
23	restriction or other agreement between private parties. In cases in which this Title imposes a greater restriction upon the use of land
24	or structures, the provisions of this Title shall prevail and control. By virtue of this Title, the City is not a party to and has no power
25	or authority to enforce private deed covenants, conditions or restrictions. Private covenants or deed restrictions which impose
26	conditions more restrictive than those imposed by this Title, or which impose restrictions not covered by this Title, are not
27	implemented nor superseded by this Title.
28	. 4
	· •
	FORE000404

ROR024188

25620

a

•	]]	
	.	
	1))	
	2	See also Western Land Co. v. Truskolaski, 88 Nev. 200, 495 P.2d 624 (1972) (a zoning
	3	ordinance cannot override privately-placed restrictions, and a trial court cannot be compelled to
	Ĩ	invalidate restrictive covenants merely because of a zoning change). The City ordinance is not
	5	inconsistent with Gladstone v. Gregory, 95 Nev. 474, 596 P.2d 491 (1979), cited by Plaintiffs.
	-11	Specifically, the Nevada Supreme Court noted that zoning regulations permitted two-story
•	6  	residences that restrictive covenants in the recorded declaration did not.
	- 1	14. NRS 278.4925 states, in pertinent part:
-	8	1. An owner or governing body that owns two or more
	9	contiguous parcels may merge and resubdivide the land into new parcels or lots without reverting the preexisting parcels to acreage
	10	pursuant to NRS 278.490.
	11	<ol><li>Parcels merged without reversion to acreage pursuant to this section must be resubdivided and recorded on a final map,</li></ol>
L.	12	parcel map or map of division into large parcels, as appropriate, in accordance with NRS 278.320 to 278.4725, inclusive, and any
•	13	applicable local ordinances. The recording of the resublivided name is a final man, parcel may or map of division into
	14	large parcels, as appropriate, constitutes the merging of the preexisting parcels into a single parcel and the simultaneous
	15	regulativision of that single narcel into narcels of lots of a SIZE
	16	and description set forth in the final map, parcel map or map of division into large parcels, as appropriate.
	17	15. Paragraph 47 of the Amended Complaint alleges that the subject parcel map
· .	18	
	19	merged three parcels into one.
	20	16. NRS 278.461(1)(a) provides: "[a] person who proposes to divide any land for
	21	transfer or development into four lots or less shall[p]repare a parcel map"
	22	17. The procedures applicable to the tentative and final maps are only applicable to
	23	transactions involving "five or more lots." NRS 278.320(1).
	24	18. The City Planning Director properly followed the procedure for approval of a
		parcel map rather than for a tentative map.
	25	19. Plaintiffs' allegations of fraud fail as insufficient pursuant to N.R.C.P. 9(b)
	26	because they are not pled with particularity and do not include averments as to time, place,
	27	identity of parties involved and the nature of the fraud. This is all the more so since the
	28	5
		FORE000405

i. 

ROR024189

25621

	and the second
[ ]	
-	
•	
1	Plaintiffs have voluntarily dismissed the Peccole Defendants who allegedly engaged in said
2	alleged fraud.
3	20. Plaintiffs cannot prove a set of facts under which the City can be guilty of fraud
4	because both the City Council and City Planning Commission have yet to vote.
5	21. Plaintiffs are alleging a conspiracy, but that would be a criminal matter. What
6	they are trying to do is stop an administrative arm of the City from doing their job so that they
7	cannot make a recommendation to the City Planning Commission.
8	22. The Court does not understand what benefit the City Planning Commission
9	would receive in this alleged conspiracy. This allegation does not make sense to the Court. The
10	Court has experience with white collar crime prosecution and is familiar with conspiracies.
11	23. Plaintiffs' general and unsupported allegations of a "scheme" involving several
12	Defendants do not meet the legal burden of stating a fraud claim with particularity. There is
13	quite simply no competent evidence to even begin to suggest the truth of such scurrilous
14	allegations. Accordingly,
15	IT IS HEREBY ORDERED that Defendant City of Las Vegas' Motion to Dismiss is
16 17	hereby GRANTED; and
17	IT IS FURTHER ORDERED that the above-entitled action is DISMISSED as to
18	Defendant City of Las Vegas.
19 20	DATED this 19_ day of October, 2016.
20	A 13 AX
22	DISTRICT COURT JUDGE
23	
24	12t
25	
26	
27	
28	. 6
	FORE000406

	1 A	: 1		· .·		·· ; ·	
4						1	1
							· •
						ł.	1
1	11	<u>CERTIFICATE OF S</u>	ERVICE				
	2	I hereby certify that on			·		
	-	a copy of the foregoing parties by electronic set	was served on the				
	3	in the attorneys' folders	s in the Clerk's Office, by mailing,			Ì	
I	4	emailing or faxing to th	e following:				
	5		-			_	
	6	City of Las Vegas-City Attorney' Name	* Office Email		Select		
	7	Betsy Comeila	bcomella@lasvegasnevada.ooy	⊠	<b>₽</b>		
· · ·	1	Cindy Kelly	ckelly@lasyepasnevada.cov		V		
	8	Jeffry M. Dorocak, Esq.	idorocak@lasvegasnevada.gov		¥		
•	. 9	Kelil Hansen	<u>khansen@lasveoasnevada.gov</u>		P		
	10	Phillip R. Byrnes, Esq.	phyrnes@jasyegasnevada.gov		4		
	- 11	EHB Companies LLC			Select		
		Name Cynthia Callegaro	Emall <u>ccallegaro@ehbcompanies.com</u>	B	90iect		
· .	12	Todd Davis, Esq.	tdayls@ehbcompanies.com		<b>₽</b>		
÷ .	13			<u> </u>		_ !	
1	14	Gazda & Tadayon Name	Emañ	ы	Select		
	15	Office	gazdatadayonx3963@orojects.filevin	<u>e.com</u> 🖂	9 17		
		jenni	jsalas@gazdatadayon.com	. 5	1 <b>2</b>		
i	16	Kaye	kgenwick@gazdatadavon.com	M	ч. Ч	}	
	17	Lewis Gazda	jewistgazda@gmail.com mbdeptula@gazdatadayon.com		च		
	18	Maria					
	19	Holland & Hart LLP Name	Email		Select		
		Alexis Stajkowski	agstaikovski@hollandhart.com	×	4		
	20	Lars Evensen	Ikevensen@hollandhart.com		Ţ,		
	21	Lorie Januskevicius	tatanuskevicius@hollandhart.com	2	r,		
	22	Holland & Hart, LLP			Select	<u> </u>	
	. 23	Name Wendi Mulr	Email <u>wanuir@hollandhart.com</u>		Şelett ₩		
	24					— Ì	ł
		Holland and Hart, LLP Name	Email		Select	· .	
	25	Lance C. Earl	jeari@hoilandhart.com		v)	1	
2.55							
	DISTRICT JUGGE	ľ	· 1			ļ	1
	DEPT. X LAS VEGAS, NV IVISS					FORE000407	

ROR024191

25623

	·				1	
	1 3	numerson Law Firm, P.C.			· .	
	2	Name Brian Brançato	Email BB@limmersoniawfkm.com	Select		
		James J. Jimmerson, Esq.	iii@iimmersonlawfirm.com			
	3	Kimberly Stewart	ks@jimmersonlawfirm.com	⊠ p		
	4	Shahana Poiselli	so@immersoniawfirm.com	ସ୍ୱା 🖾		
	5 P	eccole & Peccole LTD.	<u> </u>			
	6	Name Robert Peccole	Erna il <u>Bob@Peccole.lycoxmail.com</u>	Select		
	7					
	8	klar Williams PLLC Name	Email	Select	ļ	
	- H	Emily Kapolnal	ekepoinal@sklar-law.com			-
	9	Stephen R. Hackett, Esq.	shackett@sktar-law.com			
	10	Steve Hackett	<u>shackett@skiar-law.com</u>	74		
	11					
	12				•	
	13	1 0 0 00				
	14	Jaule Walsh				
		Paula Walsh Relief Judicial Executive As	sistant			
	15	•••••				
	16					
	17					
	18					
	19					
	20					
	- H					1
	21					
	22					
	23					
	24					
	25		•			
	ļ					
					•	
	ļ					
DOUGLAS	E, SMITH					
DISTRUCT	those		2		FORE00040	

25624



1/27/2017				Public Access	MANUSCRIPTION			1441 D. 1
City of La LasVeg Serving You Onlin	sNevad	a.gov	ne -					
A Home Weetings & Agendas	8. 14	dl Mreti	ag Records &	Development Records	& Election Records		olaci us	
Search by Document Text Search for specific works or phrases within the text of a document.	Results			¥]				
text of a doctament. Search in		Case	d Use - Case Fil	es.		1		
Planning Land Use • Case Files     Building Master Record	View	Number Hansen	Project Description	Project Name	Applicant	Owner	APN Parcel Number	Address
2 Plans Library Search Words		Vumber		MINOR		1		I
Any Word O All Words O Exact Phrase     Search by Document Type     Search for decuments by a specific recent (pre-     Match: @ all cition's on yrotheria     Search in     Crainage Studies     OS Number     Title     Search]	à (	98	9500 W CHARLESTON BLVD	ALONG RTHE PERIMETER PROPERTY LINE WHERE 6 FT IS THE MAXIMUM HEIGHT ALLOWED	PECCOLE FAMILY TRUST			
	89 (	PM- 0010- 92	CHARLESTON BLVD AND HUALAPAI WAY	PARCEL MAP FOR RECORDATION	PECCOLE 1982 TRUST	1100.0000.000		
	20 6	PM- 0011- 93	CHARLESTON BLVD & FORT APACHE RD	PARCEL MAP FOR RECORDATION	PECCOLE 1982 TRUST			
	1	PM- 0012- 93	ALTA DR & DURANGO DR	PARCEL MAP FOR RECORDATION	PECCOLE 1982 TRUST			
	\$	PM- 0024- 95	CHARLESTON & RAMPART	PARCEL MAP APPLICATION.	PECCOLE 1971, 1982 & 1991 TRUST			
	81	PM- 0046- 91	Durango Dr & Charleston Blvd	Parcel Map	Peccole 1982 Trust			
	30 1	PM- 0059- 89	DURANGO & CHARLSTON	CREATING THREE PARCELS	WILLIAM PECCOLE			
	10 1	PM- 0064- 90	Charlestion & Sahara	both streets	Peccole 1982 Trust			
		PM-06- 02	NE RAMPART- AND ALTA	PARCEL MAP FOR CHEVRON SERVICE STATION	PECCOLE 1982 TRUST			
		-	SW CORNER OF		RECCOLE NEVADA			
		PM-23- 00	CHARLESTON & FORT APACHE	PARCEL MAP	PECCOLE NEVADA CORPORATION			
		PM-24 02	CHARLESTON & FORT APACHE	PARCEL MAP FOR FORT APACHE COMMONS1	PECCOLE NEVADA CORP.			
		PM-26 01	- SAHARA & CIMARRON	PARCEL MAP FOR 24 HOJR FITNESS COMMERCIAL USE	PECCOLENEVADA CORP -			
				the second second second second	e%20-%20Case%20Files=(	DREC	0297	8

i.

/27/2017		SIRE	Public Access		
	PM-26- 99	SE CORNER CHARLESTON BLVD & HUALAPAI-WY	PARCEL MAP	PECCOLE NEVADA	
	* 98 98	S of Alta Dr & W of Rampart Blvd South of Alta Dr	100 01 010	William Peter & Wand Ruth Peccole	
	3 PM-36- 97	& East of Hualapai Way	004 400 04 040	Peccole Family Limite Partnership William Peccole 1982	
	88 PM-37-	Charleston & Durango Charleston Blvd		Peccole Family Trust	araan kalman ()
	97	& Fort Apache Rd - Alta, Rampart &	the second state of the second state	Partnership Peccole Family	10 M
	95 > PM-45	Charleston - Alta Drive &	138-31-601-003	Partnership Peccole Trust	
		Nuslapai Way	PARCEL MAP TO CREATE FOUR PARCELS IN THE AREA BOUNDED BY CHARLESTON BLVD, ODETTE LANE, FORT APACHE RD AND SAHARA AVE	PECCOLE 1982 TRUST, ET AL	
	PM-8- 98	Rampart & Charleston		Peccole Town Center	
	50- 5 0016- 90	Timbertop Dr and Fort Apache Rd	6	Wm. Peccole Trust	
	≫ V- 0010- 82	W Merialdo btwr Angelo	To allow (parcel 1) a permanent Las Vegas Valley Water District pumping station nwith an 8' high chain link fence (parcel 2) a temporary pump station with an 8' high chain link fence.	W Peccole et al/B & McGah	
	₩ 0039- 89	NWC of Charleston Blvd and Durango Dr	To allow a proposed 8' high block wall where 6 is the maximum height permitted in the rear and side vact areas, and 4'	William Peccole, Trustee	
	a an		Allow public restaurant, pro- shop, cocktail lounge, gold		
	V- 2 <sup>8</sup> 0143- 85	NW of Durango Dr and Sahara Ave	course, and related miscellanous commercial uses in ocotilo Country Club Develoment	William Peccole	
	kana data ang ing ing m		PETITION OF VACATION TO VACATE A 100FT WIDE DRAINAGE ROW		FORE002979

ROR024195

25627

#### JUNE 21, 2017

#### COMBINED VERBATIM TRANSCRIPT - AGENDA ITEMS 82, 130-134

- 1 NOTE: This combined verbatim transcript includes Items 82 and 130 through 134, which
- 2 were heard in the following order: Items 131-134; Item 130; Item 82.
- 3

ITEM 82 - NOT TO BE HEARD BEFORE 3:00 P.M. - Bill No. 2017-27 - For possible
action - Adopts that certain development agreement entitled "Development Agreement For
The Two Fifty," entered into between the City and 180 Land Co, LLC, et al., pertaining to
property generally located at the southwest corner of Alta Drive and Rampart Boulevard.
Sponsored by: Councilman Bob Beers

9 ITEM 130 - NOT TO BE HEARD BEFORE 3:00 P.M. - DIR-70539 - DIRECTOR'S BUSINESS - PUBLIC HEARING - APPLICANT/OWNER: 180 LAND CO, LLC, ET AL -10 For possible action on a request for a Development Agreement between 180 Land Co, LLC, 11 12 et al. and the City of Las Vegas on 250.92 acres at the southwest corner of Alta Drive and 13 Rampart Boulevard (APNs 138-31-201-005; 138-31-601-008; 138-31-702-003 and 004; 138-14 31-801-002 and 003; 138-32-202-001; and 138-32-301-005 and 007), Ward 2 (Beers) [PRJ-15 70542]. Staff recommends APPROVAL. 16 ITEM 131 - NOT TO BE HEARD BEFORE 3:00 P.M. - GPA-68385 - ABEYANCE ITEM -**GENERAL PLAN AMENDMENT - PUBLIC HEARING - APPLICANT/OWNER: 180** 17 LAND COMPANY, LLC - For possible action on a request for a General Plan Amendment 18 19 FROM: PR-OS (PARKS/RECREATION/OPEN SPACE) TO: L (LOW DENSITY 20 **RESIDENTIAL**) on 166.99 acres at the southeast corner of Alta Drive and Hualapai Way (APN 138-31-702-002), Ward 2 (Beers) [PRJ-67184]. Staff has NO RECOMMENDATION. 21 22 The Planning Commission failed to obtain a supermajority vote which is tantamount to DENIAL. 23

Page 1 of 128

ROR024196

25628

#### JUNE 21, 2017

#### **COMBINED VERBATIM TRANSCRIPT – AGENDA ITEMS 82, 130-134**

24 ITEM 132 - NOT TO BE HEARD BEFORE 3:00 P.M. - WVR-68480 - ABEYANCE ITEM 25 - WAIVER RELATED TO GPA-68385 - PUBLIC HEARING - APPLICANT/OWNER: 180 26 LAND COMPANY, LLC - For possible action on a request for a Waiver TO ALLOW 32-FOOT PRIVATE STREETS WITH A SIDEWALK ON ONE SIDE WHERE 47-FOOT 27 PRIVATE STREETS WITH SIDEWALKS ON BOTH SIDES ARE REQUIRED WITHIN 28 A PROPOSED GATED RESIDENTIAL DEVELOPMENT on 34.07 acres at the southeast 29 30 corner of Alta Drive and Hualapai Way (Lot 1 in File 121, Page 100 of Parcel Maps on file 31 at the Clark County Recorder's Office; formerly a portion of APN 138-31-702-002), R-PD7 32 (Residential Planned Development - 7 Units per Acre) Zone, Ward 2 (Beers) [PRJ-67184]. 33 The Planning Commission (4-2 vote) and Staff recommend APPROVAL. 34 ITEM 133 - NOT TO BE HEARD BEFORE 3:00 P.M. - SDR-68481 - ABEYANCE ITEM -35 SITE DEVELOPMENT PLAN REVIEW RELATED TO GPA-68385 AND WVR-68480 -36 PUBLIC HEARING - APPLICANT/OWNER: 180 LAND COMPANY, LLC - For possible 37 action on a request for a Site Development Plan Review FOR A PROPOSED 61-LOT SINGLE FAMILY RESIDENTIAL DEVELOPMENT on 34.07 acres at the southeast 38 39 corner of Alta Drive and Hualapai Way (Lot 1 in File 121, Page 100 of Parcel Maps on file 40 at the Clark County Recorder's Office; formerly a portion of APN 138-31-702-002), R-PD7 41 (Residential Planned Development - 7 Units per Acre) Zone, Ward 2 (Beers) [PRJ-67184]. 42 The Planning Commission (4-2 vote) and Staff recommend APPROVAL. ITEM 134 - NOT TO BE HEARD BEFORE 3:00 P.M. - TMP-68482 - ABEYANCE ITEM -43 TENTATIVE MAP RELATED TO GPA-68385, WVR-68480 AND SDR-68481 - PARCEL 1 44 45 @ THE 180 - PUBLIC HEARING - APPLICANT/OWNER: 180 LAND COMPANY, LLC 46 - For possible action on a request for a Tentative Map FOR A 61-LOT SINGLE FAMILY 47 **RESIDENTIAL SUBDIVISION on 34.07 acres at the southeast corner of Alta Drive and** 48 Hualapai Way (Lot 1 in File 121, Page 100 of Parcel Maps on file at the Clark County Recorder's Office; formerly a portion of APN 138-31-702-002), R-PD7 (Residential 49 50 Planned Development - 7 Units per Acre) Zone, Ward 2 (Beers) [PRJ-67184]. The Planning 51 Commission (4-2 vote) and Staff recommend APPROVAL.

Page 2 of 128

ROR024197

### 25629

#### JUNE 21, 2017

#### COMBINED VERBATIM TRANSCRIPT - AGENDA ITEMS 82, 130-134

#### 52 Appearance List – Items 131-134:

- 53 CAROLYN GOODMAN, Mayor
- 54 BRAD JERBIC, City Attorney
- 55 BOB COFFIN, Councilman
- 56 TODD BICE, Legal Counsel for the Queensridge Homeowners
- 57 STEPHANIE ALLEN, Legal Counsel for the Applicant
- 58 FRANK SCHRECK, Queensridge resident
- 59 CHRIS KAEMPFER, Legal Counsel for the Applicant
- 60 TOM PERRIGO, Planning Director
- 61 GEORGE C. SCOTT WALLACE
- 62 LILIAN MANDEL, Fairway Pointe resident
- 63 DAN OMERZA, Queensridge resident
- 64 TRESSA STEVENS HADDOCK, Queensridge resident
- 65 NGAI PINDELL, William S. Boyd School of Law
- 66 DOUG RANKIN, 1055 Whitney Ranch Drive
- 67 LOIS TARKANIAN, Councilwoman
- 68 GEORGE GARCIA, 1055 Whitney Ranch Drive
- 69 MICHAEL BUCKLEY, on behalf of Frank and Jill Fertitta Family Trust
- 70 STAVROS ANTHONY, Councilman
- 71 SHAUNA HUGHES, on behalf of the Queensridge homeowners
- 72 HERMAN AHLERS, Queensridge resident
- 73 BOB PECCOLE, on behalf of Appellants in the Nevada Supreme Court
- 74 DALE ROESSNER, Queensridge resident
- 75 ANNE SMITH, Queensridge resident
- 76 KARA KELLEY, Queensridge resident
- 77 PAUL LARSEN, Queensridge resident
- 78 LARRY SADOFF, Queensridge resident
- 79 LUCILLE MONGELLI, Queensridge resident

Page 3 of 128

ROR024198

#### JUNE 21, 2017

#### COMBINED VERBATIM TRANSCRIPT - AGENDA ITEMS 82, 130-134

#### 80 Appearance List continued – Items 131-134:

- 81 RICK KOSS, St. Michelle resident
- 82 HOWARD PEARLMAN
- 83 SALLY JOHNSON-BIGLER, Queensridge resident
- 84 DAVID MASON, Queensridge resident
- 85 TERRY MURPHY, on behalf of the Frank and Jill Fertitta Trust
- 86 ELAINE WENGER-ROESSNER
- 87 TALI LOWIE, Queensridge resident
- 88 JAMES JIMMERSON, Legal Counsel for the Applicant
- 89 YOHAN LOWIE, Applicant/Owner
- 90 RICKI BARLOW, Councilman
- 91 BOB BEERS, Councilman
- 92
- 93

#### 94 Appearance List – Item 130:

- 95 CAROLYN GOODMAN, Mayor
- 96 BRAD JERBIC, City Attorney
- 97 LOIS TARKANIAN, Councilman
- 98 CHRIS KAEMPFER, Legal Counsel for the Applicant
- 99 YOHAN LOWIE, Applicant/Owner
- 100 BOB COFFIN, Councilman
- 101 JAMES JIMMERSON, Legal Counsel for the Applicant
- 102 STEVEN D. ROSS, Councilman
- 103 STEPHANIE ALLEN, Legal Counsel for the Applicant

Page 4 of 128

ROR024199

25631

#### JUNE 21, 2017

#### COMBINED VERBATIM TRANSCRIPT - AGENDA ITEMS 82, 130-134

#### 104 Appearance List – Item 82:

- 105 CAROLYN GOODMAN, Mayor
- 106 BRAD JERBIC, City Attorney
- 107 CHRIS KAEMPFER, Legal Counsel for the Applicant
- 108 STEVEN D. ROSS, Councilman
- 109 STEPHANIE ALLEN, Legal Counsel for the Applicant
- 110
- 111
- 112
- 113 In the order noted above:
- 114 Items 131-134
- 115 (7:29:35 10:27:00) [2 hours, 58 minutes, 35 seconds]
- 116 Item 130
- 117 (10:27:00 10:48:47) [21 minutes, 47 seconds]
- 118 Item 82
- 119 (10:48:47 10:51:57) [3 minutes, 10 seconds]
- 120
- 121 Typed by: Speechpad.com
- 122 Proofed by: Arlene Coleman

Page 5 of 128

ROR024200

25632

#### JUNE 21, 2017

### COMBINED VERBATIM TRANSCRIPT – AGENDA ITEMS 82, 130-134

123	ITEMS 131-134
124	MAYOR GOODMAN
125	Alright, we're on to Agenda Item 130.
126	
127	BRAD JERBIC
128	Your Honor, if I could interrupt for a moment.
129	
130	MAYOR GOODMAN
131	Okay. Hold on one second until I've got everybody here. Okay. We have to have - excuse me.
132	
133	COUNCILMAN COFFIN
134	Well, I can hear it.
135	
136	MAYOR GOODMAN
137	You can hear it as you walk in back?
138	
139	COUNCILMAN COFFIN
140	Yes, I can hear it.
141	
142	MAYOR GOODMAN
143	Okay. Wait. They're still talking. Okay, Mr. Jerbic.
144	
145	BRAD JERBIC
146	Thank you. As I indicated earlier, I have a recommendation on 130 and Item 82, which are kind
147	of companion items. But I've been in contact with the developer's attorney, and I believe it would
148	be in the interest of the Council to hear four other items before you hear the Development
149	Agreement for Badlands. There happen to be four other items that are not related to the
150	Development Agreement, they are standalone items: Items 131, 132, 133 and 134, that all relate
	Page 6 of 128

ROR024201

# 25633

#### JUNE 21, 2017

#### COMBINED VERBATIM TRANSCRIPT – AGENDA ITEMS 82, 130-134

- 151 to a request for 61 individual home sites on the property known as Badlands. I would ask that
- 152 you at this time call 131 through 134 and hold that hearing before we discuss Item 130.
- 153

#### 154 MAYOR GOODMAN

- 155 And when do we get to 82?
- 156

### 157 BRAD JERBIC

- 158 After you vote on 131 through 134 -
- 159

#### 160 MAYOR GOODMAN

- 161 Okay.
- 162

#### 163 BRAD JERBIC

- 164 We'll hear –
- 165

#### 166 MAYOR GOODMAN

- 167 Okay. So 131 through okay, 131 through 134.
- 168

### 169 BRAD JERBIC

- 170 That's correct.
- 171

#### 172 MAYOR GOODMAN

- 173 Then back to 130, then to 82.
- 174

#### 175 BRAD JERBIC

176 That's correct. Okay. So I will read -

Page 7 of 128

ROR024202

25634

#### JUNE 21, 2017

#### COMBINED VERBATIM TRANSCRIPT – AGENDA ITEMS 82, 130-134

177	TODD BICE
178	We'd like to be heard on this abeyance issue.
179	
180	BRAD JERBIC
181	We haven't gotten to that yet, Mr. Bice.
182	
183	MAYOR GOODMAN
184	What abeyance issue?
185	
186	TODD BICE
187	I think the problem with that is, is that -
188	
189	MAYOR GOODMAN
190	You want to go to the microphone? Please.
191	
192	TODD BICE
193	My apologies.
194	
195	MAYOR GOODMAN
196	And then who are you, please, for the record.
197	
198	TODD BICE
199	Todd Bice. My address is 400 South 7th Street. We don't believe that it's accurate to say that

- 200 these items are unrelated to Item 82 and Item 130, which pertain to the Development Agreement.
- 201 This is all part and parcel of the same development.
- 202 I do agree with the City Attorney that the Development Agreement, quite frankly, has to be held.
- 203 We dispute that it is even properly on this agenda. But nonetheless, with respect to that item,

Page 8 of 128

ROR024203

#### JUNE 21, 2017

#### COMBINED VERBATIM TRANSCRIPT - AGENDA ITEMS 82, 130-134

204 these other items are – the City is allowing the developer to submit competing items. These are

205 competing with that, and you don't allow any other developer to do that.

- 206 So, with all due respect, not only does that Development Agreement need to be held, which
- 207 applies to this same property, so do these items. Otherwise, you're allowing competing items to
- 208 be put on the agenda, or you then turn around and you're allowing this sort of piecemeal
- 209 development, where well, we'll consider this application, we'll consider that application, we
- 210 won't consider others. That is, again, inconsistent with everything you do for every other
- 211 developer. It's just simply not consistent with your conduct on everyone else.
- 212 So we ask that if you're, that all these items should be considered together and they should all be
- 213 held. Just because, as I agree with the City Attorney, the Development Agreement has to be held.
- 214 So that's our position. I thank you.

215

#### 216 STEPHANIE ALLEN

- 217 Your Honor, members of the Council, Stephanie Allen here on behalf of the applicant for all of
- 218 the items listed. The reason we prefer to hear the former items rather than the earlier items is to
- 219 avoid, basically, a multiple-hour discussion on the abeyance issue. We've had 19 abeyances up
- 220 'til today's date. We've been going at this for two years.
- 221 So we'd very much appreciate your consideration on the items that have been on the agenda.
- 222 They were held intentionally so that the holistic project could catch up to them and you'd have
- them both on your agenda, with the idea that one of them would be withdrawn. To the extent the
- 224 Development Agreement is going to be held tonight, we'd very much appreciate your
- 225 consideration on those items that have been held in abeyance.

226

#### 227 MAYOR GOODMAN

228 Okay. So returning back, as stated.

Page 9 of 128

ROR024204

25636

#### JUNE 21, 2017

#### COMBINED VERBATIM TRANSCRIPT – AGENDA ITEMS 82, 130-134

#### 229 BRAD JERBIC

Again, I believe the request for the applicant is to have 131 through 134 heard first. Mr. Bice, let

- 231 me ask you a question. I assume you intend to ask for an abeyance on 131 through 134. And my
- 232 question to you is: Do you want to make that case right now, or do you want to make it after the
- 233 developer does their presentation?
- 234

#### **TODD BICE**

- No. I think they need to be held in an abeyance just like the you can't, with all due respect, I
- 237 don't believe it's appropriate to separate the Development Agreement aspect out of these
- applications and say, well, let's consider that after the fact. That's an admission by the developer
- that he's trying to use one as a bargaining chip for the other to try and offer up inconsistent
- 240 positions. That's not the purpose of a planning meeting for the City Council. We have simply
- 241 made the point all along. They've brought this Development Agreement forward. The
- 242 Development Agreement governs the entire project. It has to be held in abeyance.
- 243 This attempt to thread spot zone isn't the right terminology, but it's the equivalent of
- 244 piecemealing a project by these individual applications, which are then, in fact, in competition
- and in conflict with the very application for the Development Agreement, that the developer has
- 246 proposed and sought an approval of from the Planning Commission. It's just simply not the way
- 247 in which the City has done business for anyone else, and it's inconsistent with the City Code.
- 248 So yes, we ask right now all of these items be held in abeyance until the Development
- 249 Agreement is considered, because that's ultimately what overrides all of this.
- 250 I thank you. Go ahead.
- 251

#### 252 FRANK SCHRECK

- Frank Schreck, 9824 Winter Palace. This item has been held three times. It's been held at the
- request of the City. It's been held at the request of the City and then the request of the developer.
- 255 It was held four months in a row April, March, April and May. Or no, I guess April, May and
- 256 June at the request of the City and a request of the developer. We were all here, but those were

Page 10 of 128

ROR024205

#### JUNE 21, 2017

#### COMBINED VERBATIM TRANSCRIPT – AGENDA ITEMS 82, 130-134

257 held in abeyance. We've asked to have this held in abeyance, because it conflicts, you know, with

258 the Development Agreement which covers the same land.

- 259 So now you're piecemealing it and doing this now. What are you going to approve when you
- 260 approve a development agreement later? They already have this already approved. It's
- 261 inconsistent. They shouldn't be on the same agenda, as Todd said, and the three continuances
- were asked by them and the City, not us.
- 263

#### 264 CHRIS KAEMPFER

- 265 First of all, Your Honor, may I respond to those comments and actually those of Mr. Bice? It is
- 266 not fair to say that considerations like this have never been granted to any other developer in the
- 267 history of the City of Las Vegas. I have been around for a lot of years, and I can tell you
- 268 considerations are granted when it's fair and when it's right. The application that is before you
- 269 now, the first is (sic) the applications 131 through 134. Those are the applications that in due
- course are said here.
- 271 Now, were they delayed at the request of the City a couple of times? Yes. And then the other one,
- the neighbors suggested to us that they should be delayed, and we said okay. So it was our
- 273 request working with the neighborhood to delay it. But we are entitled to be heard on an
- 274 application that staff is recommending approval on, that the Planning Commission recommended
- 275 approval on and that conforms to every standard of zoning practice in the City of Las Vegas.
- 276 We're saying if this item is heard and approved, then the holding of the other item and working
- 277 with that to get that thing resolved would then handle the whole thing. But right now, we would
- 278 like to proceed with an application that has been noticed properly for this hearing now.
- 279

#### 280 MAYOR GOODMAN

- 281 Well, what I'm going to do is I'm going to do as our attorney has suggested. I am going to read
- 282 Items 131 through 134, because you will understand as we get to the commentary at the end of
- that, then I will read 130, and then we'll go back to Agenda Item whatever that is, 82.

Page 11 of 128

ROR024206

#### JUNE 21, 2017

#### COMBINED VERBATIM TRANSCRIPT - AGENDA ITEMS 82, 130-134

- 284 So 131, GPA-68385, on a request for a General Plan Amendment from PR-OS
- 285 (Parks/Recreation/Open Space) to L (Low Density Residential) on 166.99 acres at the southeast
- 286 corner of Alta and Hualapai Way.
- Agenda Item 132, WVR-68480, on a request for a waiver to allow 32-foot private streets with a
- sidewalk on one side where 47-foot private streets with sidewalks on both sides are required
- 289 within a proposed gated residential development.
- 290 And related Item 133, SDR-68481, on a request for a Site Development Plan Review for a
- 291 proposed 61-lot single-family residential development.
- And related Item 134, TMP-68482, on a request for a tentative map for a 61-lot single-family
- 293 residential subdivision on 34.07 acres, southeast corner of Alta and Hualapai Way (Lot 1 in File
- 294 121 Page 100 of Parcel Maps on file at the Clark County Recorder's Office, formerly a portion of
- APN 138-31-702-002), R-PD7 (Residential Planed Development 7 Units per Acre) Zone.
- 296 The Applicant/Owner is 180 Land Company, LLC. Staff has no recommendation on Item 131,
- and the Planning Commission failed to obtain a supermajority vote on Item 131, which is
- tantamount to denial. The Planning Commission and Staff recommend approval on Items 132
- through 134. These are in Ward 2, with Councilman Beers, and are public hearings which I
- 300 declare open.
- 301 So, at this point, to continue on with that, we will go forward on these, or shall I read in 130 at
- 302 this point and include that?
- 303

#### **BRAD JERBIC**

- 305 No. I believe that you should hear these at this point. Let me say for the record too that I agree
- 306 with Mr. Bice that these two things are incompatible. The Development Agreement, as
- 307 contemplated, does not have 61 custom home sites. It's got 65 total for the whole 183 acres of the
- 308 golf course. This is simply 61 sites at 34 acres.
- 309 I think the answer is pretty clear. If this passes, then there will have to be a reconciliation in the
- 310 future if there is a development agreement. And I think that Mr. Kaempfer will be the first to
- 311 stipulate that if the Development Agreement contains 65 custom home sites, then they'll rescind

Page 12 of 128

ROR024207

#### JUNE 21, 2017

#### COMBINED VERBATIM TRANSCRIPT – AGENDA ITEMS 82, 130-134

312 this request if that agreement is eventually approved. But I think that's the way that this is

313 resolved is you can certainly vote up or down on this. Now, and, of course, if you vote no on this

- 314 right now, you don't have any issue at all. There's no inconsistence with anything.
- 315

#### 316 MAYOR GOODMAN

- 317 I have a question of you, because we have been meeting on this for a long, long time with a lot of
- 318 issues. And when we approved the development on the, let's see, the south what is it the
- 319 southeast corner for the development under the high rises, I personally, with the support of
- 320 Council, asked you if you would go in and try to negotiate so we were not in piecemeal
- 321 development and could come through with an agreement where everybody is, you know, I mean,
- 322 he's a great developer. I've never seen anything he's built that hasn't been absolutely fabulous.
- 323 But we were at a point that we made the decision to go ahead with that, that corner that is
- 324 actually it's the northeast corner, not the southeast. It's the northeast corner at Rampart and Alta
- 325 for that development.
- 326 And so my request to you, specifically with the support of the Council was: Can you get in there
- 327 so we can approve the whole thing and then move from there? So where are we before I even go 328 into this?
- 329

#### 330 BRAD JERBIC

- 331 Yeah. I don't want to say too much right now, because you haven't called 130 forward. But when
- 332 we get to 130, I'm going to make a record that's exactly what we have been doing since you gave
- that direction in January of this year. Mr. Perrigo and myself have been meeting with Mr. Lowie
- and his team on a regular basis. We've been meeting with neighborhood groups, neighborhood
- attorneys on a regular basis, individual neighborhoods that are uniquely affected.
- 336 We, I believe, are very, very, very close in my opinion. There may be some disagreement. But I
- 337 think we are very, very close to a, an agreement. But last night we had a couple of issues, that I
- 338 will talk about later when we get to 130, that did not resolve. At the same time, there is not a

Page 13 of 128

ROR024208